

# **GTA East**

2019-2024 REGIONAL INFRASTRUCTURE PLAN FEBRUARY 29, 2020



[This page is intentionally left blank]

#### Prepared and supported by:

Company	

Elexicon Energy Inc.

Oshawa PUC Networks Inc.

Hydro One Networks Inc. (Distribution)

Independent Electricity System Operator (IESO)

Hydro One Networks Inc. (Lead Transmitter)









[This page is intentionally left blank]

#### Disclaimer

This Regional Infrastructure Plan ("RIP") report is an electricity infrastructure plan to identify and address near and long-term based on information provided and/or collected by the Study Team.

The preferred solution(s) that have been identified in this report may be reevaluated based on the findings of further analysis. The load forecast and results reported in this RIP report are based on the information provided and assumptions made by the participants of the RIP Study Team.

Study Team participants, their respective affiliated organizations, and Hydro One Networks Inc. (collectively, "the Authors") make no representations or warranties (express, implied, statutory or otherwise) as to the RIP report or its contents, including, without limitation, the accuracy or completeness of the information therein and shall not, under any circumstances whatsoever, be liable to each other, or to any third party for whom the RIP report was prepared ("the Intended Third Parties"), or to any other third party reading or receiving the RIP report ("the Other Third Parties"), for any direct, indirect or consequential loss or damages or for any punitive, incidental or special damages or any loss of profit, loss of contract, loss of opportunity or loss of goodwill resulting from or in any way related to the reliance on, acceptance or use of the RIP report or its contents by any person or entity, including, but not limited to, the aforementioned persons and entities.

[This page is intentionally left blank]

#### **EXECUTIVE SUMMARY**

THIS REGIONAL INFRASTRUCTURE PLAN ("RIP") WAS PREPARED BY HYDRO ONE WITH PARTICIPATION AND INPUT FROM THE RIP STUDY TEAM IN ACCORDANCE WITH THE ONTARIO TRANSMISSION SYSTEM REQUIREMENTS. IT IDENTIFIES INVESTMENTS IN TRANSMISSION FACILITIES, DISTRIBUTION FACILITIES, OR BOTH, THAT SHOULD BE PLANNED. DEVELOPED AND **IMPLEMENTED** ТО **MEET** THE ELECTRICITY INFRASTRUCTURE NEEDS WITHIN THE GTA EAST REGION.

The participants of the Regional Infrastructure Planning ("RIP") Study Team included members from the following organizations:

- Elexicon Energy Inc.
- Oshawa PUC Networks Inc.
- Independent Electricity System Operator (IESO)
- Hydro One Networks Inc. (Distribution)
- Hydro One Networks Inc. (Lead Transmitter)

The last regional planning cycle for the GTA East Region was completed in January 2017 with the publication of the RIP report.

This RIP is the final phase of the 2<sup>nd</sup> regional planning cycle and follows the 2<sup>nd</sup> Cycle GTA East Region's Needs Assessment ("NA") in August 2019. Based on the findings of the NA, the Study Team recommended no further regional coordination is required at this time. Hence, RIP is based on the recommendations of NA report.

This RIP provides a consolidated summary of the outcome of the needs and recommended plans for the GTA East region as identified by the regional planning study team. The RIP also discusses needs identified in the previous regional planning cycle and the Needs Assessment report for this cycle; and the projects developed to address these needs. Implementation plans to address some of these needs are already completed or are underway. Since the previous regional planning cycle, following projects have been completed:

• Enfield TS: 75/100/125 MVA transformation capacity in Oshawa-Clarington sub-region (Completed in 2019)

The major infrastructure investments recommended by the Study Team over the near- and mid-term are provided in below Table 1, along with their planned in-service date and budgetary estimates for planning purpose.

Table 1: Recommended Plans in GTA East Region over the Next 10 Years

No.	Needs	Plans	Planned I/S Date	Budgetary Estimate (\$M)
1	Increase Transformation Capacity in Pickering-Ajax-Whitby Subregion	Build Seaton MTS	2021	43
2	Cherrywood TS – 230kV & 500kV Breaker Replacements (multi-phase projects)	Replace 230 kV and 500 kV Air Blast Circuit Breakers (ABCB) at Cherrywood TS	2027	184
3	Cherrywood TS – LV DESN Switchyard Refurbishment	Existing 44kV DESN switchyard replacement at Cherrywood TS	2025	12
4	Wilson TS – T1, T2 and Switchyard Refurbishment	Existing T1, T2 and 44 kV BY bus switchyard replacement	2022	36

#### The Study Team recommends:

• Continue with the investments listed in Table 1 while keeping the Study Team apprised of project status.

### Table of Contents

1.	Introd	luction	. 11
	1.1	Objective and Scope	.12
	1.2	Structure	.12
2.	Regio	onal Planning Process	. 13
	2.1	Overview	. 13
	2.2	Regional Planning Process	. 13
	2.3	RIP Methodology	. 16
3.	Regio	onal Characteristics	. 17
4.	Trans	mission Projects Completed Over Last Ten Years	. 20
5.	Forec	ast And Other Study Assumptions	.21
	5.1	Load Forecast	.21
	5.2	Study Assumptions	. 22
6.	Adeq	uacy Of Facilities	. 23
	6.1	230 kV Transmission Facilities	. 23
	6.2	500/230 kV Autotransformer Facilities	. 23
	6.3	Pickering-Ajax-Whitby Sub-region's Step-Down Transformer Station Facilities	. 24
	6.4	Oshawa-Clarington Sub-region's Step-Down Transformer Station Facilities	. 24
	6.5	End-Of-Life (EOL) Equipment Needs	. 25
	6.6	System Reliability and Load Restoration	.25
	6.7	Longer Term Outlook (2030-2040)	. 26
7.	Regio	onal Needs & Plans	. 27
	7.1	Seaton MTS - Increase Transformation Capacity in Pickering-Ajax-Whitby Sub-Region	. 27
	7.2	Cherrywood TS – 230kV & 500kV Breaker Replacements (multi-phase project) Mid-	
	Term	*	. 28
	7.3	Cherrywood TS – LV DESN Switchyard Refurbishment Mid-Term End of Life Breaker	
	Repla	cement	. 29
8.		•	
9.	Refer	ences	. 32
Ap	pendix	A: Transmission Lines in the GTA East Region	. 33
		e	
	1.2       Structure		
Ap	1.2       Structure		

## List of Figures

Figure 1-1: GTA East Region	11
Figure 2-1: Regional Planning Process Flowchart	15
Figure 2-2: RIP Methodology	16
Figure 3-1: Pickering-Ajax-Whitby Sub-region	
Figure 3-2: Oshawa-Clarington Sub-region	18
Figure 3-3: Single Line Diagram of GTA East Region	19
Figure 5-1 GTA East Region Net Load Forecast	21
Figure 7-1: Location of Seaton MTS	27
Figure 7-2: Cherrywood TS	28
Figure 7-3: Wilson TS	30
T CTD 11	
List of Tables	
Table 1: Recommended Plans in GTA East Region over the Next 10 Years	8
Table 6-2: Transformation Capacities in the Pickering-Ajax-Whitby Sub-region	24
Table 6-3: Transformation Capacities in the Oshawa-Clarington Sub-Region	24
Table 8-1: Recommended Plans in GTA East Region over the Next 10 Years	31

#### 1. INTRODUCTION

THIS REPORT PRESENTS THE REGIONAL INFRASTRUCTURE PLAN ("RIP") TO ADDRESS THE ELECTRICITY NEEDS OF THE GTA EAST REGION BETWEEN 2019 AND 2029.

The report was prepared by Hydro One Networks Inc. ("Hydro One") with input from Study Team members during the NA phase and documents the results of the Needs Assessments and recommended plan. RIP Study Team members included representative from Elexicon Energy Inc. ("Elexicon"), Oshawa PUC Networks Inc. ("OPUCN"), Hydro One Distribution, and the Independent Electricity System Operator ("IESO") in accordance with the Regional Planning process established by the Ontario Energy Board ("OEB") in 2013.

The GTA East Region comprises the municipalities of Pickering, Ajax, Whitby, Oshawa, Clarington, and Durham area. Electrical supply to the GTA East Region is provided through 500/230kV autotransformers at Cherrywood Transformer Station (TS) and Clarington TS and five 230 kV transmission lines connecting Cherrywood TS to Eastern Ontario. There are five Hydro One step-down transformer stations and three other direct transmission connected load customers. The distribution system is at two voltage levels, 44kV and 27.6kV. The boundaries of the GTA East Region are shown below in Figure 1-1.

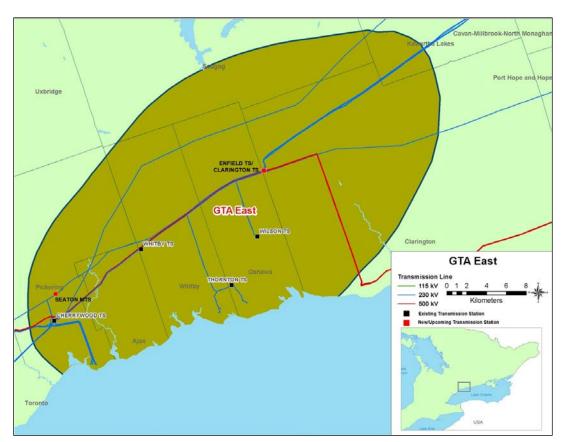


Figure 1-1: GTA East Region

#### 1.1 Objective and Scope

The RIP report examines the needs in the GTA East Region. Its objectives are to:

- Provide a comprehensive summary of needs and wires plans to address the needs;
- Identify any new needs that may have emerged since previous planning phases e.g., Needs Assessment ("NA") and/or Integrated Regional Resource Plan("IRRP");
- Assess and develop a wires plan to address these new needs; and
- Identify investments in transmission and distribution facilities or both that should be developed and implemented on a coordinated basis to meet the electricity infrastructure needs within the region.

The RIP reviewed factors such as the load forecast, major high voltage sustainment issues emerging over the near, mid and long-term, transmission and distribution system capability along with any updates with respect to local plans, conservation and demand management ("CDM"), renewable and non-renewable generation development, and other electricity system and local drivers that may impact the need and alternatives under consideration.

The scope of this RIP is as follows:

- Discussion of any other major transmission infrastructure investment plans over the near, mid and long-term (0-20 years)
- Identification of any new needs and a wires plan to address these needs based on new and/or updated information, if any.

#### 1.2 Structure

The rest of the report is organized as follows:

- Section 2 provides an overview of the regional planning process.
- Section 3 describes the regional characteristics.
- Section 4 describes the transmission work completed over the last ten years.
- Section 5 describes the load forecast and study assumptions used in this assessment.
- Section 6 describes the results of the adequacy assessment of the transmission facilities and identifies needs.
- Section 7 discusses the needs and provides the alternatives and preferred solutions.
- Section 8 provides the conclusion and next steps.

#### 2. REGIONAL PLANNING PROCESS

#### 2.1 Overview

Planning for the electricity system in Ontario is done at essentially three levels: bulk system planning, regional system planning, and distribution system planning. These levels differ in the facilities that are considered and the scope of impact on the electricity system. Planning at the bulk system level typically looks at issues that impact the system on a provincial level, while planning at the regional and distribution levels looks at issues on a more regional or localized level.

Regional planning looks at supply and reliability issues at a regional or local area level. Therefore, it largely considers the 115 kV and 230 kV portions of the power system that supply various parts of the province.

#### 2.2 Regional Planning Process

A structured regional planning process was established by the Ontario Energy Board ("OEB") in 2013 through amendments to the Transmission System Code ("TSC") and Distribution System Code ("DSC"). The process consists of four phases: the Needs Assessment <sup>1</sup> ("NA"), the Scoping Assessment ("SA"), the Integrated Regional Resource Plan ("IRRP"), and the Regional Infrastructure Plan ("RIP").

The regional planning process begins with the NA phase, which is led by the transmitter to determine if there are regional needs. The NA phase identifies the needs and the Study Team determines whether further regional coordination is necessary to address them. If no further regional coordination is required, further planning is undertaken by the transmitter and the impacted local distribution company ("LDC") or customer and develops a Local Plan ("LP") to address them.

In situations where identified needs require coordination at the regional or sub-regional levels, the IESO initiates the SA phase. During this phase, the IESO, in collaboration with the transmitter and impacted LDCs, reviews the information collected as part of the NA phase, along with additional information on potential non-wires alternatives, and makes a decision on the most appropriate regional planning approach. The approach is either a RIP, which is led by the transmitter, or an IRRP, which is led by the IESO. If more than one sub-region was identified in the NA phase, it is possible that a different approach could be taken for different sub-regions.

The IRRP phase will generally assess infrastructure (wires) versus resource (CDM and Distributed Generation) options at a higher or more macro level, but sufficient to permit a comparison of options. If the IRRP phase identifies that infrastructure options may be most appropriate to meet a need, the RIP phase will conduct detailed planning to identify and assess the specific wires alternatives and recommend a preferred wires solution. Similarly, resource options that the IRRP identifies as best suited to meet a need are then further planned in greater detail by the IESO. The IRRP phase also includes IESO led stakeholder engagement with municipalities and establishes a Local Advisory Committee in the region or sub-region.

\_

<sup>&</sup>lt;sup>1</sup> Also referred to as Needs Screening

The RIP phase is the fourth and final phase of the regional planning process and involves: discussion and reconfirmation of previously identified needs and plans; identification of any new needs that may have emerged since the start of the planning cycle; and development of a wires plan to address the needs where a wires solution would be the best overall approach. This phase is led and coordinated by the transmitter and the deliverable is a comprehensive report of a wires plan for the region. Once completed, this report is also referenced in transmitter's rate filing submissions and as part of LDC rate applications with a planning status letter provided by the transmitter.

To efficiently manage the regional planning process, Hydro One has been undertaking wires planning activities in collaboration with the IESO and/or LDCs for the region as part of and/or in parallel with:

- Planning activities that were already underway in the region prior to the new regional planning process taking effect.
- The NA, SA, and LP phases of regional planning.
- Participating in and conducting wires planning as part of the IRRP for the region or sub-region.
- Working and planning for connection capacity requirements with the LDCs and transmission connected customers.

Figure 2-1 illustrates the various phases of the regional planning process (NA, SA, IRRP, and RIP) and their respective phase trigger, lead, and outcome.

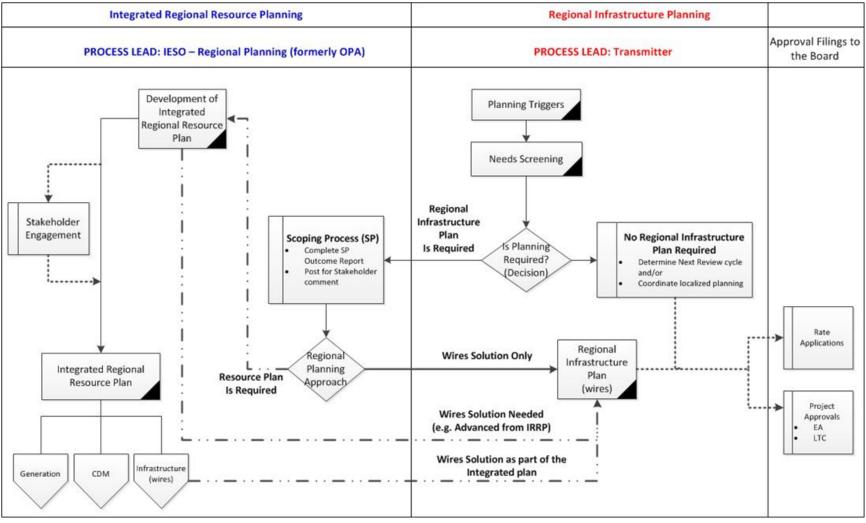


Figure 2-1: Regional Planning Process Flowchart

#### 2.3 RIP Methodology

The RIP phase consists of a four step process (see Figure 2-2) as follows:

- 1. Data Gathering: The first step of the process is the review of planning assessment data collected in the previous phase of the regional planning process. Hydro One collects this information and reviews it with the Study Team to reconfirm or update the information as required. The data collected includes:
  - Net peak demand forecast at the transformer station level. This includes the effect of any distributed generation or conservation and demand management programs.
  - Existing area network and capabilities including any bulk system power flow assumptions.
  - Other data and assumptions as applicable such as asset conditions; load transfer capabilities, and previously committed transmission and distribution system plans.
- 2. Technical Assessment: The second step is a technical assessment to review the adequacy of the regional system including any previously identified needs. Depending upon the changes to load forecast or other relevant information, regional technical assessment may or may not be required or be limited to specific issue only. Additional near and mid-term needs may be identified in this phase.
- 3. Alternative Development: The third step is the development of wires options to address the needs and to come up with a preferred alternative based on an assessment of technical considerations, feasibility, environmental impact and costs.
- 4. Implementation Plan: The fourth and last step is the development of the implementation plan for the preferred alternative.

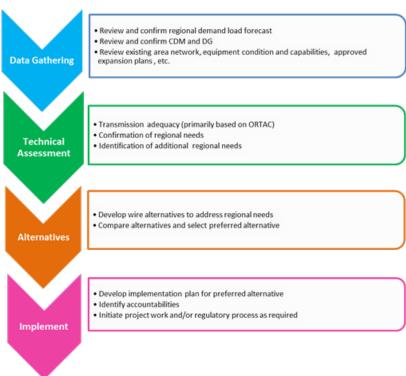


Figure 2-2: RIP Methodology

#### 3. REGIONAL CHARACTERISTICS

THE GTA EAST REGION IS COMPRISED OF THE PICKERING-AJAX-WHITBY SUB-REGION AND THE OSHAWA-CLARINGTON SUB-REGION. ELECTRICAL SUPPLY TO THE REGION IS PROVIDED FROM FIVE 230KV STEP-DOWN TRANSFORMER STATIONS.

Bulk electrical supply to the GTA East Region is currently provided through Cherrywood TS and Clarington TS, two major 500/230kV autotransformer station in the region, and five 230kV circuits emanating east from Cherrywood TS. Five local area step-down transformer stations and three other direct transmission connected load customers are connected to the 230 kV system in the region. Major generation in the area includes the Pickering Nuclear Generating Station ("NGS") which consists of six generating units with a combined output of approximately 3000 MW and is connected to the 230kV system at Cherrywood TS.

The August 2019 GTA East Region NA report, prepared by Hydro One, considered the entire GTA East Region. For simplicity, this report divides GTA East Region into two sub-regions, Pickering-Ajax-Whitby Sub-region and Oshawa-Clarington Sub-region, as described below.

#### 3.1 Pickering-Ajax-Whitby Sub-region

The Pickering-Ajax-Whitby Sub-region comprises primarily the City of Pickering, Town of Ajax, part of the Town of Whitby, and part of the Townships of Uxbridge and Scugog. It is supplied by Cherrywood TS, a 500/230kV autotransformer station, two 230kV transformer stations, namely Cherrywood TS DESN and Whitby TS (2 DESNs), that step down the voltage to 44kV and 27.6kV. The LDCs supplied in the Subregion are Hydro One Distribution, and Elexicon.

The Pickering-Ajax-Whitby Sub-region transmission facilities are shown in Figure 3-1.



Figure 3-1: Pickering-Ajax-Whitby Sub-region

#### 3.2 Oshawa-Clarington Sub-region

The Oshawa-Clarington sub-region comprises primarily the City of Oshawa, part of the Municipality of Clarington, part of Whitby, and part of the Township of Scugog. It is supplied by Cherrywood TS, a 500/230kV autotransformer station to the west, two 230kV transformer stations, namely Wilson TS (2 DESNs) and Thornton TS, that step down the voltage to 44kV at distribution level. The sub-region also includes three direct transmission connected load customers. Local generation in the area consists of the 60 MW Whitby Customer Generating Station ("CGS"), a gas-fired cogeneration facility that connects to 230kV circuit T26C. Thornton TS also supplies some load within the Pickering-Ajax-Whitby sub-region. The LDCs supplied in the sub-region are Elexicon, Hydro One Distribution, and OPUCN.

A new 500/230kV autotransformer station in the GTA East Region within the township of Clarington, Clarington TS, went into service in 2018. The new Clarington TS provided additional load meeting capability in the region and will eliminate the overloading of Cherrywood autotransformers that may result after the retirement of the Pickering NGS in the near future.

The new autotransformer station consists of two 750MVA, 500/230kV autotransformers and a 230kV switchyard. The autotransformers will be supplied from two 500kV circuits that pass next to the proposed site. The 230kV circuits supplying the east GTA will be terminated at Clarington TS. Clarington TS will become a major supply source for the GTA East Region load.

A new 230/44kV transformer station, Enfield TS, was in-serviced in March 2019. The transformer station provided relief to overloading at Wilson TS and supplies Hydro One Distribution and Oshawa PUC. The station is located inside the Clarington TS yard and is directly connected to the Clarington TS 230 kV bus.

The Oshawa-Clarington Sub-region transmission facilities are shown in Figure 3-2.



Figure 3-2: Oshawa-Clarington Sub-region

A single line diagram of the GTA East Region transmission system is shown in Figure 3-3.

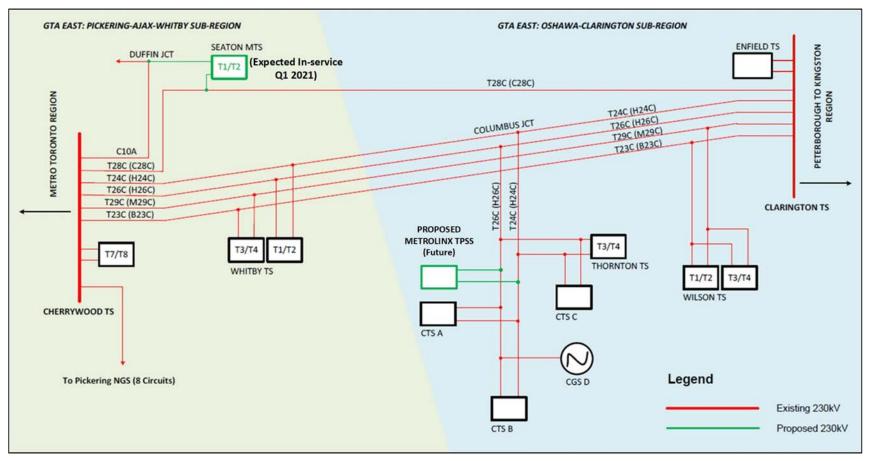


Figure 3-3: Single Line Diagram of GTA East Region

# 4. TRANSMISSION PROJECTS COMPLETED OVER LAST TEN YEARS

OVER THE LAST 10 YEARS A NUMBER OF TRANSMISSION PROJECTS HAVE BEEN PLANNED AND COMPLETED BY HYDRO ONE, IN CONSULTATION WITH THE LDCs AND/OR THE IESO, AIMED TO MAINTAIN OR IMPROVE THE RELIABILITY AND ADEQUACY OF SUPPLY IN THE GTA EAST REGION.

A summary and description of the major projects completed and/or currently underway over the last ten years is provided below.

- Whitby TS T1/T2 (2009) built a new step-down transformer station supplied from 230kV circuits T24C and T26C in municipality of Whitby to increase transformation capacity for Elexicon requirements.
- Wilson TS T1/T2 DESN1 (2015) installed LV neutral grounding reactors to reduce line-to ground short circuit fault levels to facilitate DG connections.
- Thornton TS T3/T4 (2016) replaced end-of-life transformers. Also installed LV neutral grounding reactors to reduce line-to-ground short circuit fault levels to facilitate DG connections.
- Clarington TS (2018) built a new 500/230kV autotransformer station to increase transmission supply capacity to the GTA East Region, eliminate the overloading of Cherrywood TS autotransformers that may result after the retirement of Pickering NGS, and improve supply reliability to the Region.
- Enfield TS (2019) built a new 230/44kV transformer station to provide relief for Wilson TS and for future load growth in Oshawa-Clarington sub-region.

#### 5. FORECAST AND OTHER STUDY ASSUMPTIONS

#### 5.1 Load Forecast

Figure 5-1 shows the GTA East Region's summer peak coincident and non-coincident load forecast. The non-coincident load forecast was used to determine the need for station capacity and the coincident load forecast was used to assess need for transmission line capacity in the region.

The load forecasts for the region were developed using the summer 2018 actual peak adjusted for extreme weather and applying the station net growth rates provided by the LDCs. The load in the GTA East Region is expected to increase at an annual rate of approximately 2.8% between 2019 and 2029. The gross and net non-coincident and coincident load forecast, adjusted for extreme weather, CDM, and DG, for each station in the region are provided in Appendix D and E.

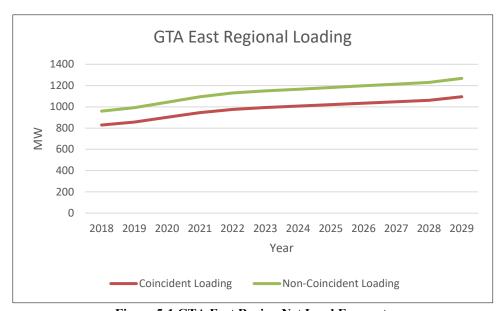


Figure 5-1 GTA East Region Net Load Forecast

#### 5.2 Study Assumptions

The following other assumptions are made in this report.

- The study period for the RIP assessments is 2019-2029.
- All facilities listed in Section 4 are in-service.
- Where applicable, industrial loads have been assumed based on historical information.
- Summer is the critical period with respect to line and transformer loadings. The assessment is therefore based on summer peak loads.
- Station capacity adequacy is assessed by comparing the non-coincident peak load with the station's
  normal planning supply capacity, assuming a 90% lagging power factor for stations having no lowvoltage capacitor banks and 95% lagging power factor for stations having low-voltage capacitor
  banks.
- Line capacity adequacy is assessed by using coincident peak loads.
- Normal planning supply capacity for transformer stations in this sub-region is determined by the Hydro One summer 10-Day Limited Time Rating (LTR).
- Adequacy assessment is conducted as per Ontario Resource Transmission Assessment Criteria (ORTAC).
- Metrolinx plans to connect a Traction Power Substation (TPSS) to Hydro One's 230 kV circuits T24C and T26C in East Whitby. The Metrolinx TPSS loads have not been included in the forecast as the timing is uncertain and the loads do not impact the need or timing of new facilities.

#### 6. ADEQUACY OF FACILITIES

THIS SECTION REVIEWS THE ADEQUACY OF THE EXISTING TRANSMISSION AND DELIVERY STATION FACILITIES SUPPLYING THE GTA EAST REGION OVER THE 2019-2029 PERIOD.

Within the current regional planning cycle one regional assessment have been conducted for the GTA East Region. The study is shown below:

#### 1) 2019 GTA East Needs Assessment (NA) Report

The NA report identified a number of needs to meet the forecast load demands and EOL asset issues. A review of the loading on the transmission lines and stations in the GTA East Region was also carried out as part of the RIP report using the latest regional load forecast as given in Appendix D. Sections 6.1 to 6.5 present the results of this review. Further description of assessments, alternatives and preferred plan along with status is provided in Section 7.

All the needs in the previous RIP have been addressed. Enfield TS is in-service and Seaton MTS is under contstruction.

#### 6.1 230 kV Transmission Facilities

The GTA East Region is comprised of five 230kV circuits, T23C/T29C, T24C/T26C, and T28C, supplying both the Pickering-Ajax-Whitby Sub-region and the Oshawa-Clarington Sub-region. Refer to Figure 3-3 for the single line diagram of the transmission facilities in the Region.

1. Cherrywood TS to Clarington TS 230 kV circuits - T23C, T29C, T24C, T26C, and T28C

The Cherrywood TS to Clarington TS circuits, carry bulk transmission flows as well as serve local area station loads within the Region. These circuits are adequate over the study period. Pickering NGS is connected to the Cherrywood TS through 8 dedicated 230 kV circuits. Pickering NGS is expected to be retire in 2025.

#### 6.2 500/230 kV Autotransformer Facilities

The 230 kV autotransformers facilities in the region consist of the following elements:

- a. Cherrywood TS 500/230 kV autotransformers: T14, T15, T16, T17
- b. Clarington TS 500/230 kV autotransformers: T2, T3

The autotransformers at Cherrywood TS and Clarington TS serve the 230 kV transmission network and local loads in GTA East. The Cherrywood TS autotransformer and Clarington TS autotransformer facilities are adequate over the study period.

#### 6.3 Pickering-Ajax-Whitby Sub-region's Step-Down Transformer Station Facilities

There are two step-down transformer stations connected in the Pickering-Ajax-Whitby sub-region, summarized in Table 6-2. The station coincident and non-coincident forecasts are given in Appendix D.

Table 6-2: Transformation Capacities in the Pickering-Ajax-Whitby Sub-region

Facilities	Stati	on MW	Load	Station Limited Time Rating (LTR)	Need Date
r acmues	2030	2035	2040	MW	Need Date
Cherrywood TS T7/T8 (44 kV)	160	160	160	160	2040+
Whitby TS T1/T2 (27.6 kV)	90	90	90	90	2040+
Whitby TS T1/T2 (44 kV)	70	74	83	90	2040+
Whitby TS T3/T4 (44 kV)	162	170	179	187	2040+
Seaton MTS (27.6kV)	75	79	83	153	2040+

Based on the submitted load forecasts, the stations in Pickering-Ajax-Whitby sub-region have adequate transformation capacity to supply the load in long term.

#### 6.4 Oshawa-Clarington Sub-region's Step-Down Transformer Station Facilities

There are three step-down transformer stations in the Oshawa-Clarington Sub-region, summarized in Table 6-3.

Table 6-3: Transformation Capacities in the Oshawa-Clarington Sub-Region

Facilities	Stati	on MW	Load	Station Limited Time Rating (LTR)	Need Date	
racinties	2030	2035	2040	MW	Neeu Date	
Wilson TS T1/T2 (44 kV)	161	161	161	161	2040+	
Wilson TS T3/T4 (44 kV)	134	134	134	134	2040+	
Thornton TS T3/T4 (44 kV)	143	149	154	159	2040+	
Enfield TS T1/T2 (44 kV)	144	171	202	157	2030-2035	

The previous Regional Planning cycle recommended a new station, named Enfield TS, in the area mainly to relieve the Wilson TS from overloading as well as to meet the new load growth in the area. As per recommendation, Hydro One has installed a new 230kV / 44kV Enfield TS with six (6) 44kV feeder breaker positions with provision for two (2) additional 44kV future feeder breaker positions. The new Enfield TS is located on the the Clarington TS site and will supply OPUC through four (4) feeders and Hydro One Dx

through two (2) feeders. The station went in-service in March 2019 and currently feeder load transfer work is in progress to transfer some existing load from Wilson TS to Enfield TS.

Based on the submitted load forecasts, additional transformation capacity will be required in the long term.

#### 6.5 End-Of-Life (EOL) Equipment Needs

Hydro One and LDCs have provided high voltage asset information under the following categories that have been identified at this time and are likely to be replaced over the next 10 years:

- Autotransformers
- Power transformers
- HV breakers
- Transmission line requiring refurbishment where an uprating is being considered for planning needs and require Leave to Construct (i.e., Section 92) application and approval
- HV underground cables where an uprating is being considered for planning needs and require EA and Leave to Construct (i.e., Section 92) application and approval

The end-of-life assessment for the above high voltage equipment typically included consideration of the following options:

- 1. Replacing equipment with similar equipment and built to current standards (i.e., "like-for-like" replacement);
- 2. Replacing equipment with similar equipment of higher / lower ratings i.e. right sizing opportunity and built to current standards;
- 3. Replacing equipment with lower ratings and built to current standards by transferring some load to other existing facilities;
- 4. Eliminating equipment by transferring all of the load to other existing facilities;

In addition, from Hydro One's perspective as a facility owner and operator of its transmission equipment, do nothing is generally not an option for major HV equipment due to safety and reliability risk of equipment failure. This also results in increased maintenance cost and longer duration of customer outages.

Accordingly, major high voltage equipment has been identified as approaching its end of life over the next 10 years and assessed for right sizing opportunity in section 7.

#### 6.6 System Reliability and Load Restoration

In case of contingencies on the transmission system, ORTAC provides the load restoration requirements relative to the amount of load affected. Planned system configuration must not exceed 600 MW of load curtailment/rejection. In all other cases, the following restoration times are provided for load to be restored for the outages caused by design contingencies.

- a. All loads must be restored within 8 hours.
- b. Load interrupted in excess of 150 MW must be restored within 4 hours.
- c. Load interrupted in excess of 250 MW must be restored within 30 minutes.

The previous regional planning (RP) comprehensively assessed circuit pairs T29C/T23C and T24C/T26C as they are on the same tower line and the possibility of loss of either pair of circuits during peak load may result in load shortfall/outage exceeding the limits of 150MW and 250MW to be restored within 4 hours and 30 minutes, respectively. However, based on the analysis, historical performance and reliability data for these circuits in the region, the Study Team recommended that no action is required at this time. There is no change on the assumptions used in this report resulting in any significant system reliability or load restoration concerns in the region.

#### **6.7** Longer Term Outlook (2030-2040)

While the RIP was focused on the 2019-2029 period, the Study Team has also looked at longer-term loading between 2030 and 2040.

No long term needs for the Pickering-Ajax-Whitby Sub-Region have been identified. Seaton MTS is expected to supply the Sub-Region's demand adequately over the next two decades.

The demand in Oshawa-Clarington Sub-Region is expected to grow over the long term period. The new Enfield TS will provide load relief to Wilson TS through distribution load transfer capability. As the demand grows in the northern Oshawa area in the long term, additional transformation capacity may have to be planned for in future. Further review and assessment will commence in next Regional Planning cycle to identify and develop alternatives to address new needs, if any.

Municipalities in region may develop their community energy plans with a primary focus to reduce their energy consumption by local initiatives over next 25 to 30 years. With respect to electricity, these communities may plan for an increased reliance on community energy sources such as distributed generation, generation behind the meters like rooftop solar systems and local energy battery storage systems to reduce cost and for improved reliability of electricity supply.

Some of the communities in Ontario are working towards self-sufficiency by improving efficiencies of existing local energy systems i.e. reducing energy consumption and losses by means of utilizing smarter buildings, houses, efficient heating, cooling, appliances, equipment, and processes for all community needs. Ultimately, the objective of these energy plans in the region is to be a net zero carbon community over the next 25 to 30 years.

Community energy plans may have potential to supplement and/or defer future transmission infrastructure development needs. The Study Team therefore recommends LDCs to review their respective regional community energy plans and provide updates to the working group of any potential projects that may affect future load forecasts in the next cycle of regional planning.

#### 7. REGIONAL NEEDS & PLANS

THIS SECTION DISCUSSES ELECTRICAL INFRASTRUCTURE NEEDS IDENTIFIED IN THE PREVIOUS REGIONAL PLANNING CYCLE, THE NEEDS ASSESSMENT REPORT FOR THIS CYCLE; AND SUMMARIZES THE PLANS DEVELOPED TO ADDRESS THESE NEEDS.

This section outlines and discusses infrastructure needs and plans to address these needs for the near-term (up to 5 years) and the mid-term (5 to 10 years) and the expected planned in-service facilities to address these needs.

There are no new needs identified in the GTA East Region. Current development and sustainment plans are further discussed below.

## 7.1 Seaton MTS - Increase Transformation Capacity in Pickering-Ajax-Whitby Sub-Region

#### 7.1.1 Description

The Pickering-Ajax-Whitby Sub-Region is supplied by Cherrywood TS at 44kV level and Whitby TS at 27.6kV and 44kV levels. Over the next 10 years, the load in this Sub-Region is forecasted to increase at approximately 2.9% annually.

With the proceeding of a new residential and mixed use commercial area in the Seaton are, significant increase in load demand is expected at 27.6kV level resulting in a shortage of transformation capacity at Whitby TS 27.6kV by 2021.

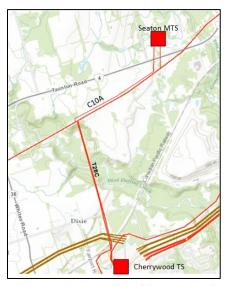


Figure 7-1: Location of Seaton MTS

The following alternatives were considered to address the Transformation Capacity in Pickering-Ajax-Whitby Sub-Region need:

- 1. Alternative 1 Maintain Status Quo: This alternative was considered and rejected as it does not address the expected thermal overloading at Whitby TS 27.6 kV due to the load growth in the Sub-Region.
- 2. Alternative 2 Build Seaton MTS: Elexicon to proceed with the installation of a new Seaton MTS. To feed the new Seaton MTS, Hydro One will be converting an existing single circuit 230 kV transmission line (T28C) to a double circuit line from Duffin Jct to Seaton MTS to serve the station. Hydro One is working with Elexicon and planning for Q1 2020 in-service. This alternative would address the expected thermal overloading at Whitby TS 27.6kV due to the load growth in the Sub-Region.

#### 7.2 Cherrywood TS – 230kV & 500kV Breaker Replacements (multi-phase project) Mid-Term End of Life Transformer Replacements

#### 7.2.1 Description

Cherrywood TS is a major Bulk Electricity System (BES), Northeast Power Coordination Council (NPCC) station, located at east end of Greater Toronto Area (GTA). The station includes 500 kV and 230 kV switchyards, four autotransformers that transfer electricity from Darlington and Pickering Nuclear Generating Station into GTA, and a 44kV DESN tapped off the 230kV bus which delivers power to Elexicon. The existing 500kV and 230kV Air Blast Circuit Breaker (ABCBs), with an average age of 48 years are obsolete and at end of life. These are Bulk System elements and not in the scope of regional planning. Discussion is provided for information only.

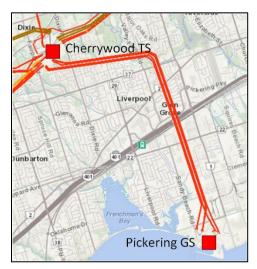


Figure 7-2: Cherrywood TS

The scope of this project is to replace the existing eight (8) 500kV and thirty (30) 230kV air-blast circuit breakers in a multi-phase project release. The targeted in-service for the final phase is in year 2027.

The following alternatives were considered to address Cherrywood TS HV Breakers end-of-life assets need:

- 3. Alternative 1 Maintain Status Quo: This alternative was considered and rejected as it does not address the risk of failure due to asset condition and would result in increased maintenance expenses and will not meet Hydro One's obligation to provide reliable supply to the customers.
- **4. Alternative 2 Like-for-like replacement with similar equipment:** Proceed with these end of life asset replacement as per existing refurbishment plan for the HV breakers at Cherrywood TS. This alternative would address the end-of-life assets need and would maintain reliable supply to the customers in the area.

## 7.3 Cherrywood TS – LV DESN Switchyard Refurbishment Mid-Term End of Life Breaker Replacement

#### 7.3.1 Description

The LV switchyard for the 44 kV DESN T7/T8 at Cherrywood TS is at end of life due to age and condition. The scope of this project is to replace all 44 kV switchyard assets with the current standard equipment. The targeted in-service is in year 2025.

The following alternatives were considered to address Cherrywood TS DESN LV breaker end-of-life assets need:

- 1. Alternative 1 Maintain Status Quo: This alternative was considered and rejected as it does not address the risk of failure due to asset condition and would result in increased maintenance expenses and will not meet Hydro One's obligation to provide reliable supply to the customers.
- 2. Alternative 2 Like-for-like replacement with similar equipment: Proceed with these end of life asset replacement as per the existing refurbishment plan for the LV breakers at Cherrywood TS DESN. This alternative would address the end-of-life assets need and would maintain reliable supply to the customers in the area.

#### 7.4 Wilson TS – T1, T2 and Switchyard Refurbishment

#### 7.4.1 Description

Wilson TS is located in Oshawa and it contains 4 X 75/100/125 MVA, 230/44 kV, transformers that supplies city of Oshawa through OPUCN feeders and surrounding areas of Oshawa through Hydro One Dx owned feeders. The T1 and T2 transformers at Wilson TS and majority of assets within 44 kV BY switchyard have reached end of life. The associated spill containment structure do not meet current standard.

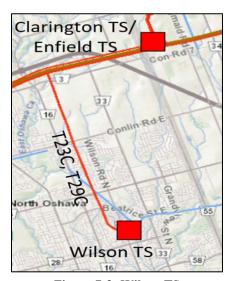


Figure 7-3: Wilson TS

The scope of this project is to replace T1/T2 step-down transformers, associated spill containment structure and majority of assets within 44 kV BY switchyard. The targeted in-service is in year 2022.

The Study Team has assessed downsizing and/or upsizing need for these transformers. The Working Group concluded that reducing the size of these transformers is not an option as the load in the area is increasing. Upsizing is also not an option because this is the highest rating of transformer. Accordingly, replacing these transformers with similar size is the only "right sizing" option.

The following alternatives were considered to address Wilson TS end-of-life assets need:

- 1. Alternative 1 Maintain Status Quo: This alternative was considered and rejected as it does not address the risk of failure due to asset condition and would result in increased maintenance expenses and will not meet Hydro One's obligation to provide reliable supply to the customers.
- 2. Alternative 2 Like-for-like replacement with similar equipment: Proceed with these end of life asset replacement as per the existing refurbishment plan for the transformers at Wilson TS. This alternative would address the end-of-life assets need and would maintain reliable supply to the customers in the area.

#### 8. CONCLUSION AND NEXT STEPS

THIS REGIONAL INFRASTRUCTURE PLAN (RIP) REPORT CONCLUDES THE REGIONAL PLANNING PROCESS FOR THE GTA EAST REGION.

The major infrastructure investments recommended by the Study Team in the near and mid-term planning horizon are provided in Table 8-1 below, along with their planned in-service date and budgetary estimates for planning purpose.

Table 8-1: Recommended Plans in GTA East Region over the Next 10 Years

No.	Needs	Plans	Planned I/S Date	Budgetary Estimate (\$M)
1	Increase Transformation Capacity in Pickering-Ajax-Whitby Subregion	Build Seaton MTS	2021	43
2	Cherrywood TS – 230kV & 500kV Breaker Replacements (multi-phase projects)	Replace 230 kV and 500 kV Air Blast Circuit Breakers (ABCB) at Cherrywood TS	2027	184
3	Cherrywood TS – LV DESN Switchyard Refurbishment	Existing 44kV DESN switchyard replacement at Cherrywood TS	2025	12
4	Wilson TS – T1, T2 and Switchyard Refurbishment	Existing T1, T2 and 44 kV BY bus switchyard replacement	2022	36

#### The Study Team recommends that:

- Hydro One and Elexicon continue with the infrastructure projects as listed above in Table 8-1 while keeping the Study Team apprised of project status.
- No additional transformation capacity is required in the Pickering-Ajax-Whitby sub-region in the long term.
- Additional transformation capacity may be required in the Oshawa-Clarington sub-region in the long term.

#### 9. REFERENCES

- [1]. Hydro One, "Needs Assessment Report, GTA East Region", 15 August 2019
- [2]. Regional Infrastructure Planning Report 2017 GTA East January 2017
- [3]. IRRP Report Pickering-Ajax-Whitby Sub-Region June 2016
- [4]. Needs Assessment Report GTA East August 2014
- [5]. Planning Process Working Group Report to the Ontario Energy Board May 2013
- [6]. Ontario Resource and Transmission Assessment Criteria (ORTAC) Issue 5.0 -August 2007

# APPENDIX A: TRANSMISSION LINES IN THE GTA EAST REGION

Location	Circuit Designation	Voltage Level
Cherrywood TS to Clarington TS	T23C/T24C/T26C/T29C	230kV
Cherrywood TS to Clarington TS	T28C	230kV

# APPENDIX B: STATIONS IN THE GTA EAST REGION

Station (DESN)	Voltage Level	Supply Circuits
Cherrywood TS T7/T8	230/44kV	Cherrywood TS, DK Bus
Whitby TS T1/T2 27.6 Whitby TS T1/T2 44	230/27.6kV 230/44kV	T24C/T26C
Whitby TS T3/T4	230/44kV	T23C/T29C
Wilson TS T1/T2	230/44kV	T23C/T29C
Wilson TS T3/T4	230/44kV	T23C/T29C
Thornton TS T3/T4	230/44kV	T24C/T26C
Enfield TS T1/T2	230/44kV	Clarington TS, PK Bus
Seaton MTS*	230/44kV	C10A/T28C

<sup>\*</sup>Future – Expected In-service 2021

# APPENDIX C: DISTRIBUTORS IN THE GTA EAST REGION

Distributor Name	Station Name	<b>Connection Type</b>
	Whitby TS	Tx
	Thornton TS	Dx
Elexicon Inc.	Cherrywood TS	Dx
	Wilson TS	Dx
	Seaton MTS	Tx
	Wilson TS	Tx
Oshawa PUC	Thornton TS	Tx
	Enfield TS	Tx
	Cherrywood TS	Tx
	Wilson TS	Tx
Hydro One Networks Inc.	Whitby TS	Tx
	Thornton TS	Tx
	Enfield TS	Tx

### Appendix D: Area Stations Non Coincident Net Load

	LTR (MW)				N	Near & N	/lid-Teri	m Forec	ast (MW	<b>')</b>				Long-Ter	m Foreca	st (MW)
Area & Station	LIK (MW)	2018	2019	2020	2021	2022	2023	2024	2025	2026	2027	2028	2029	2030	2035	2040
Pickering-Ajax-Whitby																
Cherrywood TS T7/T8	175	161	164	163	163	162	162	161	161	161	160	160	160	160	160	160
Whitby TS T3/T4	187	142	124	132	137	143	148	150	152	154	156	158	160	162	170	179
Whitby TS T1/T2 (27.6kV)	90	56	59	74	90	90	90	90	90	90	90	90	90	90	90	90
Whitby TS T1/T2 (44kV)	90	44	57	58	60	61	62	63	64	66	67	68	69	70	74	83
Seaton MTS T1/T2	153	0	0	0	4	20	28	36	43	50	57	65	74	75	79	83
CTS A		25	25	25	25	25	25	25	25	25	25	25	25	25	25	25
CTS B		95	95	95	95	95	95	95	95	95	95	95	95	95	95	95
CTS C		21	21	21	21	21	21	21	21	21	21	21	21	21	21	21
CGS D		1	1	1	1	1	1	1	1	1	1	1	1	1	1	1
Area Total		545	545	568	594	617	631	642	651	661	671	682	694	698	714	736
Oshawa-Clarington																
Enfield TS T1/T2	157	0.0	19.0	83.5	108.9	111.4	115.0	118.5	121.9	126.4	129.9	134.4	139.0	144	171	202
Thornton TS T3/T4	160	138.3	137.9	130.7	132.9	135.2	136.2	137.2	138.2	139.2	140.3	141.3	142.4	143	149	154
Wilson TS T1/T2	161	153.6	152.0	152.5	151.2	153.2	155.4	156.7	158.8	160.2	161.4	161.9	161.0	161.0	161.0	161.0
Wilson TS T3/T3	134	141.7	141.7	115.3	116.0	124.1	125.5	127.0	128.5	130.0	131.4	132.9	134.0	134.0	134.0	134.0
Area Total		434	451	482	509	524	532	539	547	556	563	570	576	582	614	652
Regional Total		979	996	1050	1103	1141	1163	1181	1199	1217	1234	1252	1271	1280	1329	1387

### Appendix E: Area Stations Coincident Net Load

	LTD (MW)				ľ	Near & N	/lid-Teri	m Forec	ast (MW	7)				Long-Ter	m Foreca	st (MW)
Area & Station	LTR (MW)	2018	2019	2020	2021	2022	2023	2024	2025	2026	2027	2028	2029	2030	2035	2040
Pickering-Ajax-Whitby																
Cherrywood TS T7/T8	175	160	164	163	163	162	162	161	161	161	160	160	159	159	159	159
Whitby TS T3/T4	187	135	134	141	146	152	156	158	160	162	163	165	167	169	177	187
Whitby TS T1/T2 (27.6kV)	90	41	43	54	66	65	65	65	65	65	65	64	65	90	90	90
Whitby TS T1/T2 (44kV)	90	56	57	58	60	61	62	63	64	66	67	68	70	70	74	83
Seaton MTS T1/T2	153	0	0	0	4	20	28	36	43	50	57	65	74	75	79	83
CTS A		8	8	8	8	8	8	8	8	8	8	8	8	8	8	8
CTS B		36	36	36	36	36	36	36	36	36	36	36	36	36	36	36
CTS C		20	20	20	20	20	20	20	20	20	20	20	20	20	20	20
CGS D		0	0	0	0	0	0	0	0	0	0	0	0	0	0	0
Area Total		456	462	480	502	525	538	548	557	566	575	586	598	626	643	665
Oshawa-Clarington																
Enfield TS T1/T2	157	0.0	19.0	83.5	108.9	111.4	115.0	118.5	121.9	126.4	129.9	134.4	139.0	144	171	202
Thornton TS T3/T4	160	136.6	134.8	126.7	128.8	130.6	131.1	131.7	132.3	133.0	133.5	134.2	135.6	143	149	154
Wilson TS T1/T2	161	137.5	116.6	117.0	115.8	117.7	119.6	120.7	122.6	123.9	125.0	125.4	125.8	161.0	161.0	161.0
Wilson TS T3/T3	134	122.3	122.3	105.0	106.0	114.0	115.5	117.0	118.5	120.0	121.4	122.9	124.4	126.0	134.0	134.0
Area Total		396	393	432	459	474	481	488	495	503	510	517	525	574	614	652
Regional Total		853	855	912	961	998	1019	1036	1052	1070	1085	1103	1123	1201	1257	1317

### APPENDIX F: LIST OF ACRONYMS

Acronym	Description
A	Ampere
BES	Bulk Electric System
BPS	Bulk Power System
CDM	Conservation and Demand Management
CIA	Customer Impact Assessment
CGS	Customer Generating Station
CSS	Customer Switching Station
CTS	Customer Transformer Station
DCF	Discounted Cash Flow
DESN	Dual Element Spot Network
DG	Distributed Generation
DSC	Distribution System Code
GATR	Guelph Area Transmission Reinforcement
GS	Generating Station
GTA	Greater Toronto Area
HV	High Voltage
IESO	Independent Electricity System Operator
IRRP	Integrated Regional Resource Plan
kV	Kilovolt
LDC	Local Distribution Company
LP	Local Plan
LTE	Long Term Emergency
LTR	Limited Time Rating
LV	Low Voltage
MTS	Municipal Transformer Station
MW	Megawatt
MVA	Mega Volt-Ampere
MVAR	Mega Volt-Ampere Reactive
NA	Needs Assessment
NERC	North American Electric Reliability Corporation
NGS	Nuclear Generating Station
NPCC	Northeast Power Coordinating Council Inc.
NUG	Non-Utility Generator
OEB	Ontario Energy Board
OPA	Ontario Power Authority
ORTAC	Ontario Resource and Transmission Assessment Criteria
PF	Power Factor
PPWG	Planning Process Working Group
RIP	Regional Infrastructure Plan
ROW	Right-of-Way
SA	Scoping Assessment
SIA	System Impact Assessment
SPS	Special Protection Scheme
SS	Switching Station
TS	Transformer Station
TSC	Transmission System Code
UFLS	Under Frequency Load Shedding
ULTC	Under Load Tap Changer
UVLS	Under Voltage Load Rejection Scheme