Appendix A1 Alternative Methods





Hydro One Networks Inc.

Etobicoke Greenway Richview to Manby Tower Type Analysis

AR 23228 R x M 115kV Transmission Line Upgrade

Revised 3-30-2023

Table of Contents

Purpose2
Background2
Design Parameters
Options Considered
1. 230kV 2-Circuit Modified Tower Design
2. Steel Poles/Narrow Based 230kV 2-circuit Towers
3. Underground (UG) Cables
4. Compact Tower Design
5. Two circuits on one side of the structure (vertical configuration)
6. Two circuits on one side of the structure (Horizontal configuration)
Additional Notes:
Results
Appendix A10

Purpose

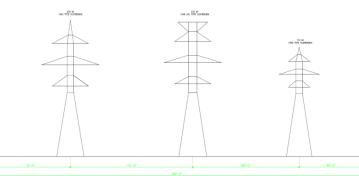
The purpose of this report is to identify the possible tower designs to upgrade an existing nonoperational 115 kilovolt (kV) transmission line to a double-circuit 230 kV line. The most feasible options and recommendations based on the given design criterion are presented.

Background

The scope of work of the Richview to Manby (Etobicoke Greenway) project is to rebuild and upgrade 6.5km of a non-operational double-circuit 115 kV transmission line (Appendix A) between Richview Transmission Station (TS) and Manby TS. Rebuilding the line to double-circuit 230 kV is critical to Hydro One from a power system reliability point of view in order to increase the transfer capability between Richview TS and Manby TS, to support the continuous load growth in the area as identified by the Independent Electricity System Operator (IESO).


The right of way (ROW) width of the idle 115kV line varies between 50' and 60' from the centerline of the existing towers to the edge of ROW. The distance from the centre of the line to the ROW edge is approximately 60' for the section north of Beaverbrook Avenue from structure (STR) 17 to 29, and 50' for the section south of Beaverbrook Avenue (STR 3 to STR 17). The sectional view of the corridor is shown below:

Section North of Beaverbrook Avenue



STR 17-29 (~3.3 route km)





STR 3-17 (~3.2 route km)

Hydro One will need to replace the existing infrastructure with new 230kV towers and remove some vegetation that has grown into and around existing towers and within the corridor to ensure no clearances will be violated for the public safety and the reliability and safety of the power system.

All options proposed by the IESO and that were technically feasible to implement the project were considered at a high level by Hydro One. Based on the technical requirements and reliably impacts, the feasible options were narrowed down to rebuilding the existing idle double-circuit 115kV lines to operate at 230kV. The various tower types that can meet the upgrade to a 230kV double-circuit line are analyzed and compared in greater details in this report.

Design Parameters

There are many aspects and variables that typically go into the design of transmission lines and the type of structures selected. The main design principles include the following:

- Maintainability
- Constructability
- Operability of the Transmission Line
- Optimization of the Transmission Line
- Electrical Clearances
 - To ground, edge of ROW, other external constructed plant, and,
 - Within the tower envelope
- Public Safety
 - Electrical induction effects
 - Step and touch potential rise around structures.

Other design parameters include selecting structure types based on the project needs, including the following:

- System Voltage and Security Class of the Transmission Line
 - Design weather loads, and
 - Operating performance.
- Size of conductor and shieldwire required to meet system requirements.
 - The new line must be able to carry the expected electrical load given by the System Operator
- Local requirements and constraints.
 - Existing structure locations, constraints where towers may be placed, vegetation management, environmentally sensitive areas, etc.

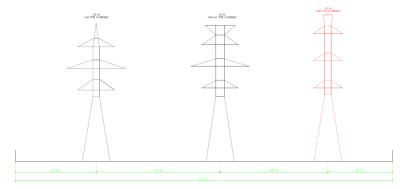
In relation to the design parameters on the maintainability / constructability and operability of the transmission lines, the review, input, and endorsement from other groups within Hydro One are required to confirm the suitability of the proposed design. This is particularly important for lines design where there are space constraints within the Hydro One right-of-way.

For design parameters related to public safety, any proposed public usage of the Hydro One right-of-way needs to be clearly identified and mitigated where possible.

Options Considered

1. 230kV 2-Circuit Modified Tower Design

This modified tower type can be installed at the existing tower locations and the line can fit into this proposed corridor width. New towers should remain at the existing locations to mitigate visual impact.



Risks, Benefits and Considerations:

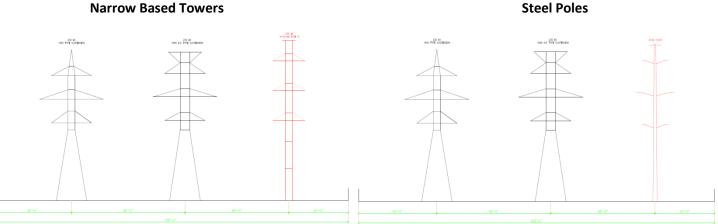
- The entire width of the existing ROW needs to be maintained. •
- Most balanced option from design, construction, and maintenance perspectives.

2. Steel Poles/Narrow Based 230kV 2-circuit Towers

The Steel Pole / Narrow-based design ROW requirement is similar to option #1; however, they will minimize the footprint of the structures at the ground level.

The required ROW width will remain the same as option #1. The cost of building narrow base towers is typically 20%-25% higher than conventional towers.

Steel poles can also be used as an alternative structure type to narrow based towers with similar ROW width requirement. The cost of building a steel pole line is typically 40%-50% higher than conventional tower lines. Generally, the design spans of steel poles are shorter than similar lattice type structures which may require more structures in different locations.



Narrow Based Towers

Risks, Benefits and Considerations:

- The existing ROW needs to be maintained entirely.
- Higher cost compared to standard lattice towers.
- In the case of steel poles, increased public risks to elevated step and touch potential if ROW is opened to public, due to the greater number of structures required.

3. Underground Cables

Underground (UG) cable installation is feasible within the existing corridor purely from an engineering point of view, however it has numerous drawbacks in this application. The cost of UG cable installation is significantly 6 to 10 times higher than overhead design options. UG cable installations also take longer time to construct compared to overhead lines due to the required regulatory requirements and environmental assessments. The timeline for a typical UG cable project can span well over 5 years.

There are several crossings along the corridor. The major crossings are listed below:

- Railway and Kipling Station crossing near Manby TS;
- Hwy 401 crossing near Richview TS;
- Six major roads: (from south to north) Dundas St. W., Bloor St. W., Burnhamthorpe Rd., Rathburn Rd., Martin Grove Rd., Eglinton Ave. W.; and,
- Mimico Creek.

Horizontal directional drilling (HDD) will be required for the above major crossings. There are several local roads that may or may not require HDD depending on the results from the public consultations during the project EA process. The rest will be open-cut trenches. The details of UG cables including sizing and routing etc., need to be investigated further if this option is to proceed.

Another important aspect to consider if Underground cables are considered for certain sections of the transmission line is that junctions would need to be constructed for the transition from overhead (OH) to UG, and vice versa. The junction would be similar to a mini transmission station, requiring a fenced area and crushed stone.

Risks, Benefits and Considerations:

- Very high cost compared to standard lattice tower lines.
- Longer project duration which may impact desired in-service date.
- UG cable option is not acceptable from system planning point of view, as the new UG circuits will be in parallel to 4 existing overhead circuits that will drain more power into the cable than the conductors. The cables would therefore require much more capacity than the system requirement to compensate for the impedance unbalance of Overhead-Underground in parallel circuits.


4. Compact Tower Design

Compact tower design with horizontal-vee insulators, as shown below, was also considered for suspension towers. The advantage of this tower type is that the ROW width requirement can be reduced for the suspension structures; however, more towers will be needed between angle towers.

Most of the structures are angle towers within the line section south of Mimico Creek (between STR 3 at Manby TS and STR 12). The compact tower type will not be suitable for this part of the corridor. However, the line section north of Mimico Creek (between STR 13 and STR 29 at Richview TS) is mainly suspension, thus these compact tower types can be used to reduce the required ROW. It is expected that approximately 16 additional structures between Mimico Creek and Richview TS will need to be installed as part of this design. This option will reduce the required ROW width from the centerline of suspension structures to 33'. The cost of this design is typically twice the cost of conventional tower lines.

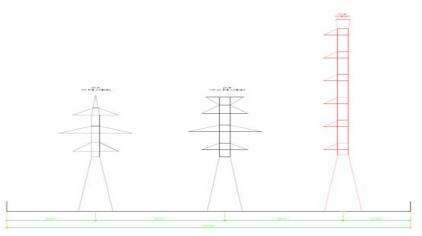
Risks, Benefits and Considerations:

- This option will reduce the ROW requirement to 33' for the section between Mimico Creek and Richview TS.
- This option will not reduce the required ROW for the entire line.
- Concerns for maintaining this tower type due to the reduced clearances. For instance, a double-circuit outage may be required to work on these towers.
- Approximately 16 additional structures are required for this design.
- Visual and environmental impact of approximately double the number of structures reduce ROW requirement.
- Increased public risks to elevated step and touch potential if ROW is opened to public, due to the greater number of structures required.



5. Two circuits on one side of the structure (vertical configuration)

This design will stack both circuits on one side of the structure vertically. The required ROW width from the centerline will be reduced by the length of the cross-arm (about 27'). The towers will be much higher than the existing two adjacent 230kV towers. The cost of this design is typically twice the cost of conventional tower lines.

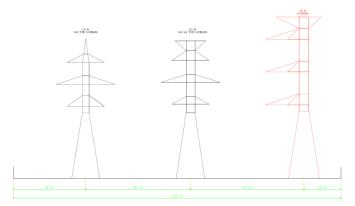


Risks, Benefits and Considerations:

- The required ROW with will be reduced by 27';
- Maintenance of the top circuit may require a double-circuit outage that is normally not allowed by IESO/OGCC;
- Component failures on the top circuit will result in double-circuit outages which could be beyond the system failure mode consideration of N-1;
- Higher towers may have additional visual impact;
- There might be some concerns from an aviation and safety perspective due to proximity of this location to Pearson airport; and,
- The option will have higher cost for materials and construction compared to conventional designs.

6. Two circuits on one side of the structure (Horizontal configuration)

This design will have both circuits side-by-side on one side of the tower as shown below. This option may slightly reduce the required ROW width requirement by approximately 7' from the existing centerline. However, the towers will need to be moved much closer to the ROW edge, which will have adverse safety impact in the area due to lightning and circuit faults (i.e., line structures will be closer to the residential properties). The cost of this design is typically 50%-70% higher than conventional tower lines.



Risks, Benefits and Considerations:

- The ROW requirement will be reduced by only 7'.
- Towers will be closer to the edge of ROW with possible additional visual impact.
- The option will have higher cost for materials and construction compared to conventional designs.
- Increase public risk to elevated step and touch potential if ROW is opened to public, due to the structures located much closer to the edge of ROW.

Additional Notes:

- High Temperature Low Sag conductors have been considered for this project and they do not help with the reduction of ROW width over conventional ACSR conductors.
- Due to current corridor configuration, the centerline of the new 230 kV line cannot be moved to the west (i.e., away from the edge of ROW/trees).
- Multiple system reconfiguration options such as relocating the line, uprating existing 230kV lines, etc. have been considered and rejected by Hydro One due to system impact and reliability perspectives. As a result, this report only includes design and engineering options of building a new 2-circuit 230 kV line.

Results

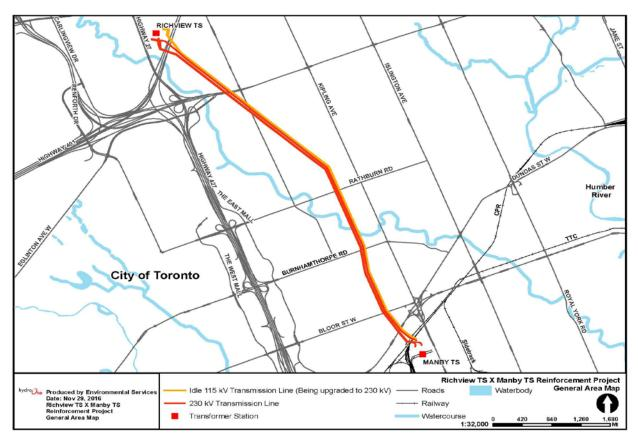
After comparing the technical and safety criteria, risks and benefits, materials cost, installation time, maintenance and ROW requirements, Hydro One deemed the most feasible options as Option 1: Modified Tower Design, Option 2: Steel Poles/Narrow Based Towers or Option 4: Compact Tower Design.

After considering all set criteria it was determined that the best suited option was a combination of Modified Tower Design (Option 1) and the Narrow-Based tower design (Option 2). Both options accommodate the required 230kV double-circuit and minimizes the ground level footprint where required. Augured footings for the Narrow Base X10S structure can be challenging, especially in an urban residential zone due to the size of the augured footings required. These Narrow Base structures can still be used where required to minimize the structure footprint, while also exploring the installation of Helical or Micropile foundations depending on the results of the geotechnical investigation. The 4-legged X10S structure also matches the overall look/aesthetic of the existing 230kV towers on the right-of-way. The 4-legged and Narrow Based X10S tower options require approximately 27 structures, the current non-operational line has the same amount of structures, which serves to minimize visual changes on the corridor and to mitigate visual changes from adjacent homes. The cost of Narrow Based towers are less than the steel poles and compact tower, and similar in price to the conventional 4-legged tower.

Upon completion of the tower analysis, it is proposed that the 4-legged and Narrow Based X10S towers with short middle arms are the most suitable tower option to upgrade the 115kv non-operational line between Richview and Manby TS to a double-circuit 230kV line.

Appendix A

Project Map: current transmission lines connecting Richview TS to Manby TS. The existing Richview x Manby corridor contains three double-circuit tower lines, idle 115kV K10SB/K9S, 230kV R13K/R15K, and 230kV R1K/R2K from east to west respectively.



Appendix B1 Notice of Commencement and Community Open House #1 Invitation



Etobicoke Greenway Project

Notice of Commencement and Invitation to Community Open House

June 2022

Hydro One is committed to energizing life by building safer and more resilient communities. To meet the growing demand for electricity in west and central Toronto, Hydro One is initiating a Class Environmental Assessment (Class EA) to rebuild a non-energized 115 kilovolt (kV) transmission line into an energized 230 kV line. This 6.5 km line is located on the east side of an existing hydro corridor that extends between the Richview and Manby Transformer Stations in Etobicoke, as shown on the reverse map.

This project was identified in the Toronto Integrated Regional Resource Plan (IRRP), led by the Independent Electricity System Operator, to help meet the rapidly growing electricity demands of homes, businesses, and public transit initiatives in the City of Toronto.

Planning Process

Minimizing the impact of our projects and operations on the environment and community is important to us. Planning will follow the "Class Environmental Assessment for Minor Transmission Facilities" (Class EA, 2022), in accordance with the *Ontario Environmental Assessment Act*. This planning process applies to transmission infrastructure projects that are carried out routinely and have predictable environmental effects that can be readily managed.

Following completion of the Class EA, approval from the Ontario Energy Board under Section 92 (Leave to Construct) of the *Ontario Energy Board Act* will be required. The in-service date for this project is anticipated for 2026.

Reimagining the Corridor

As a key part of the Class EA, we are committed to working closely with the community to create a shared vision for how the hydro corridor could be used once the project has been completed.

Your Input Matters

Feedback from residents, interest groups, elected officials, and Indigenous communities will be used to inform all aspects of the Class EA, the project, and how we create a vision for the corridor. We invite you to join our upcoming inperson and virtual Community Open Houses to learn more about the project, ask our team questions and provide feedback. Information on additional opportunities to get involved will be shared throughout the summer.

To learn more, please visit our website HydroOne.com/Etobicoke

All personal information included in your request – such as name, address, telephone number and property location – is collected, under the authority of section 30 of the Environmental Assessment Act and is collected and maintained for the purpose of creating a record that is available to the general public. As this information is collected for the purpose of a public record, the protection of personal information provided in the Freedom of Information and Protection of Privacy Act (FIPPA) does not apply (s.37). Personal information you submit will become part of the available public record unless you request that your personal information remain confidential.



Etobicoke Greenway Project

Community Open Houses

Registration for upcoming meetings is encouraged, please visit HydroOne.com/Etobicoke.

Community Open House #1

July 6, 2022 6:00 – 8:00 p.m. EST St. Andrew's Presbyterian Church Islington 3819 Bloor Street West

Community Open

House #2 July 14, 2022 6:00 – 8:00 p.m. EST Martin Grove Baptist Church 35 Hedges Boulevard

Virtual Community Open House July 21, 2022 7:00 – 8:00 p.m. EST

To participate dial 1-800-581-4127 and visit EtobicokeGreenway.ca to view the live stream

We're here to help

If you would like any further information or have any questions, please contact Community Relations at:

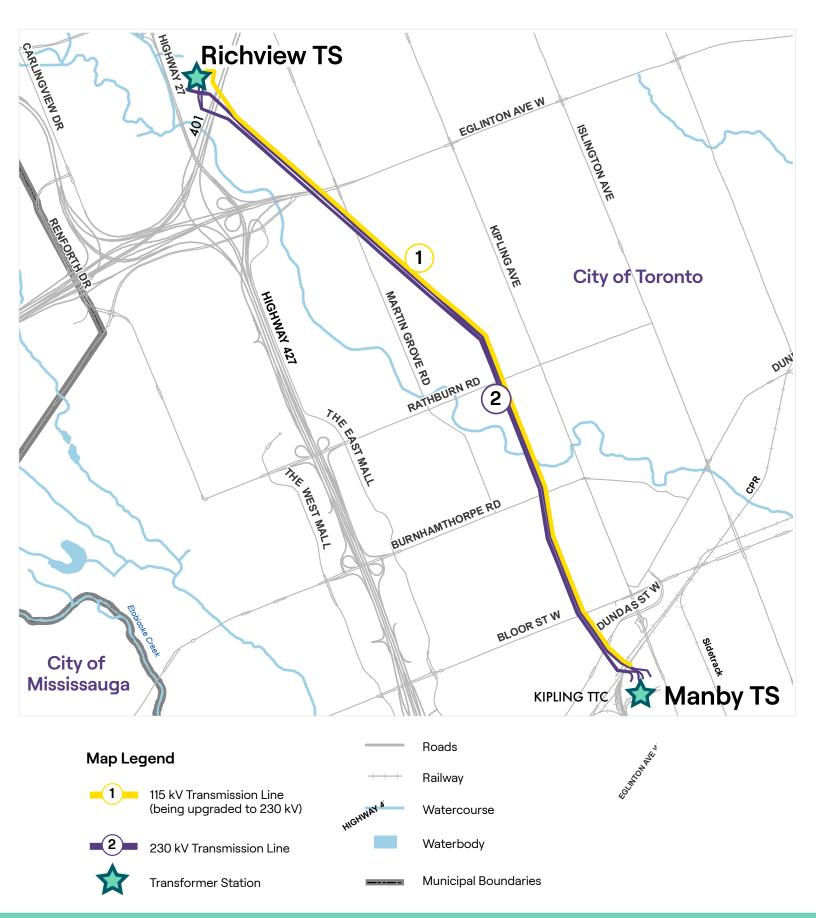




@HydroOne.com

HydroOne.com/Etobicoke





Appendix B2 Community Open House #1 Comment Form





COMMENT FORM Etobicoke Greenway Project Community Open House, July 6 2022

Thank you for attending Hydro One's Community Open House! We value your feedback and comments. Please take a moment to answer a few questions, or take this comment form home and send it to us at your convenience.

1. Did you find the open house helpful in understanding the Project?

Yes / Somewhat / No

2. Do you have any comments or questions on the information shared this evening?

3. Do you have any concerns about this project? Do you have any suggestions you'd like to share to help address your concerns?

Additional comments or questions:

Please provide your contact information so that we can follow up with you on your comments or questions, and add you to our project contact list for future communications.

Name: _____

Tel: _____ Email: _____

Please leave your comment form with a project team member or send it to:

Community Relations, Hydro One 483 Bay Street, 6th Floor, South Tower, Toronto, ON M5G 2P5 Tel. 1-877-345-6799; Email: <u>Community.Relations@HydroOne.com</u>

Please be advised that any of your personal information contained on this comment form will become part of the public record files for this project, and may be released, if requested, to any person, unless you state on this form that you do not consent to your personal information becoming part of the public record files and disclosed to any person upon request.

Appendix B3 Community Open House #1 Information Panels and VOH Presentation






Welcome

Etobicoke Greenway Project Community Open House #1

Why we are here:

- Present project need
- Discuss the Environmental Assessment process
- Share what's involved in rebuilding and energizing
 - the line, including vegetation requirements
- Introduce our commitment to re-imagine the corridor and collect initial input
- Listen to feedback and present next steps



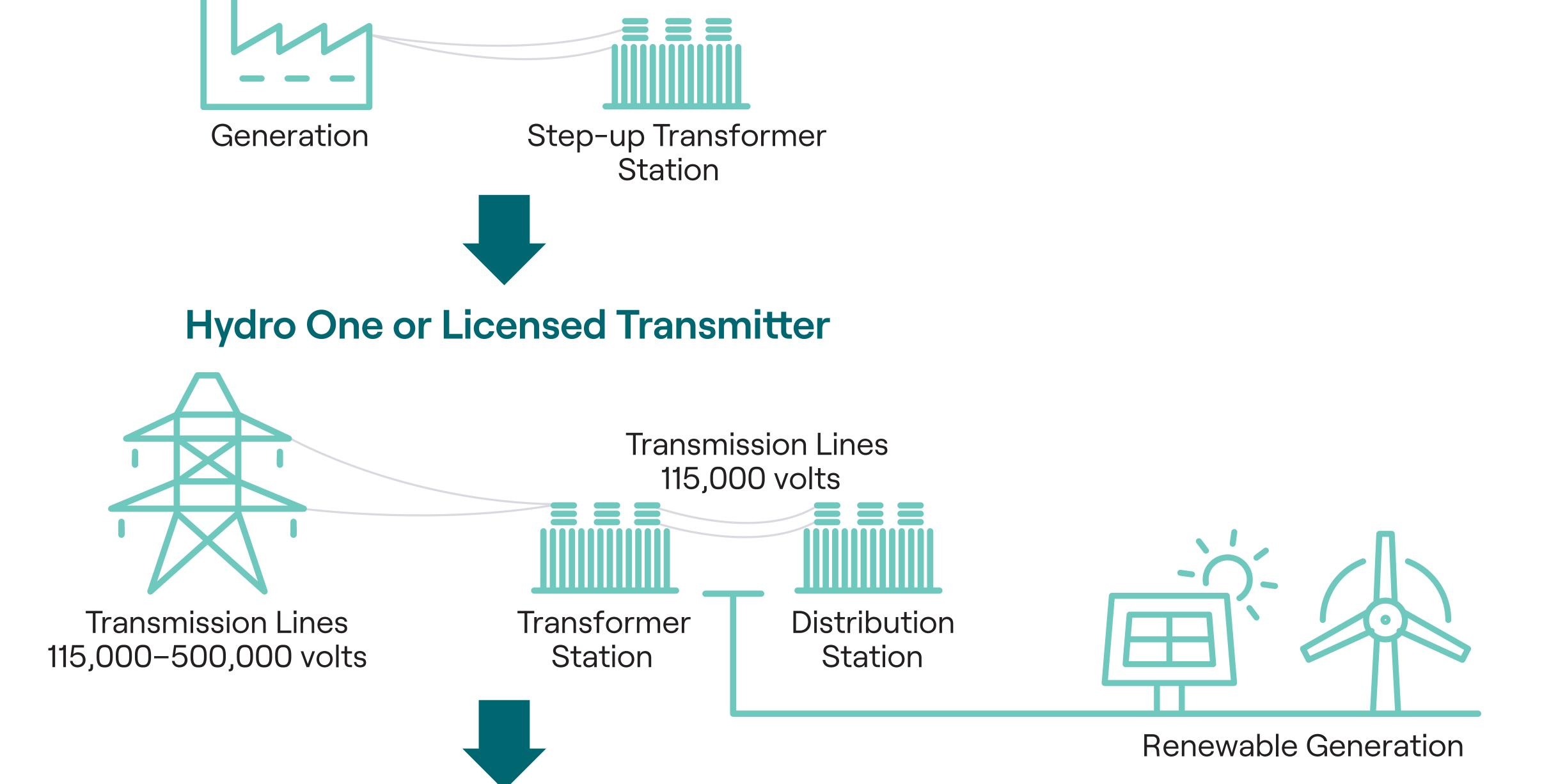




We Keep the Lights On

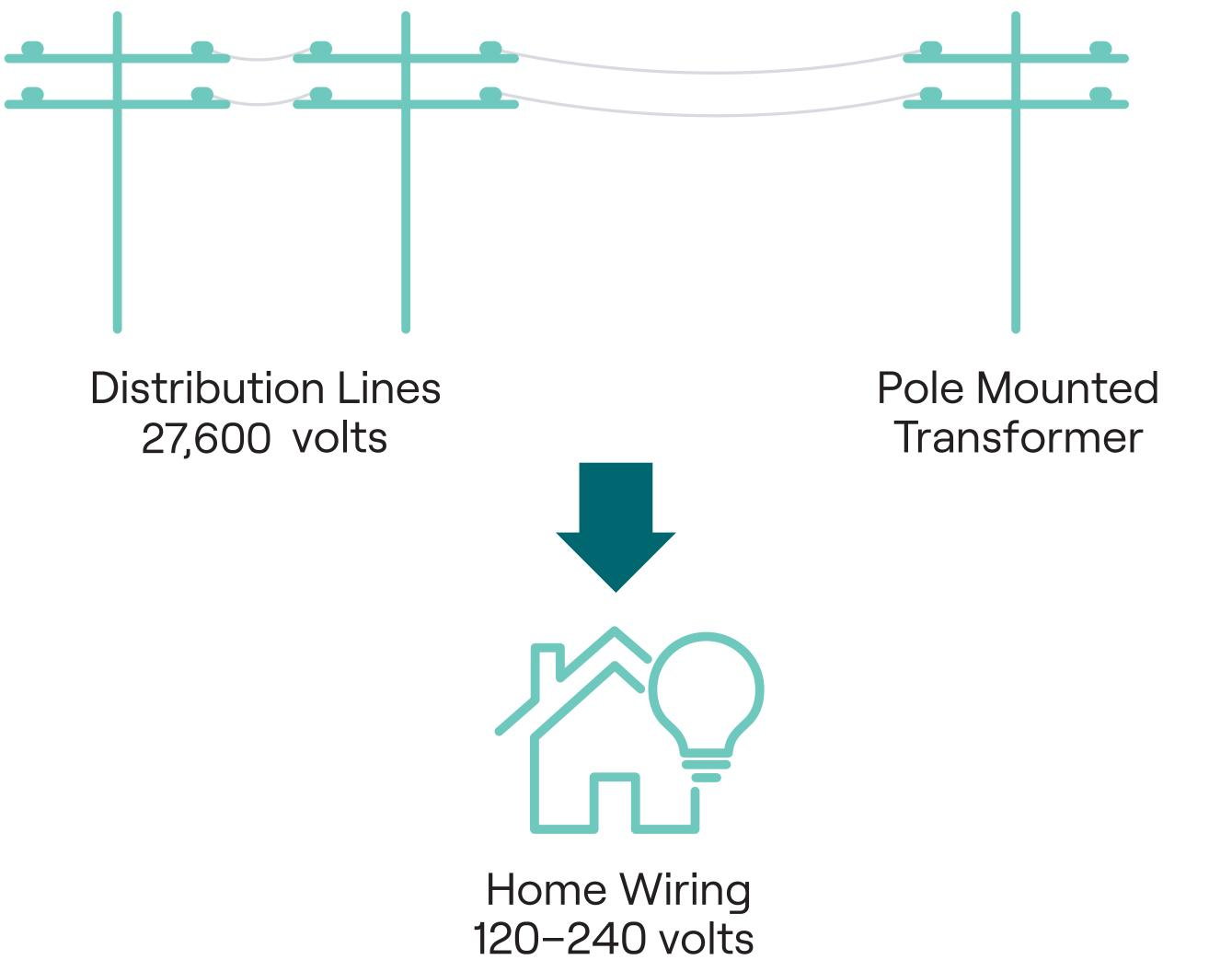
We energize life for people and communities, helping Ontarians live a better and brighter future. We distribute power to Toronto Hydro, to help keep the lights on for homes and business in your community.

Ontario Power Generation and Private Generation Companies





Toronto Hydro









Local Energy Partners

Building infrastructure to meet the energy needs of today and tomorrow involves a number of partners, including:







The Independent Electricity System Operator (IESO) oversees planning to ensure electricity needs are met both now and in the future.

Builds, owns, operates and maintains the electricity facilities across the Province of Ontario.

Builds, owns, operates and maintains the distribution electricity facilities within the City of Toronto.



Ministry of the Environment, Conservation and Parks



Legislative authority for environmental assessments in Ontario.

Regulates the electricity market in Ontario, including electricity rates.





Meeting Your Community's Energy Needs

To ensure energy is available when and where its needed today and in the future, Hydro One is proposing to rebuild an existing 115 kilovolt (kV) transmission line into a 230 kV line between Richview and Manby

Transmission Stations.

This 6.5 km hydro corridor is a critical electricity highway serving west and central Toronto. The corridor includes two 230 kV lines that are energized and one 115 kV line that is non-energized.

This project was identified in the Toronto Integrated Regional Resource Plan, led by the Independent Electricity System Operator with input from Toronto Hydro and Hydro One, to support economic growth, transit initiatives and electrification.

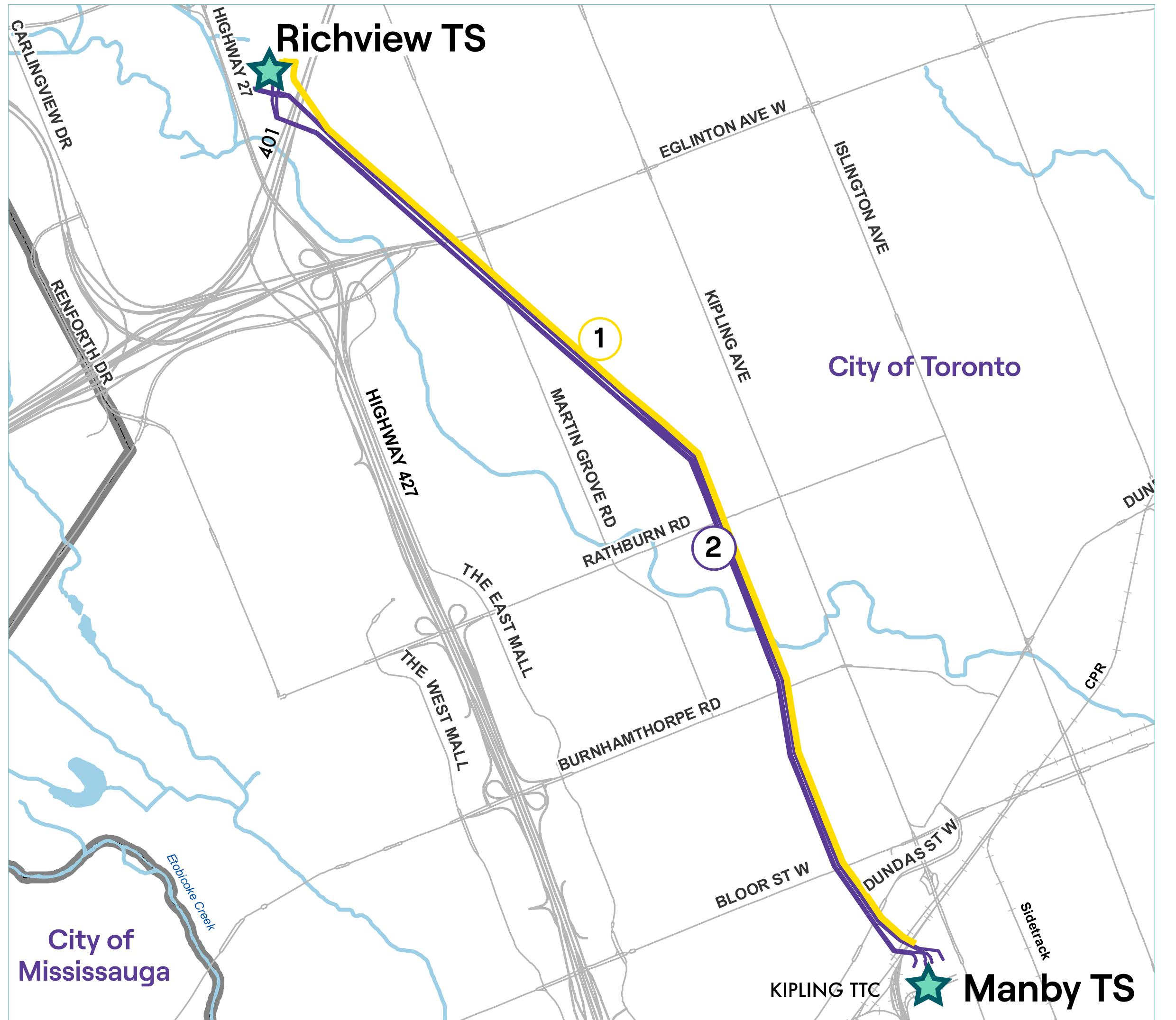
We are beginning the Class Environmental Assessment process and expect the in-service date will be 2026.

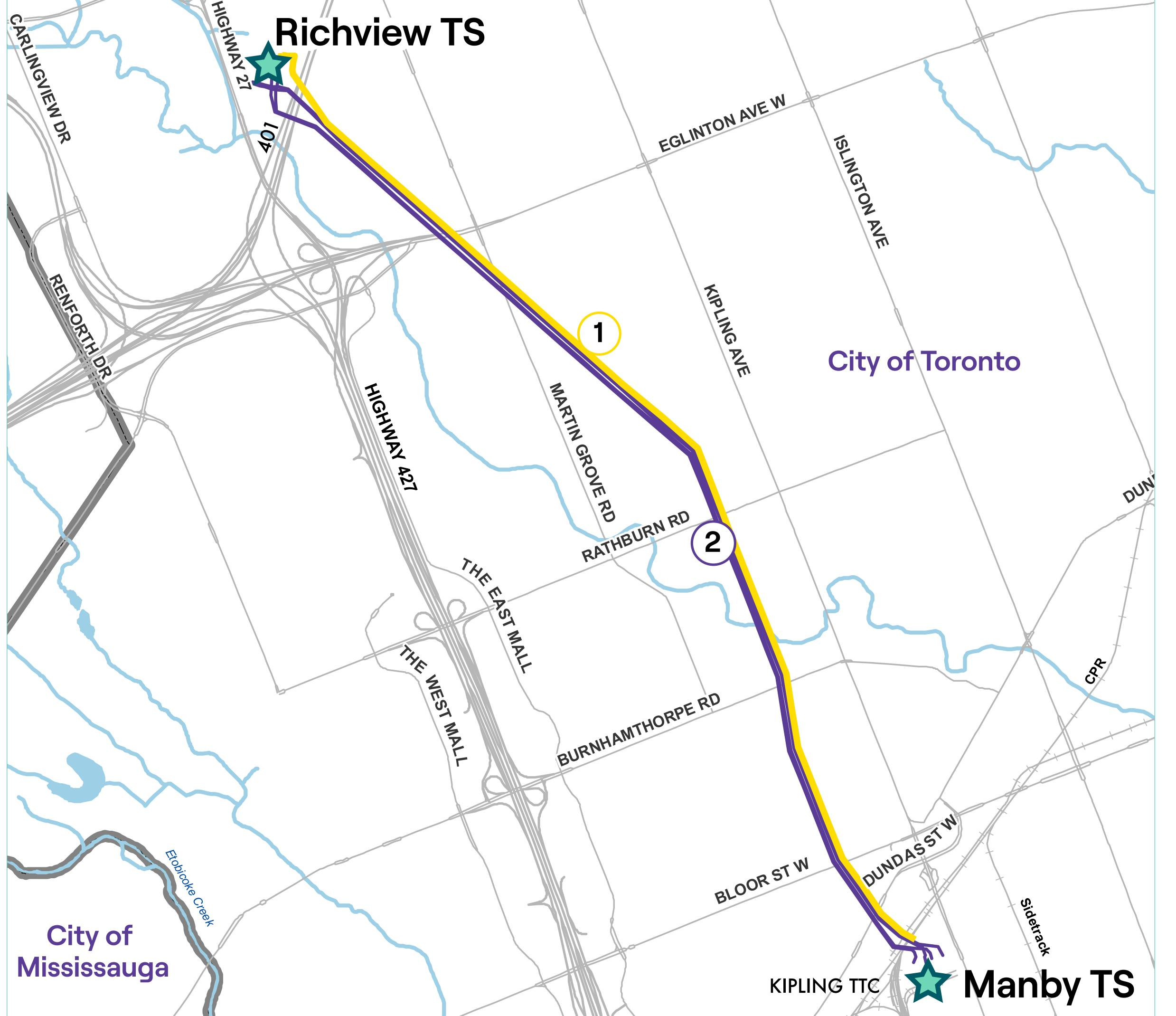






Etobicoke Greenway Corridor






Map Legend



115 kV Transmission Lines (being upgraded to 230 kV)





+++++

Railway

Municipal Boundaries

Watercourse

Waterbody





What is a Class Environmental Assessment?

This project is subject to the Class Environmental Assessment (Class EA) for Minor Transmission Facilities (Hydro One, 2022), in accordance with the Ontario *Environmental Assessment*

Act. This process ensures that transmission projects that have a predictable range of effects are planned and carried out in an environmentally acceptable manner.

As we begin the Class EA process, all project planning will be shaped by:




Engagement with government agencies, residents, interest groups, elected officials and Indigenous communities





Collection of environmental data



Identification of potential effects and mitigation measures

Hydro One's Class EA is available at: HydroOne.com/ClassEA





Project Milestones

June 2022 Notice of Commencement

July 2022

Community Open House Series #1

August 2022

Corridor Walks, Community Workshops & Ongoing One-On-One Meetings

November 2022

Community Open House Series #2

February 2023

Draft Environmental Study Report Release for Public Review and Comment

May 2023

Final Environmental Study Report Submission

2023

OEB Section 92: Leave to Construct Approval Submitted

2023

Community Open House Series #3

2024 **Construction Begins**

2026

Line In Service

*All dates are anticipated and could change based on project feedback.






Energizing the Line

We are proposing to rebuild and energize the line by:




Removing towers and wires on the east side of


the corridor



Installing new towers and wires that can carry a voltage of 230 kV



Connecting the new line to Richview TS and Manby TS, which will require work within the stations



Preparing the area for construction and the future energizing of the line by assessing obstructions and trimming or removing








Proposed Tower Design

Based on our preliminary design, the new towers will be:



Similar in design to the lattice structures on the west side of the corridor



Slightly taller than existing towers



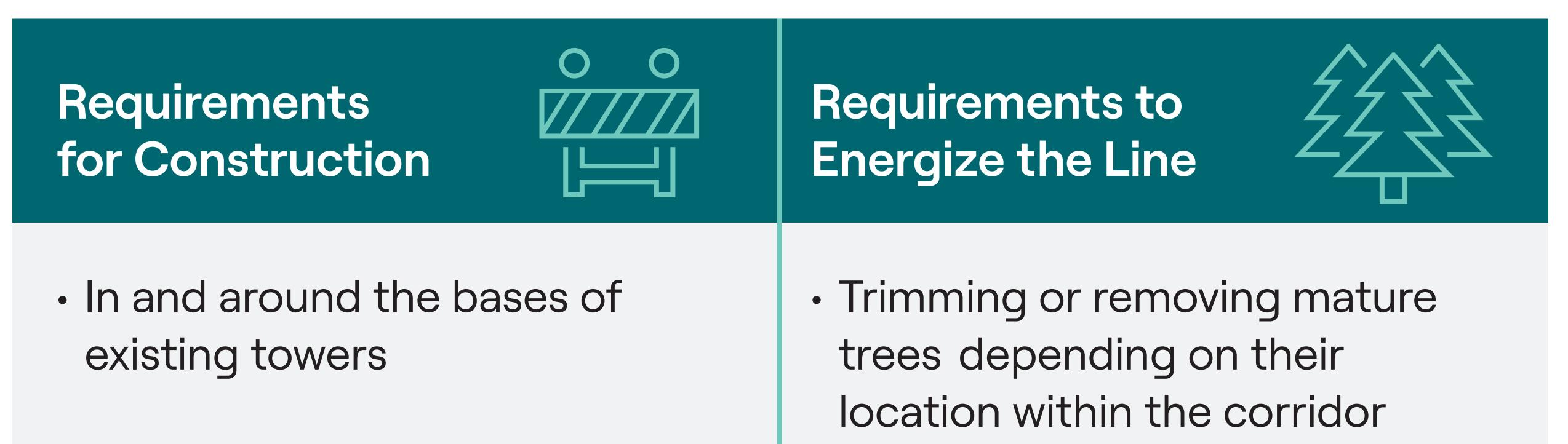
Generally constructed at or near existing locations





Vegetation Removal and Trimming

The existing transmission line has not been energized for several decades, resulting in vegetation that has grown significantly. Trimming and removal will be required to facilitate construction and the safe operation of the line in the future. In an effort to preserve vegetation, our team is exploring various construction methods and staging the timing of the vegetation work.



- Where equipment must be set-up
- Temporary access road locations

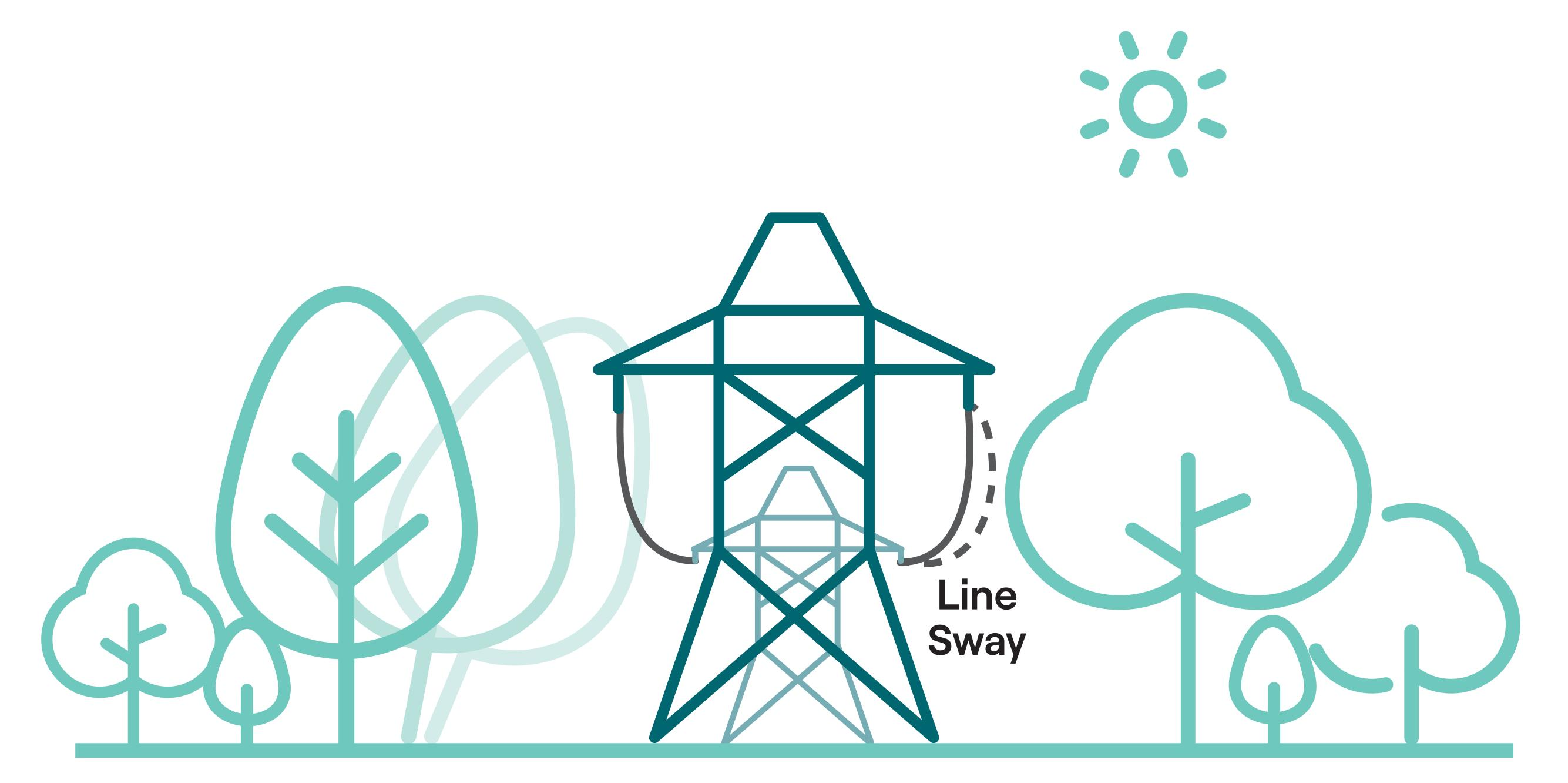
and species type

 Removing fast growing young trees or thick brush, and mature trees that are in poor health





Vegetation that Could Pose a Risk



Hazard Tree

Hazard Tree

that can fall into the power line

that can grow into the power line





Vegetation Management at Mimico Creek

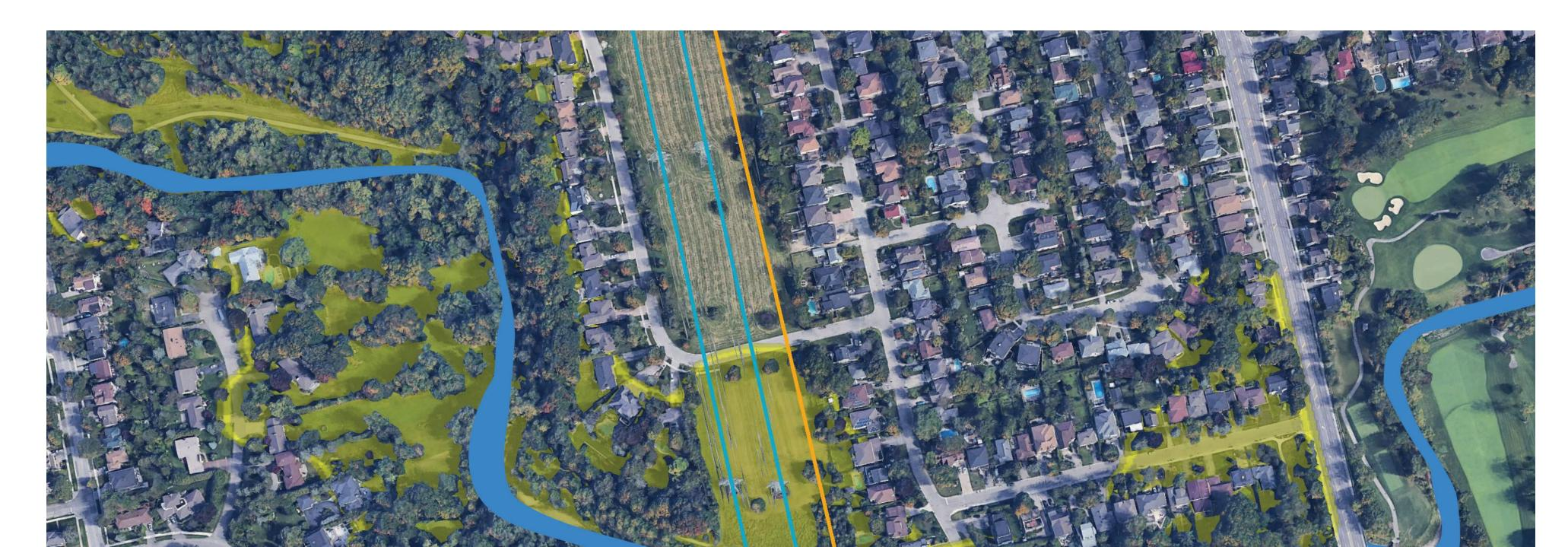
Hydro One is working closely with Toronto and Region Conservation Authority (TRCA) to mitigate environmental impact in TRCA regulated areas. For example, protecting the ecologically sensitive area beside Echo Valley Park at Mimico Creek has informed

TRCA restoration priorities near Mimico Creek include:

Planting that reduces creek bank and hillside erosion, and planting that shades the creek

Mimico Creek

 Enhancing biodiversity and habitat connection by planting pollinators and native plants, and controlling invasive species



Existing Energized 230 kV Transmission Lines
 Existing Non-Energized 115 kV Transmission Line To Be Replaced
 And Upgraded By A New 230 kV Transmission Line
 TRCA Regulation Limit

TRCA Regulated Area at Mimico Creek





Vegetation Management near Willowridge Road

A TRCA-regulated area north of Eglinton Avenue is also part of the Mimico Creek watershed. TRCA priorities include:

• Wetland and meadow restoration best practices, such as invasive species removal, soil improvement, and native planting



TRCA Regulated Area Near Willowridge Road



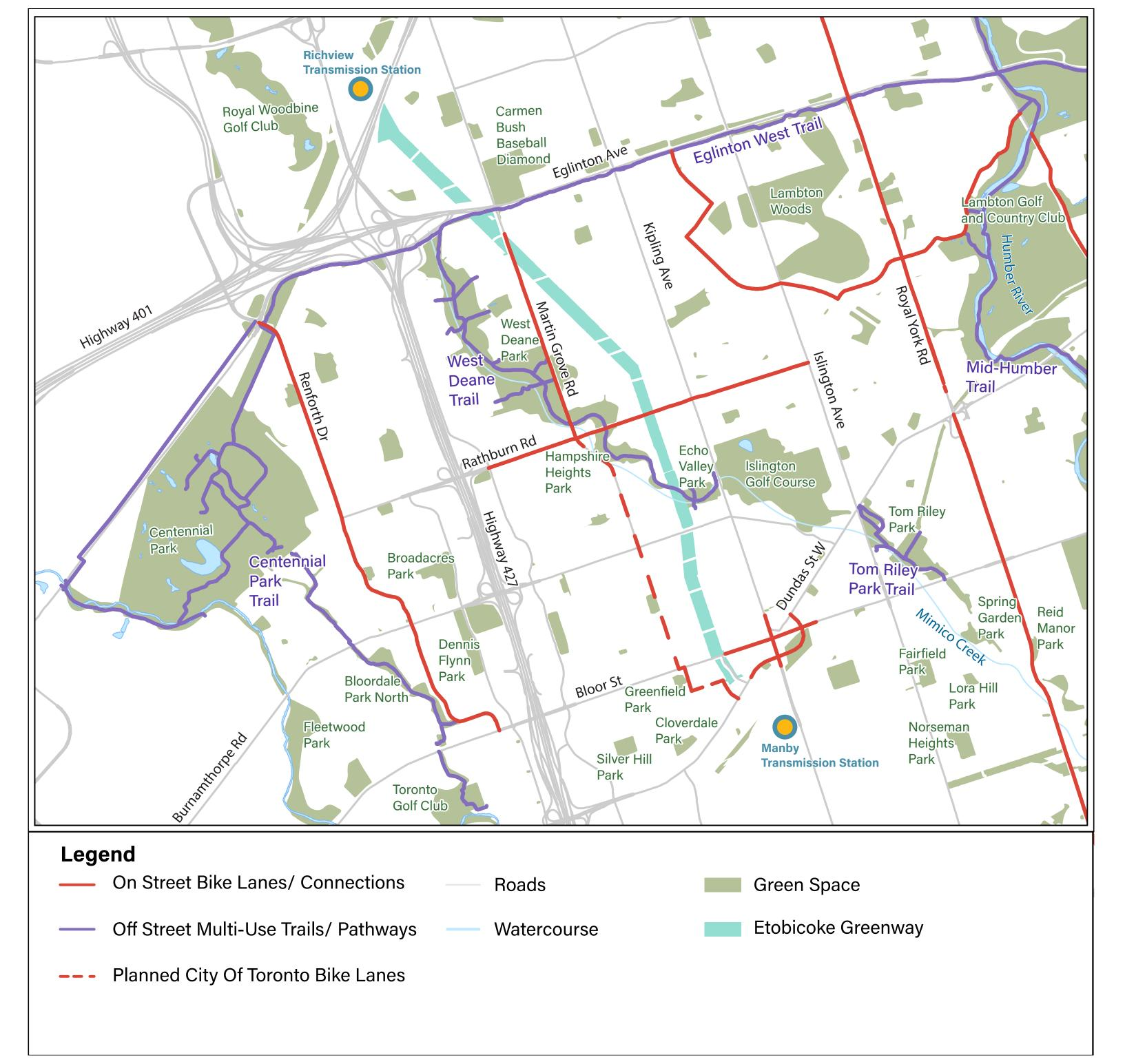
Reimagining the Etobicoke Greenway



Hydro One is investing in hydro corridors as urban assets that do more than deliver energy. Making the corridor publicly accessible



is the first step. We are committed to working with community members to create a shared vision for the Etobicoke Greenway. We want to hear your ideas and feedback on ideas like paths and trails, as well as other recreational amenities.



The Etobicoke Greenway has the potential to connect to








Our Approach to Reimagining the Corridor

Our process for working with the community to reimagine the corridor will include:





Listening to priorities for public use of the greenway during corridor walks and community workshops



Working with our design team and technical experts to balance community priorities with design, safety, technical and budget parameters



Co-creating a vision and plan, which we will share at our fall Community Open House








Exploring Design Opportunities

As part of the engagement and design process, Hydro One will work with the community to consider possible uses and amenities that meet corridor safety and technical requirements.





Places





Planting

Amenities





Community Engagement

We are committed to engaging with the community throughout each stage of the project by:

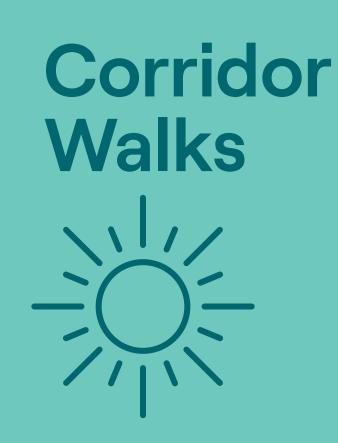
- Providing a number of opportunities to share information about the project
- Understanding the community's perspective, collecting input and considering options to mitigate impacts where possible
- Creating a shared vision for the corridor that can be enjoyed by the community for years to come

We invite community members to sign-up and participate at upcoming opportunities:

Community Open House









Community Workshops









How to get Involved

Your input is important to us. Join us at upcoming engagement opportunities. Additional information for each event will be distributed in advance.



Community Open House #1 July 6, 2022 6:00 – 8:00 p.m. EST St. Andrew's Presbyterian Church Islington 3819 Bloor Street West Walk #1 (from Dundas Street to Mattice Avenue) August, 2022 Workshop #1 (South) Summer, 2022

Community Open House #2 July 14, 2022 6:00 – 8:00 p.m. EST Martin Grove Baptist Church 35 Hedges Boulevard

Walk **#2 (from Mattice** Avenue to Echo Valley Park) August, 2022 Workshop #2 (North) Summer, 2022

Virtual Community Open House July 21, 2022 7:00 – 8:00 p.m. EST To participate dial 1-800-581-4127 and visit EtobicokeGreenway.ca to view the live stream Walk #3 (from Echo Valley Park to North Heights Road) August, 2022

Walk #4 (from North Heights Road to Eglinton Road) August, 2022

Walk **#5 (from Eglinton Road to Highway 401)** August, 2022





Thank You for Coming

Please fill out a comment form before you leave, or send us your comments afterward.

Join our project contact list to receive important updates.



416.345.6799



Community.Relations@HydroOne.com



www.HydroOne.com/Etobicoke

Follow us

@HydroOneOfficial









Welcome Virtual Community Open House #1

Etobicoke Greenway Project

Why we are here



Present project need and discuss the Environmental Assessment process



Share what's involved in rebuilding and energizing the line, including vegetation requirements



Introduce our commitment to re-imagine the corridor and collect initial input



Listen to feedback and present next steps



Meeting Your Community's Energy Needs

- To ensure energy is available when and where its needed today and in the future, Hydro One is proposing to rebuild an existing 115 kilovolt (kV) transmission line into a 230 kV line between Richview and Manby Transmission Stations.
- This project was identified in the Toronto Integrated Regional Resource Plan, led by the Independent Electricity System Operator with input from Toronto Hydro and Hydro One, to support economic growth, transit initiatives and electrification.



Etobicoke Greenway Corridor

Map Legend

1

2

Transformer Station

115 kV Transmission Lines (being upgraded to 230 kV)

230 kV Transmission Lines

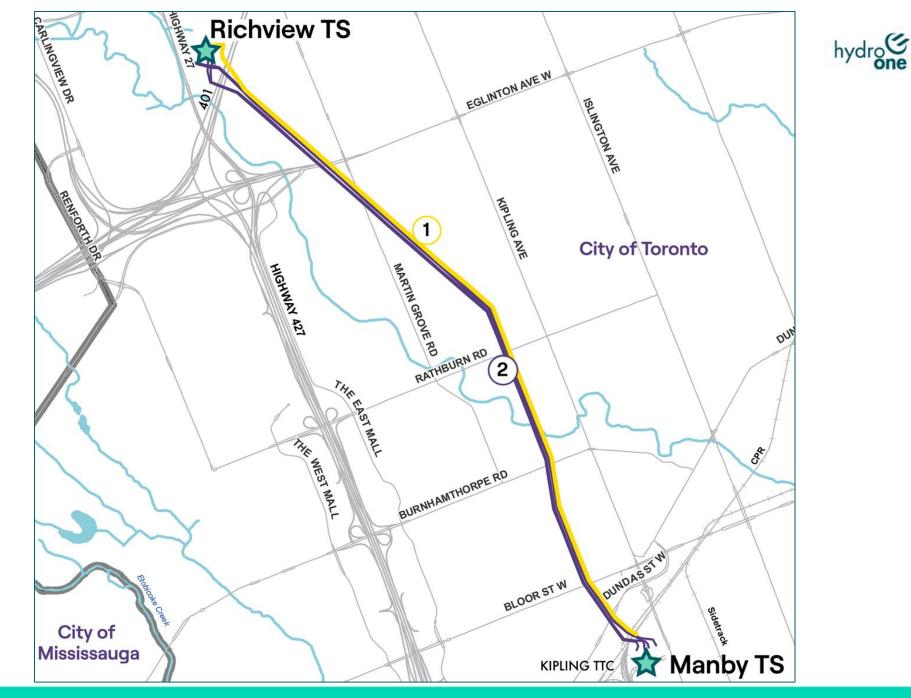
Roads

Railway

Watercourse

Waterbody

Municipal Boundaries



Project Milestones





What is a Class Environmental Assessment?



This project is subject to the Class Environmental Assessment (Class EA) for Minor Transmission Facilities (Hydro One, 2022), in accordance with the Ontario *Environmental Assessment Act*. This process ensures that transmission projects that have a predictable range of effects are planned and carried out in an environmentally acceptable manner.

As we begin the Class EA process, all project planning will be shaped by:



Engagement with government agencies, residents, interest groups, elected officials and Indigenous communities



Collection of environmental data



Identification of potential effects and mitigation measures

Hydro One's Class EA is available at: HydroOne.com/ClassEA

Energizing the Line



We are proposing to rebuild and energize the line by:



Removing towers and wires on the east side of the corridor



Installing new towers and wires that can carry a voltage of 230 kV. New towers will be:

- Similar in design to the lattice structures on the west side of the corridor
- Slightly taller than existing towers
- Generally constructed at or near existing locations



Connecting the new line to Richview TS and Manby TS, which will require work within the stations



Preparing the area for construction and the future energizing of the line by assessing obstructions and trimming or removing vegetation

Vegetation Removal and Trimming



- The existing transmission line has not been energized for several decades, resulting in vegetation that has grown significantly.
- Trimming and removal will be required to facilitate construction and the safe operation of the line in the future.
- In an effort to preserve vegetation, our team is exploring various construction methods and staging the timing of the vegetation work.

Requirements for Construction	Requirements to Energize the Line
 In and around the bases of existing towers Where equipment must be set-up Temporary access road locations 	 Trimming or removing mature trees depending on their location within the corridor and species type Removing fast growing young trees or thick brush, and mature trees that are in poor health

Vegetation Management in Toronto and Region Conservation Authority (TRCA) areas



TRCA Regulated Area Near Willowridge Road

hydro

Reimagining the Etobicoke Greenway

- Hydro One is investing in hydro corridors as urban assets that do more than deliver energy.
- We are committed to working with community members to create a shared vision for the Etobicoke Greenway.
- We want to hear your ideas and feedback on ideas like paths and trails, as well as other recreational amenities.





Our Approach to Reimagining the Corridor

Our process for working with the community to reimagine the corridor will include:



Listening to priorities for public use of the greenway during corridor walks and community workshops



Working with our design team and technical experts to balance community priorities with design, safety, technical and budget parameters



Co-creating a vision and plan, which we will share at our fall Community Open House



Exploring Design Opportunities





Paths



Amenities



Places



Planting

How to get Involved

Your feedback is important to us, and we want to hear from you. You can provide us with your feedback by:



Asking a live question tonight



Contacting Community.Relations@HydroOne.com or 1.877.345.6799



Attending future engagement opportunities

To stay up to date on project details, please visit **www.HydroOne.com/Etobicoke**



Speakers and Panelists





Alex Moskalyk Sr. Manager, Community Relations



Adam Haulena Environmental Specialist



Dana Gardner Manager, Community Relations



Patrick Howe Manager, Forestry Services



Genti Dhamko Project Manager



Ahmed Maria Director, Transmission Planning, IESO



Thank you

For more information, please visit www.HydroOne.com/Etobicoke



Appendix B4 Community Open House #1 Summary Memo



Memo



То:	Renee Pettigrew, Hydro One Networks Inc.
From:	Karla Kolli, Dillon Consulting Limited (Dillon) Lucia Jara M. , Dillon
Date:	September 2nd, 2022
Subject:	Etobicoke Greenway Transmission Line Project
	In Person and Virtual Community Open House #1 Summary Report
Our File:	18 -7554

This memo summarizes the first series of Community Open Houses (COH): two in-person meetings and one virtual meeting. The first event was held in-person on July 6th 2022 from 6:00pm to 8:00pm at St. Andrew's Presbyterian Church Islington. The second in the series was held in-person on July 14th at the Martin Grove Baptists Church from 6:00pm to 8:00pm. The third in the series was held virtually on July 21st from 7:00pm to 8:00pm. These three COHs introduced the project to the community, and provided opportunities for participants to provide feedback input and ask questions from the project team.

For the in-person COHs Hydro One displayed informational panels introducing the Project, and staff were available to listen and collect to feedback, input, and respond to questions. Additionally, there were maps available for residents to identify homes within the study area. The virtual meeting included a presentation introducing the Project and details described above, followed by a live question and answer period with members of the project team.

Topics shared during all COHs included:

- Project need
- Class Environmental Assessment (EA) process
- What's involved in rebuilding and energizing the line, including vegetation requirements
- Hydro One's commitment to re-imagine the corridor
- Next steps, including corridor walks and design workshops

Hydro One's subject experts attending the COHs included representatives from forestry, community relations, environment, project delivery, and engineering.

The Notice of Commencement for the Project, and invitation for both the in-person and virtual COH was emailed to the Project contact list, sent by Canada Post admail the week of June 27th, 2022, and was published in the Etobicoke Guardian on Thursday June 23. The Notice of Commencement included Hydro One's contact details for community members to provide comments or ask questions.

	Table 1: Summary of In-Person and Virtual Sessions		
Date and Time	Location	Number of Attendees	
	In – Person Sessions		
July 6 th , 2022 6:00 p.m 8:00 p.m. E.T.	St. Andrews Presbyterian Church Islington – 3819 Bloor St. East	Approximately 40	
July 14 ^h , 2022 6:00 p.m. – 8:00 p.m. E.T.	Martin Grove Baptist Church – 35 Hedges Blvd	Approximately 30	
	Virtual Session		
July 21 ^{st,} 2022 7:00pm – 8:00pm	Live streamed presentation and Q&A	Approximately 1138	

In-Person Sessions

For the in-person COHs, approximately 70 attendees combined for both in person sessions. (**Table 1**). Participants were invited to read and learn more about the Project through information panels and had the opportunity to speak directly with the project team and associated subject matter experts.

Overall, during the in-person meetings the community shared feedback and asked questions about the subjects noted below. These are reflective of questions asked and themes discussed during the virtual COH as well:

- What the work will look like;
- What changes adjacent residents would see, including location of towers, temporary roads, wires, and tree removals;
- Potential health concerns from re-building the line;
- Considerations being given to burying the line;
- Inconsistency regarding right-of-way maintenance (grass cutting, garbage removal etc.);
- What the approach to re-imagine the corridor entails; and

• How we will incorporate community feedback for re-imagining the corridor.

During both in-person sessions comment forms were provided to the attendees. **Table 2** shows the public's input provided in the comment forms.

Through dialogue and comment forms, community members shared feedback on potential amenities to be considered as part of re-imagining the corridor. Below are the main themes provided by the community members:

- Dog parks;
- Pollinator gardens;
- Allotment gardens;
- Skating rinks;
- Multi-use trail;
- Biking path; and,
- Mown fields.

All community members that requested additional information have been added to the main contact list, and additional information has been shared via e-mail and phone calls. Participants who had further questions were encouraged to contact the Project Team directly, at <u>community.realtions@hydroone.com</u> or 1-877-345-6799.

Virtual Session

There was a total of 1138 participants who joined the virtual COH. During the virtual meeting, Hydro One walked through a presentation which was followed by a live question and answer period with the Project team. Listeners were able to submit their questions online or dial in to join a live queue. The virtual meeting included a panel of Hydro One and IESO representatives and a moderator.

During the virtual meeting, Hydro One responded to a mix of online and live questions. If listeners where unable to ask their live questions, they were encouraged to contact Hydro One's Community Relations team. Questions asked outside of the virtual COH were addressed by the Community Relations team. A total of 61 questions were asked during the virtual COH. Not all questions were answered live, some were addressed after the virtual COH.

The following themes were found among the questions asked:

- Construction impacts including: noise, scope of vegetation work, potential power interruptions requirements, traffic impacts, construction methods, tower location and design, and potential visual changes;
- Project need and options considered, including burying the line;
- Environmental Assessment process;
- Health and safety in the corridor once the line is re-built;
- Participants shared potential amenities for consideration as part of re-imagining the corridor:

- Trail for walkers and cyclists to connect to the transit system;
- Off leash area for dogs;
- \circ $\;$ Mowed areas to be used for casual sports and activities;,
- Allotment gardens;
- Compost and garbage bins;
- Lighting through the corridor; and,
- Pollinator gardens.

The full list of questions can be found in **Table 3.**

Overall Summary of Input

The subjects discussed at the COH events were classified into five main categories:

- Category 1: Current activities in corridor
- Category 2: Reimagining the corridor
- Category 3: Construction
- Category 4: Engineering
- Category 5: Health and Safety

Community Open House #1 – South Section of Corridor Date: July 6th, 2022 Number Attendees: 40

This table summarizes the input provided by attendees

Subject	Main Themes	General
Category 1: Current activities in corridor	Walking Dog Walking Grass maintenance Cross country skiing	Residents noted that currently the corridor is mostly used for leasure walking and dog walking. A group of residents noted they take care of the grass maintenance in the portion of the corridor in close proximity to their homes. In addition to this, a resident also noted the corridor has been used for cross country skiing.
Category 2: Reimagining the corridor - Support towards making the trail public	Connecting the corridor to larger bike networks Making the corridor for "everyone"	Numerous residents support the corridor becoming a connection to larger bike networks. There was support shown to make the corridor available to the public. This would also enhance access to transportation facilities, connection between Mimico Creek

Subject	Main Themes	General
	Better access to the GO facilities	and Kipling Station and provide greenspace for existing and proposed residential buildings.
	Greenspace for condos and new developments	
	Connection between Mimico Creek and Kipling Station	
Category 3: Reimagining the corridor -	Pollinator Meadow Mowed path	Residents suggested pollinator meadows to maintain and enhance naturalization of the
Activities community members	Connecting the corridor to larger bike networks	area, off leash areas for dogs as many residents already use this area for those purposes, seating and artwork were supported by community members as well.
support, in relation to the	Off-leash areas (dog areas) Specific mention of the need	The separation of bike from pedestrian trai was mentioned to ensure safety for walker
reimagining of the corridor	of a dog area in the north end	Berms were also noted to improve protection. A suggestion for ice rinks was
	Seating	made, as these have been done in the past by residents. The design team from Hydro
	Artwork Separation of bike trails and	One made sure to take note of these suggestions. These is being considered as
	pedestrian trails	the design of the trail progresses. A signalized crossing at Burnhamthorpe
	Ice rinks	Road was suggested, in order to ensure safety when crossing the road and accessin
	Signalized crossing at Burnhamthorpe	the remaining section of the corridor. Hydro One's design team noted that a signalized
	Berms as a way to improve sense of protection	crossing would involve the City of Toronto. The team is having discussions with the city in regard to their involvement in the projec
Category 2: Reimagining the Corridor – Issues the public	Separation of bike trails and pedestrian trails	The separation of bike from pedestrian trai is recognized as desirable for residents. Hydro One's design team noted this may

Subject	Main Themes	General
brought up in regards to the design of the corridor	Safety Concerns when opening trails to the public Pests (mice) concern with lack of trail maintenance	pose a design challenge due to space, but the preference was recorded. Residents noted that the lack of maintenance of the corridor (tall grass) triggers pest issues. Hydro One took note of this, and confirmed that maintenance of the trail is still being discussed and will depend on the design and material of the trail.
Category 3: Construction Impacts – concerns the public noted in regards to the construction of the new transmission line and the corridor	Conservations of trees Changes in view from backyard will be a concern (visual impacts) Concern about permanent road extension Drainage Issues	Many residents expressed concern regarding trees being removed. They want to preserve as many trees as possible. Hydro One's forestry team confirmed the protection of trees is a main priority. The team noted vegetation removal is still being determined and will be based off tower/line location and compatibility of the vegetation with the infrastructure. Visual impact concerns were mentioned throughout the event. Having a temporary access/extension road become permanent was also raised as a concern; Hydro One the temporary access roads would only be used for the construction and the maintenance of the towers. The team confirmed that there are no plans for a permanent access road. Furthermore, Hydro One explained the Environmental Assessment process and the Environmental Study Report which would include a visual impact assessment. A resident pointed out drainage issues in his property. Hydro One has looked into this and continues to do so. Drainage will be assessed as part of the construction phase o the project.

Subject	Main Themes	General
Category 4: Engineering	Burying lines Tower Locations Energy consumption concern	A resident inquired about the "whys" of choosing not to bury the lines. Burying the line on the east side of the corridor in parallel to the two existing energized overhead lines presents challenges from a technical, environmental and cost perspective. Burying the line is not technically feasible, and burying all three lines would be highly disruptive to the environment, community and existing infrastructure in the area, and comes at a higher cost. Given this, re-building the existing line on the east side with lattice steel towers is the recommended solution to help meet the City of Toronto's energy needs. Residents inquired about the location of the towers. Hydro One noted the location of the towers have not been determined yet and confirmed these will be shown in the next open house in the fall of 2022. Residents inquired about energy consumption changes.
Category 5: Health and Safety - Community Concerns in regards to health and safety	Electric and magnetic fields (EMF) health concerns in relation to transmission line and towers Amenities leading to potential noise and light disruptions	EMF concerns were brought up by multiple attendees. These concerns were addressed by the Community Relations (CR) team and the team committed to following up on concerns that could not be resolved at the meeting. Additional information was provided after the event through face to face meetings emails and phone calls. ,
	Concerns around the invitation of the public to the corridor and the impacts of additional people:	Attendees expressed several concerns about opening the corridor to the public. They noted that opening it to the public could mean an increase in pedestrian traffic

Subject	Main Themes	General
	garbage, dumping, noise, theft, motorized vehicles Lingering of public in the corridor causing safety issues Maintenance concern – who is going to maintain the corridor after it is open to the public? Wildlife concern (coyotes, ticks)	resulting in littering, less wildlife, and an impact on flora and fauna. Furthermore, residents noted that a trail could motivate people to linger and cause safety issues. The current lack of maintenance was also mentioned as a safety concern, as this usually attracts wildlife such as coyotes and ticks. Hydro One took note of these concerns, and these will be considered in the reimagining of the corridor.

Community Open House #2 – North Section of Corridor Date: July 14th, 2022 Number Attendees: 30

This table summarizes the input provided by the public throughout dialogue, during the COH.

Subject	Main Themes	General
Category 1: Current activities in corridor	Walking Dog Walking Grass maintenance Cross country skiing	Residents noted that currently the corridor is mostly used for leasure walking and dog walking. A group of residents noted they take care of the grass maintenance in the portion of the corridor in close proximity to their homes.
Category 2: Reimagining the corridor - Support towards making the trail public	Connecting the corridor to larger bike networks Making the corridor for "everyone" Better access to the GO facilities	Many residents showed support of the idea of a "pedestrian friendly" corridor and making it available to the public. This would enhance access to GO facilities, and provide greenspace for condos and new developments.

Subject	Main Themes	General
	Greenspace for condos and new developments	
Category 2: Reimagining the corridor - Activities community members support, in relation to the reimagining of the corridor	 Naturalization of the corridor Protecting trees Pollinator Meadow More forbs (flowering plants) Areas for physical activities for children Traffic light on Burnhamthorpe Rd. Connecting the corridor to larger bike networks Offf-leash areas (dog areas) Specific mention of the need of a dog area in the north end 	Naturalization was mentioned various times by residents as their preferred approach for the corridor. This will make it attractive for wildlife and reduce the impact on flora and fauna. This went along with the suggestion of pollinator meadows and forbs. Protecting trees was also noted as a significant request Residents showed interest in a trail that would connect the corridor to other networks and transportation facilities. Among other activities/infrastructure, attendees suggested areas where children can perform physical activities and dog area (off – leash areas). This was specifically noted for the north end area where there isn't much green space available. Hydro One's design team made sure to take note of these suggestions so these are considered throughout the reimagining of the corridor. A traffic light on Burnhamthorpe Rd was suggested to ensure safety when crossing the road. This crossing is essential to the design of the trail. Hydro One's design team noted that a signalized crossing would involve the City of Toronto. The team is having discussions with the city in regard to their involvement in the project.
2: Reimagining the Corridor – Issues the public brought up in	Maintenance – length of grass Separation of bike trails and pedestrian trails	The maintenance of the trails was a common theme as residents noted it has not been consistently maintained in the past/present Comments that tall grass attracts ticks and coyotes were noted. Residents also noted

Subject	Main Themes	General
regards to the trail being public	Safety Concerns when opening trails to the public Pests (mice) concern with lack of trail maintenance	the safety issues with having a shared trail. Bikes often speed and become a hazard for those walking on the trails. Hydro One took note of this, and confirmed that maintenance of the trail is still being discussed and will depend on the design and material of the trail.
Category 3: Construction Impacts – concerns the public noted in regards to the construction of the new transmission line and the corridor	Conservations of trees.	A main concern for residents in the area is the conservation of trees. Many pointed out trees that they would like to preserve to the forestry team. Hydro One's forestry team confirmed the protection of trees is a main priority. The team noted that Hydro One would make every effort to preserve vegetation, and was looking a unique solutions to keep removal to a minimum. The scope of vegetation removal is still being determined and will be based off tower/line location and compatibility of the vegetation with the infrastructure. Forestry team explained why certain trees need to be cleared and how the proximity to towers and the type of tree are both key factors when it comes to deciding removals.
Category 4: Engineering	Access to engineering reports and studies as per how the decision of replacing the transmission line was reached. Energy outages	A resident requested access to engineering reports and studies explaining to how the decision of replacing the transmission line was reached. Community Relations team took contact information to provide access to the reports after the open house. Residents inquired about electricity outages during construction and maintenance of towers/lines. Hydro One confirmed outage i not required, but took note of the concern. In addition to this, attendees expressed

Main Themes	General
	concern about impacts to traffic due to construction. Hydro One explained there wil be a traffic plan for construction and details will be provided closer to the construction date.
Electromagnetic Field (EMF) – Health Concerns in relation to transmission line and towers Concern for any impacts to Manby Station Traffic concerns- will traffic be affected?	EMF concerns were brought up by multiple attendees. These concerns were addressed and additional information was provided after the event(s). These concerns were addressed by the Community Relations team - all concerns were taken note off. Additional information was provided after the event through face to face meetings emails and phone calls. Attendees expressed several concerns abour o opening the corridor to the public. They noted that opening it to the public could mean an increase in pedestrian traffic resulting in littering, less wildlife, and an impact on flora and fauna. Hydro One's design team made sure to take note of these
	Electromagnetic Field (EMF) – Health Concerns in relation to transmission line and towers Concern for any impacts to Manby Station Traffic concerns- will traffic

Memo



Table 2: In-person COH Comment Forms Input

Did you find the COH helpful?	Do you have any comments or questions on the information shared?	Do you have any concerns or suggestions?	Additional comments or questions
		COH #1	
Somewhat	 Why not "Protect" the corridor rather than re-imagine uses For over 40 years the trees on the field side have been maintained The wires have never been an issue 	 We are concerned what trees will be affected Could we speak to anyone who will be dealing with the trees? Concerns raised: Upsetting the habitats of birds & animals 	Communication is not readily available we found out accidently that there was a meeting
Somewhat	 As we live on the corridor, we would very much like to have input on what is happening, specifically with our trees 	 We have a concern about our trees, and how the space is used in the future 	Offer that Hydro One can contact them at any time. Thank you for listening. We very much have a lot of concerns and wanted very much like to be consulted in all aspects of this project
Yes	 We back onto the west side of the corridor beside Tyre avenue I fully support pedestrian and bicycle paths, we need it to come out of the Kipling transit station and go north, at least to Burnhamthorpe Plantings, seating, keep an off-leash dog walking area (which is the main use now) Consider, with the city, a community gathering site 	 Whatever is done, it needs to be maintained. For example, there will need to be garbage/recycling bins that need to be emptied regularly Pedestrian level lighting may be needed for safety Construction crews need to be sensitive to the residential neighbourhood surrounding the corridor (eg. Hours of work and noise) 	There is a great opportunity to enhance the neighbourhood, for current residents and thousands of new units coming along Dundas Let's make use of it
Yes	• We want to ensure that the existing towers, when replaced, are replaced with	 At present we can see the existing lines and we want to 	

DILLON CONSULTING LIMITED www.dillon.ca Page 12 of 20

	new towers in the same location as the existing towers	ensure the new lines are not over powering	
N/A	N/A	 There is dumping in the corridor Mowing not great If we add a park, it won't be maintained If we add a trail, we need to separate cyclists from pedestrians Echo Valley had flooding, HONI beamed up the area 12 years ago #8 to #13 don't mess with it Birds migrate in the area 	 Nothing in the corridor near Lloyd Manor No parking lots Why not put the lines underground
		COH #2	
Yes	N/A	 If you are building a pedestrian path – it would be worth considering extending the pedestrian component of Auckland rd. since it carries a lot of foot traffic from Kipling station to the neighbourhood to the north 	N/A
Yes	N/A	 Allotment gardens in the plan? Fountain (s) to provide humans and dogs with drinking water. Apiaries? 	N/A
Yes	 I appreciate the outreach and the large number of project contacts available tonight to offer info and to ask questions. look forward to the walk sessions to get a more details look at our area (east side of 	trees having to be removed and looking forward to advice from OHs forestry team on how to	N/A

DILLON CONSULTING LIMITED www.dillon.ca Page 13 of 20

	 corridor on south side of Rivercove at Haliburton Ave.) Like the ideas for possible trail/bike path for the better accessibility, and some native planting for less mowing 	trees/bushes in advance of the tree removal	
Somewhat	N/A	 Access road please keep away from houses (middle of the field is okay) If you open up access I am concerned about safety/crime 	N/A
Yes	 Appreciate everyone answering questions Thank you for listening to our concerns We realize it is not our property but we all have taken care of this for you and us 	 Access roads to put tower in place- please put in middle Trees along line at our house especially If you open up to public i.e. Bike path – please put in middle away from houses Concerns: garbage, maintenance, crime, motorcycles, ATV machines 	N/A
Yes	 Will counterpoise be replaced? – i.e. will there be trenching along full length of project? What will the electro-magnetic field increase be at the east edge of ROW? i.e. health impacts for adjacent residents on east side. Re: corridor restoration – prefer natural vegetation with pollinators, with a gravel path and come low vegetation – trees/shrubs occasionally 	N/A	 Please put me on mailing list for notifications of future engagement opportunities, especially regarding detailed construction schedule and activities

• Will gravel construction access road be removed once construction is complete?	

DILLON CONSULTING LIMITED www.dillon.ca Page 15 of 20



	-			
Table 3: Questions	from	Virtual	Community	Onen House
		VIICAUI	Community	Openinouse

Answered Live	Question1		
Yes	Curious to know why the existing towers need to be rebuilt and why we cannot just update them? Will it affect the homes in the area?		
Yes	Why is there a need for an environmental assessment of this project when it is proceeding on the existing path as the current one? Says it seems like it is the same path.		
Yes	With so many people working from home, will this impact these individuals?		
Yes	What will the impact be on Dundas and Bloor St. in terms of traffic? Especially with construction of condos.		
Yes	Can we have a walking trail or bicycle trail through the system? [Dundas Street West up to Burhamthrope road and Echo Valley Park.]		
Yes	Wondering if there was any consideration to burying the lines underground?		
Yes	What types of towers are going to be built? E.g. 5G		
Yes	Her house backs onto the hydro field. There are wires on poles and will they be used or changed?		
Yes	Is there any need for property expropriation in order to install new towers?		
Yes	The environmental assessment report January 2022 appears to be a generic report not specific to this project. Where would I find the report for this project?		
Yes	What methods are going to be used to remove and install the new towers?		
Yes	Will private trees be impacted? If yes, how will homeowners be notified and compensated?		
Yes	Will the east towers be re-instated in the same location as they exist currently or will they shift east or west?		
Yes	Has consideration been given to community garden allotments along the corridor if this falls within safety requirements?		
Yes	Is a big part of the demand from the increase use of electric cars?		

Yes	Why were the "unenergized" lines left for 30 years? Why wasn't the area			
165	maintained (i.e. removing vegetation) over the years?			
Yes	I'm interested in the planting aspect. I live one block away from the corridor and always thought it is space not used to its potential. I would love to see native plant gardens, monarch butterfly attracting garden (today it was announced they are endangered) and community garden plots. Has consideration been given to these types of plantings?			
Yes	My concern is regarding noise management. Will there be any construction at night after 7pm and possibly go on until 3am. I'm in an area where construction can be heard at 9:30pm and this past May construction went on until 2am.			
Yes	What does it mean "energized" versus "non-energized" in your project document?			
Yes	How much notice will be given to the residents for any possible disrupt of power and would this be during the day or evenings? Will this be b mail/email or other?			
Yes	Do you anticipate any disruption to the local electricity supply while disconnecting the existing lines and reconnecting the new lines?			
Yes	Please elaborate the scope of "rebuild". What does that mean?			
Yes	Will the property owners on the east side of the corridor who will have significant view impact with large tree removal be individually contact far enough in advance to have discussion with your foresters about alternate acceptable plantings to help mitigate the dramatic change coming?			
Yes	Why can't you use the existing towers?			
No	What's the present power transfer capability of the corridor and when w it be completed?			
No	What standards are used in the construction?			
No	Interested in information on the engineering and health impact on thi upgrade.			
No	Can the community help more with activities in the community?			
No	Will the slide deck be available online including a summary of questions and answers from the first three public meetings?			
No	Is it legal to drive a snowmobile in the hydro fields?			

No	Is there any possibility to bury the lines vs. using towers?	
No	What is the name/firm looking after the design visioning workshops?	
No	Are there health concerns created by the new line since there are m residents nearby?	
No	It was stated earlier that the new towers will be placed at the same locations as the existing towers, where practicable. Do the taller towers supporting the new 230 kV line require more distance between the tower base and property lines as compared to the current towers built to support the de-energized 115 kV line? If yes, what is the required distance between the tower base and property lines?	
No	Have you done any research to determine the impact of an increase in electro magnetic frequencies (EMF) on the human body? What is the increase in EMF from the current level to the proposed level?	
No	Out of curiosity, why was this line originally de-energized?	
No	I'm concerned about the effects of increased EMF from these high volt power lines. I'm not crazy about living so close. There are well documented possible health effects.	
No	Who is the ultimate boss of this project? I would be very concerned abo Queen's Park pulling the plug on it.	
No	Someone raised a question about construction noise. I worry about operating noise. Will there be a low frequency noise emitting from the line once live?	
No	What assessment is proposed to understand the impact on human healt with the increase in the flow of power on the line? There are many home that run along the lines and people walk along the "green" space.	
No	Would you consider installing community gardens in the "greenway" complete with water supply, compost and garbage bins and lighting for evening gardening to make the use of this space GREEN. Now you mow the grass too often, and destroy the habitat for bugs and bees and othe creatures that make this mass of space their homes.	
No	I have been told the 2 existing lines are 125,000 volts each and the new line on the east side will be 250,000 volts. Is this true, and does the 250,000 line emit more electro magnetic radiation than the other lines Will there be any study on the impact of this radiation to residents whos homes back on to this hydro corridor?	

No	There are currently no trespassing signs at the public access points to the greenway. It does not seem you want the community to use the greenway, unless removal of the signs is part of the project?				
No	By how much will the new line increase the electromagnetic field generated by the power lines and is this increase safe to all surrounding communities?				
No	We have flood problems from the landscape of the land. Can we inform you of the areas that need assistance?				
No	How close may a condo/apartment be located to hydro wires? Example the 20th floor is beside a hydro line.				
No	Why are people prohibited from walking on the grass under the hydro lines?				
No	Regarding the construction of the new towers, what does "near or close to the existing towers mean? Will the new towers be constructed on the same footprint? I noticed stakes in the field, are these the planned positions for the new towers?				
No	The response to placing the lines underground was a little light. Is Hydro One stating that the cost of burying the lines is more important than the environmental impact of overhead wires and the return of green space t the community?				
No	With all of the technologies that we have, why can't the lines be buried underground? High power lines are underground in downtown Toronto				
No	What studies have been reviewed by the committee in regard speculation of the links between cancer growth in humans who to high power lines? Is there a specific distance that is consider				
No	What are the health risks associated with living so close to lines that wil now be carrying twice as much power, especially since there are a numb of schools underneath the power lines?				
No	Any power outages for the Willowridge area?				
No	Are the paths guaranteed to happen?				
No	We bought a property with the fact there was no hydro tower directly behind us, what say do we have?				
No	You indicated some of the issues were due to overgrown plants, trees, grass, etc. in the current situation which I see first hand. What is the pla after the new construction to not have this occur again? In other words				

	what is the annual planned expenditure for maintenance and upkeep to
	keep it from overgrowth again, and beautification, etc.?
Νο	Why are these new lines not being buried?
No	Wouldn't it be easier to put the 3 rows of towers underground instead or rebuilding them when they will need to be replaced in 80 years and has their been a health assessment on the revamping?
No	Why are all of our gas lines been marked along our corridor? Lives beside the Hydro East Side Corridor.
No	Developers are talking about using the Greenbelt for recreational use - who will be maintaining the vegetation near this for the safety of people who use these amenities?
No	Would it be better to build underground and use the space for something else?
No	What is the burden (financially) for the consumers?

Appendix B5 Notice of Community Walks and Reimaging the Corridor Design Workshops



Etobicoke Greenway Project

Invitation for Community Walks and Workshops



August 2022

In June, Hydro One began a Class Environmental Assessment (Class EA) to rebuild and energize a line that can carry a voltage of 230 kilovolts. This line will help meet the rapidly growing electricity demands of homes, businesses, and public transit initiatives in west and central Toronto. The project is located between Hydro One's Richview Transmission Station and Manby Transmission Station, shown on the reverse map.

Feedback from community members will be used to inform all aspects of the Class EA and project. We are also committed to working closely with the community to create a shared vision for how the hydro corridor could be used once the project has been completed. Our team held open houses in July, and as a next step, we invite you to join upcoming community walks and workshops.

Registration for each event is required, please register by visiting our website HydroOne.com/Etobicoke or emailing Community.Relations@HydroOne.com



Corridor Walk #1

August 15, 2022 6:00 – 7:00 p.m. EST Start Location: Dundas St End Location: Hydro One Corridor & Mattice Ave

Corridor Walk #2

August 15, 2022 7:00 – 8:00 p.m. EST Start Location: Hydro One Corridor & Mattice Ave End Location: Echo Valley Park

Corridor Walk #3

August 17, 2022 6:00 – 7:00 p.m. EST Start Location: Echo Valley Park End Location: Hydro One Corridor & North Heights Rd

Corridor Walk #4

August 17, 2022 7:00 – 8:00 p.m. EST Start Location: Hydro One Corridor & North Heights Rd End Location: Eglinton Ave

Corridor Walk #5

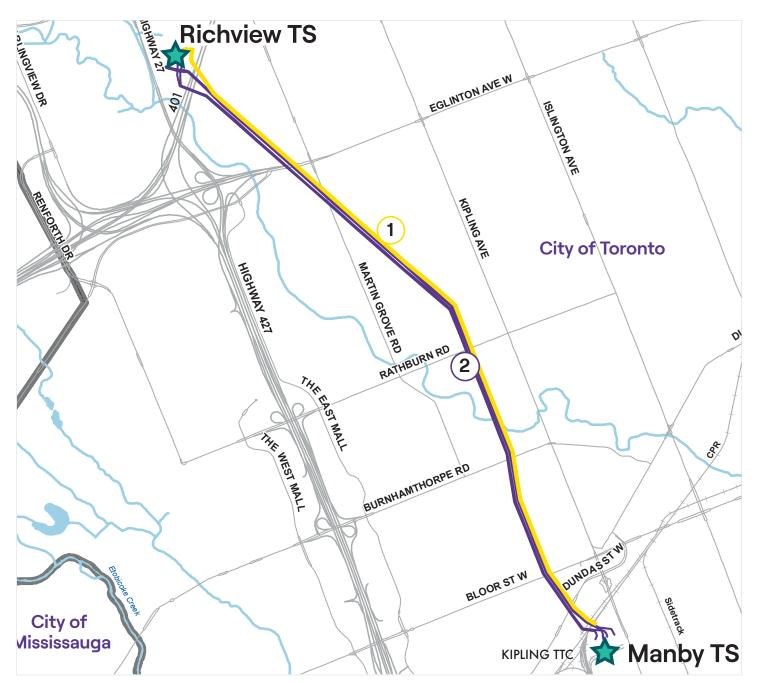
August 17, 2022 6:00 – 7:00 p.m. EST Start Location: Hydro One Corridor & Eglinton Ave End Location: Highway 401

Community workshops will focus on refining community priorities and building a plan for reimagining the corridor.

Re-imagining the Corridor Workshop #1	Re-imagining the Corridor Workshop #2
August 29, 2022	August 29, 2022
2:00 – 4:00 p.m. EST	6:00 – 8:00 p.m. EST
St. Andrew's Presbyterian Church Islington	St. Andrew's Presbyterian Church Islington
3819 Bloor St West	3819 Bloor St West

Note: Corridor walks will occur rain or shine. Please dress and plan accordingly.







We're here to help

If you would like any further information or have any questions, please contact Community Relations at:

416.345.6799



Community.Relations@HydroOne.com

HydroOne.com/Etobicoke

Appendix B6 Community Walks and Reimagining the Corridor Design Workshops Comment Form





COMMENT FORM Etobicoke Greenway Project Community Workshop, August 29, 2pm 2022

Thank you for attending Hydro One's Community Workshop! We value your feedback and comments. Please take a moment to answer a few questions or take this comment form home and send it to us at your convenience.

1. Do you have any comments or questions on the information shared this evening?

2. Do you have any concerns about this project? Do you have any suggestions you'd like to share to help address your concerns?

3. Additional comments or questions:

Please provide your contact information so that we can follow up with you on your comments or questions, and add you to our project contact list for future communications.

Name:

Tel: _____ Email: _____

Please leave your comment form with a project team member or send it to:

Community Relations, Hydro One 483 Bay Street, 6th Floor, South Tower, Toronto, ON M5G 2P5 Tel. 1-877-345-6799; Email: <u>Community.Relations@HydroOne.com</u>

Please be advised that any of your personal information contained on this comment form will become part of the public record files for this project, and may be released, if requested, to any person, unless you state on this form that you do not consent to your personal information becoming part of the public record files and disclosed to any person upon request.

Appendix B7 Community Walks and Reimagining the Corridor Design Workshops Summary



Memo



То:	Renee Pettigrew, Hydro One Networks Inc.		
From:	Karla Kolli, Dillon Consulting Limited Lucia Jara Moreno, Dillon Consulting Limited		
Date:	October 3rd, 2022		
Subject:	Etobicoke Greenway Transmission Line Project		
	Community Walks and Design Workshop		
Our File:	18 -7554		

This memo summarizes five community walks and two design workshops Hydro One conducted as part of the consultation process for the Etobicoke Greenway project. During the community walks and workshops Hydro One also provided an overview of the project and reimagining the corridor, listened to feedback, and responded to questions. Hydro One invited participation in these events via a notice issued directly and through admail to residents, interest groups, elected officials, and Indigenous Communities. The invitation included Hydro One's contact details for community members to provide comments or ask questions.

For the community walks staff from different disciplines were available to listen to feedback, collect input, respond to questions, and discuss any aspect of the project. Additionally, participants had the opportunity to fill out a comment form where any additional comments or concerns were collected. The comment form allowed the attendees to provide contact information for future communication.

The two workshop events focused on providing an overview of project details and gaining an understanding of the community priorities for reimagining the corridor. Hydro One provided a detailed presentation in the design workshop where design principles and technical parameters were introduced. After the presentation attendees were invited to participate in an interactive design exercise. The design leads facilitated this exercise by providing maps of the corridor and allowing participants to discuss two main items: the location of the path and the locations of possible amenities. With the help of the facilitators and the use of the design principles the exercise resulted in a concept plan that was then used for the preliminary 10% design of the reimagining piece of the corridor.

Details on the dates, locations and event attendance for the community walks and workshops are provided in **Table 1**.

Topics shared during both the community walks and the reimagining design workshops included:

- Review plans for the corridor and Class Environmental Assessment (EA) process;
- Review of the project timeline;
- Hydro One's commitment to re-imagine the corridor;
- Design Overview and principles for reimagining the corridor;

- Input from surveys, community open houses, and community walks; and,
- Hydro One's design considerations for paths and amenities.

Hydro One's project team at these events included representatives from forestry, community relations, environment, project delivery, and real estate.

Date and Time	Location	Number of Attendees
	Community Walks	
Walk #1 August 15, 2022 6:00 to 7:00 pm	Starting at Dundas Street to Mattice Avenue	Approximately 15-20
Walk #2 August 15, 2022 7:00 to 8:00 pm	Starting at Mattice Avenue to Echo Valley Park	Approximately 10-15
Walk #3 August 17, 2022 6:00 to 7:00 pm	Starting at Echo Valley Park to North Heights Road	Approximately 12-17
Walk #4 August 17, 2022 7:00 to 8:00pm	Starting at North Heights Road to Eglinton Avenue	Approximately 6-11
Walk #5 August 17, 2022 6:00 to 7:00pm	Starting at Eglinton Avenue to Highway 401	Approximately 5-10
Rei	magining the Corridor Design Work	shop
August 29, 2022 2:00 to 4:00pm	St. Andrew's Presbyterian Church Islington 3819 Bloor St. West	
August 29, 2022 6:00 to 8:00pm	St. Andrew's Presbyterian Church Islington 3819 Bloor St. West	Approximately 27

Table 1: Summary of Community Walks and Design Workshop

Community Walks

Throughout the walks the number of participants varied. Some participants attended all the sections; some chose to only attend the section that was closest to their area of interest. A total of approximately 25-50 individuals participated on each day.

The community shared feedback and asked questions about the subjects noted below:

• Updates on technical details such as: location of towers, temporary roads, and wires;

- Vegetation management questions and concerns; preserving vegetation;
- Existing orchard, and heritage concerns;
- Current uses of the corridor;
- Potential health concerns from re-building the line;
- Property value concerns;
- Construction impacts on surrounding community;
- Suggested use of community gardens and additional amenities (pollinator areas, benches, fences, etc.);
- Material used for path; and,
- Road safety concerns such as the Burnhamthorpe crossing.

During the five community walks comment forms were provided to the attendees. **Table 2 and 3** shows the public's input provided in the comment forms. There was a total of 44 comment forms received. Out of the 44, 30 comment forms noted support for the Etobicoke Greenway becoming publicly accessible, 7 noted they "somewhat" supported it, 5 do not support this, and 2 comment forms did not answer the question (was left blank).

All community members that requested additional information have been added to the main contact list, and additional information has been shared via e-mail and phone calls. It was also encouraged that participants that have further questions can get in contact with the Project Team directly, at <u>community.relations@hydroone.com</u> or 1-877-345-6799.

Design Workshops

There was a total of 27 participants who joined the two reimagining the corridor design workshops. Attendees participated in two workshops where the design team presented a slide deck introducing the specific design principles and technical parameters used in the reimagining piece of the project. The design team walked the participants through the design process and led participants through an interactive activity where, through the use of maps, they were able to provide their input on the location of the path/amenities. All feedback was noted on the maps and noted by the team and will be used for the preliminary design of the path.

Overall Summary

Community Walk #1 and #2 Date: August 15, 2022 Total Number Attendees: ~25-35

Table 2 summarizes the input provided by the public throughout dialogue, during the first day of community walks. It should be noted that the information in this table represents feedback and suggestions from participants and does not consider feasibility, technical, operational, or safety considerations for inclusion within the transmission corridor. The subjects discussed were classified into five main categories:

- Category 1: Current use/Existing conditions of corridor
- Category 2: Reimagining the Corridor
- Category 3: Health and Safety
- Category 4: Construction/Engineering
- Category 5: General Concerns

Table 2: Summary of Feedback – August 15th Community Walks

Segment and Main Subject	Main Themes	General
-	Main Themes Current use of corridor (Segment 1)	Residents shared the current uses of the corridor on the first segment: Dog walking Biking Walking to get to Mimico Creek area Used as connection to TTC Golfing Nature photography Nature watching Winter walking
		 Current uses of segment 2 and 3: Cross country skiing Off-leash dog walking Community gardens Current uses of segment 4 and 5
		 Yoga Picnics Walking Tobogganing Connection to existing path
		Resident noted that in this particular segment (segment 5) there is a historical plaque and there are 3-4 heritage trees, making it a significant place. He noted this area used to be a nut farm, as well as an orchard. There used to be a farmhouse and the foundation is likely still there.
		Residents also noted some current concerns with the corridoDark and scary at night
		 Not accessible for people with mobility issues

Segment and Main Subject	Main Themes	General
		No maintenance - no mowing
		Hydro One took note of both the current uses and the concerns. The design team will make sure to take both of these items into consideration when progressing with the reimagining work.
Category 2: Reimagining the Corridor	Residents feedback on reimagining the corridor Research on	 Residents shared how they would like to use the area (gener comments from all segments), and what they would like to see: Nature walls to block wires (living walls) Walking
	similar case studies	 Naturalization – keeping the path as natural as possible Benches
	Budget for amenities	 Community Gardens Tennis courts/other type of courts Fitness stations Path that connects streets No littering – garbage cans Allotment gardens Bike paths (although concern with road crossing). Many residents expressed a strong preference towards a having two separate paths: one for pedestrians and another one for cyclists
		Participants asked if there has been research of similar case studies in Europe. The design team has not looked at similar examples in Europe. Team noted winter is a big consideratio as well as local habitat that are native in the area and workin closely with the Toronto Region Conservation Authority (TRCA). Resident also showed interest in seeing something similar to the Scarborough Meadoway – Design team will tak this into consideration.
		Participants asked what the percentage of the budget is for amenities. Design team confirmed this has not been determined yet.
Category 3: Health and Safety	Electromagnetic Fields (EMFs)	Residents expressed concerns towards EMFs. Some inquired about any health impact studies. These concerns were addressed by the community relations team. The team noted that Hydro One looks to <u>Health Canada</u> , the <u>World Health</u> Organization and the International Commission on Non-

Segment and Main Subject	Main Themes	General
		Ionizing Radiation Protection, for guidance on EMF and our
		approach. Based on global studies which have and continue t
		be regularly monitored, Health Canada and the World Health
		Organization indicate that members of the public do not nee
		to take precautions to protect from fields produced by
		extremely low frequencies such as transmission lines
		All comments and concerns were noted and will be further
		addresses via email/phone as requested.
Category 4: Construction/Engin eering	Number and location of towers Underground transmission lines Possible outages	During the first community walk resident inquired about the number of towers and their placement in this particular location. Hydro One confirmed there would be only one set o towers. The tower locations are still not fully determined but the engineering team goal is to place them as close to the exiting ones, as possible.
	rossible outages	Residents brought up the possibility of burying the lines rath
	Future	than having them above ground. Hydro One explained why
	developments	this is not a possibility, and noted a number of consideration
	Engineering	• Cost
	questions regards	Disturbances
	voltage	Exiting live lines
	Vegetation	Technical challenges
	management	Resident asked if the proposed project could cause outages.
	Access roads for construction	Hydro One noted no outages are expected and any upgrades that Hydro One does will improve reliability.
	Age of towers	Resident brought up challenges with a development happening on Auckland road (Condo Tower). Hydro One acknowledged the development and noted there is a possibl- widening of Auckland road but Hydro One has not received any confirmation yet. Residents asked if the proposed project and its reimagining piece will stop these types of developme project. Hydro One noted these developments will be considered but the team cannot confirm if the project will stop any development.
		Resident inquired about other greenway project and what type of amenities these have. Hydro One talked about the

Segment and Main Subject	Main Themes	General
-		Scarborough Meadoway and noted that the amenities are project dependant and vary on partnership agreements.
		Residents inquired about the voltage of the new tower. Hydr One shared that the capacity of the new towers will be 230 kV, the same voltage the currently flows through the corrido
		Participants asked what kind of trees will be removed as part of the vegetation management plan. Hydro One noted this is still to be determined. and that the team is committed to preserve vegetation, and they are exploring various options. The team will make sure to keep the residents and the public posted as the plan progresses.
		Participants asked if the access roads needed for constructio will become permanent. They mentioned Mervyn avenue wa not a road and then became permanent. Hydro One noted that part of the process is remediation and they do not plan on leaving any granular access roads. Construction details are still to be determined.
		Residents inquired about the age of the current unenergized towers - Hydro One confirmed the towers were built in 1948 Residents asked why these towers stopped being used. Hydr One noted at the time this decision was made there was very little demand and the use of these was not justified. There were also questions about the risk of lightening striking the transmission line. Hydro One confirmed the risk is very low. The use of shieldwires prevent this from happening.
Category 5: General Concerns	Property value impact	Multiple residents shared their concern on how the propose project will affect the value of their property.
	Garbage concerns	Residents expressed concerned about littering in the corrido once it is open to the public. No garbage is found in the area at the moment and they would like to keep it this way. Hydro One noted this, and the design team will flag this concern an consider the placement of garbage cans.

Community Walk #3, #4 and #5 Date: August 17, 2022 Total Number Attendees: ~25-35

Table 3 summarizes the input provided by the public throughout dialogue, during the second day of community walks. It should be noted that the information in this table represents feedback and

suggestions from participants and does not consider feasibility, technical, operational, or safety considerations for inclusion within the transmission corridor. The subjects discussed were classified into four main categories:

- Category 1: Current use/Existing conditions of corridor
- Category 2: Reimagining the Corridor
- Category 3: Health and Safety
- Category 4: Construction/Engineering
- Category 5: Project Concerns

Segment and	Main Themes	General
Main Subject		
Category 1: Current use/Existing conditions of corridor	Ownership of land Past land uses	Resident asked who owns the land where the corridor is located. Hydro One confirmed it is owned by the province and there are areas that are under Bill 58 lands.
		Residents shared the current uses of the corridor on this segment (segment 6):
		 Walking Mowing- there is no maintenance of the corridor at the moment Golfing Snow shoeing Cross country skiing Bird watching Admiring trees and picking berries Off-leash dog walking Segment 7 (North Heights road) – resident noted this area used to be an apple orchard. Original trees want to
		be kept by residents.
Category 2: Reimagining the Corridor	Residents feedback on reimagining the corridor	Residents shared how they would like to use the area (general comments from all segments), and what they would like to see:
		 Coverage of tower foundations with shrubs Residents want to keep as many maple trees as possible Keep the corridor the way it is – no garbage Some residents noted they do not want more people on the path Water patches as there is little to no access to parks in this area

Table 3: Summary of Feedback – August 17th Community Walks

Segment and Main Subject	Main Themes	General
, ,		Connection to Kipling station
		 A path that is accessible to those with strollers
		Participants asked what "restoration" meant. Design team noted restoration is to bring the area back to a sustainable, natural state.
Category 3: Health and Safety	Electromagnetic Fields (EMFs)	Numerous residents expressed concerns towards EMF The team noted that Hydro One looks to <u>Health Canad</u> the <u>World Health Organization</u> and the <u>International</u> <u>Commission on Non-Ionizing Radiation Protection</u> , for guidance on EMF and our approach. Based on global studies which have and continue to be regularly monitored, Health Canada and the World Health Organization indicate that members of the public do not need to take precautions to protect from fields produced by extremely low frequencies such as transmission lines. All comments and concerns were noted and will be further addresses via email/phone a requested.
Category 4: Construction/ Engineering	Need of new towers Engineering questions regards voltage	Residents asked why there is now a need to replace th old towers that are not being utilized. Hydro One note there is a current increase demand for energy noted b the IESO.
	Underground transmission lines Protecting trees	Residents inquired about the voltage of the new tower Hydro One noted the new towers will rank in the middle voltage range. The total capacity of the new towers will be 230 kV. Participants asked if there were to be a need to increase the voltage how would it be done. Hydro One noted this is very unlikely.
		Residents brought up the possibility of burying the line rather than having them above ground. Hydro One explained why this is not a possibility, and noted a number of considerations:
		 Cost Disturbances Exiting live lines Technical challenges
		Residents stressed the importance of protecting the existing trees in the corridor. Hydro One noted this is

Segment and Main Subject	Main Themes	General
		still to be determined. The team committed to preserve vegetation, and they are exploring various options. The team will make sure to keep the residents and the public posted as the plan progresses.
Category 5: General Concerns	Property value impact	Multiple residents shared their concern on how the proposed project will affect the value of their property.
	Climate change adaptability	Residents noted the value of this green space in the community as it is not disturbed or interrupted by cyclists. They are concerned this is going to change. They also inquired about the type of trees used in the corridor, more specifically, if the type of trees are adequate in the long term (if these are suited to the climate that we are coming). Hydro One acknowledges the value of the space and confirmed that the restoration piece will take into consideration climate change.

Reimagining the corridor design Workshops (feedback include both workshops) Date: August 29, 2022 Total Number Attendees: 27

Table 4 summarizes the input provided by the public throughout dialogue during the interactive portion of the design workshops. Attendees participated in an activity that consisted of going through each segment of the corridor (divided into 18 segments) and discuss path location, amenities, location concerns, existing land use, etc. The table is organized by the segments provided on the maps.

It should be noted that the information in this table represents feedback and suggestions from participants and does not consider feasibility, technical, operational, or safety considerations for inclusion within the transmission corridor.

Segment	Questions/Comment	Response by Hydro One	
Segment 1	Question - Has a bike trail been	Hydro One noted a bike trail was being	
	considered for this segment?	considered for this area.	
	Comment: Developer on Jopling		
	noted that cyclists would be	Hydro One noted they will investigate this section being Hydro One property.	
	directed into the corridor (from the	this section being rivero one property.	
	West End). This will be a continued		
	conversation – Councilor has		
	brought this up already to push for		
	bike lanes. Residents noted this is a		
	crucial part of the corridor as it is		
	the entrance of the greenway.		
Segment 2	Question: Why is the path	Hydro One noted it is preferred to locate	
	straight? Is there a reason for this?	the path between transmission lines.	
	Comment: residents noted there	Hydro One took note of the comment	
	are a lot of dogs in this area –	and feedback provided in regard to the	
	suggested perhaps a fenced dog	presence of dogs and want for dog parks	
	area/or informal mowed dog area.		
Segment 3	Comment: Resident suggested	Hydro One took note of the comment	
	formalizing Tyre Ave. path.	and feedback provided in regard to Tyre	
	Comment : due to the presence of	Ave. and the want for mowed fields.	
	schools in this area it was		
	suggested to have mowed fields.		
Segment 4	Question: what triggers the	Hydro One explained that the field at the	
	deviation close to Mattice?	north is acting as a buffer. The reason	
		why the fields are located here is the	
	Questions: will there be	beneficial topography found in this area	
	consultation with the neighbors in this area where the field is being	Hudro One confirmed there will be	
	considered?	Hydro One confirmed there will be consultation with the residents in this	
		area. Facilitator noted there will be no	
		curb cuts.	
Segment 5	Question: is there a plan to put a	Hydro One is currently having discussion	
	crosswalk here? (Burnhamthorpe)	with the City of Toronto and this will be	
		noted as a request from the community.	
Segment 6	Comment : Resident noted the	Hydro One took note of the bridge	
	bridge in this segment is not safe for children.	comment and will take it into	
		consideration.	

Segment	Questions/Comment	Response by Hydro One Hydro One explained TRCA has a lot of involvement in this area, climate change is being considered regarding vegetation	
	Question: how do you differentiate invasive vs. native species, considering climate change?		
Question : will there be lighting at all on the trail?		Hydro One confirmed no lighting will be provided on the path.	
	Comment : on the northwest area, there are trees going under the lines, these trees want to be kept by the community as they provide privacy.	Hydro One took note of the trees mentioned. Facilitator explained Hydro One does have a list of compatible and incompatible list of vegetation. Vegetation	
	Comment : there are flooding issues in this area	Hydro One took note of the flooding comment and will assess the issue with its engineering team.	
Segment 7	Comment: concerns expressed by resident regarding the placement	Hydro One took note of this concern and will consider it in the design process.	
	of benches. If benches are placed	Facilitator explained that existing paths	
	here, it motivates young people to hang out and drink.	are quite close to residents, and it is preferred to have them close to the	
	-	middle of the field.	
	Comment : resident noted he prefers existing path.		
Segment 8	No comments	No comments	
Segment 9	No comments	No comments	
Segment 10	Comment : residents noted these paths are lightly used today on	Comment noted by the design team.	
	both sides by locals.	Hydro One took note of the feedback. Motorized bikes are a concern and this	
	Comment: Consider more	will be taken into consideration	
	substantial bollards and fencing to stop motorized access, vehicles are	throughout the design process.	
	getting in now.	Monorph field noted by design to an	
Segment 11	Comment : this field is a monarch field- please do not disturb.	Monarch field noted by design team.	
	Question: could the path be	Hydro One explained the material of the path has not been determined. Team	
	paved? And if so, who would	confirmed the Meadoway project is being	
	shovel it?	taken into consideration. Budget has not	
		been set for the reimagining of the	

Segment	Questions/Comment	Response by Hydro One		
	Question : why are we not taking lessons from Meadoway?	corridor. Team confirmed they are in ar early stage.		
	Question : has budget been set for reimagining, is there a pipedream?	Safety concerns and feedback regarding trees was noted by design team.		
	Comment : concern that at night people will drive in or walk in - homeless people.			
	Comment : apple trees attract lots of animals, the community gardens will attract more; request for no more fruit trees.			
	Comment : request to move around trees where possible.			
Segment 12	Comment : Direct people away from school rather than between school and fields. Maybe two paths, one for kids and one for adults.	Hydro One noted this feedback on the map.		
Segment 13	Question : resident asked if there are going to be crosswalks.	Hydro One explained team is currently having discussions with the City of Toronto. The city will ultimately decide this.		
Segment 14	Comment : please consider dog parks	Hydro One noted this is a consideration. However, team need to take into consideration the location as dog parks could disturb other residents living close by.		
Segment 15	Question : Will there be winter maintenance?	Hydro One noted that the maintenance of the path is still to be determined.		
	Comment : concern for pedestrian and cycling intersections. Safety hazard when bikers pass by pedestrians in high velocities.	Hydro One took note of the safety concern and will consider it in the design		
Segment 16	Question: how wide is the path? Question: why don't you just look at individual segments – keep it more local	Hydro One noted the width of the path has not been determined yet but will loo to existing design standards for multi-us paths.		
		Hydro One took note of feedback and noted dog activity on the map.		

Segment	Questions/Comment	Response by Hydro One	
	Comment : dog activity here. The more natural the better.		
Segment 17	No comments	No comments	
Segment 18	Comment : Coyote hub noted by resident	Hydro One took note of feedback.	

Appendix B8 September 2022 Postcard and Community Open House #2 Invitation

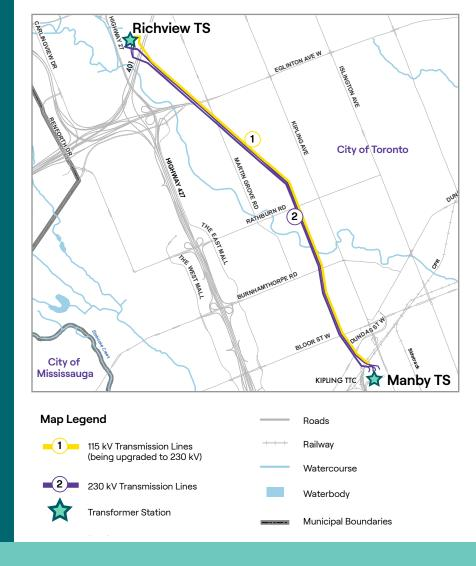




Etobicoke Greenway

Project details

In June 2022, Hydro One initiated a Class Environmental Assessment to rebuild and energize a transmission line to help meet growing demand from homes, businesses, and public transit initiatives. This line is located on the east side of an existing corridor between the Richview Transformer Station (TS), located near Highway 401 and 27, and the Manby TS located near Kipling Transit Station.



Working in your community

As a key part of this project, we are working closely with the community to create a shared vision for how the corridor could be used once the project has been completed. In July and August, our team held open houses, corridor walks and workshops to share project details, meet with community members, understand community priorities, and respond to questions. Our team will host additional engagements in fall 2022, and as soon as details are finalized, we will provide an update.

Get involved

Your feedback is important and will shape all aspects of the project. To share your input or ask questions please contact Hydro One or visit our website to learn more:



1.877.345.6799

Community.Relations@HydroOne.com

HydroOne.com/Etobicoke



Etobicoke Greenway Project Upcoming Community Open Houses

November 2022

To ensure energy is available when and where it's needed, Hydro One initiated a Class Environmental Assessment (Class EA) in June 2022 to rebuild and energize a transmission line in Etobicoke to carry 230 kilovolts. This line is located on the east side of an existing hydro corridor that extends between the Richview and Manby Transformer Stations, as shown on the reverse map.

This project was identified in the Toronto Integrated Regional Resource Plan, led by the Independent Electricity System Operator, to help meet the rapidly growing electricity demands of homes, businesses, and public transit initiatives in the City of Toronto.

Your Input Matters

Over the last several months our team has focused on collecting feedback from residents, interest groups, elected officials, indigenous communities and completing field and technical studies to shape all aspects of the project.

We invite you to join our upcoming Community Open Houses to receive an update on the project, including: the Class EA process, proposed line design, construction activities, potential project impacts and proposed mitigations. We are also excited to present a preliminary concept of the shared vision for reimagining the corridor to be enjoyed by the community once the project has been completed.

Planning Process

Planning for this project is following the "Class Environmental Assessment for Minor Transmission Facilities" (Class EA, 2022), in accordance with the *Ontario Environmental Assessment Act*. This planning process applies to transmission infrastructure projects that are carried out routinely and have predictable environmental effects that can be readily managed.

Following completion of the Class EA, approval from the Ontario Energy Board under Section 92 (Leave to Construct) of the *Ontario Energy Board Act* will be required. The in-service date for this project is anticipated for 2026.

To learn more, please visit our website HydroOne.com/Etobicoke

All personal information included in your request – such as name, address, telephone number and property location – is collected, under the authority of section 30 of the *Environmental Assessment Act* and is collected and maintained for the purpose of creating a record that is available to the general public. As this information is collected for the purpose of a public record, the protection of personal information provided in the *Freedom of Information and Protection of Privacy Act* (FIPPA) does not apply (s.37). Personal information you submit will become part of the available public record unless you request that your personal information.



Etobicoke Greenway Project

Community Open Houses

Registration for upcoming meetings is encouraged, please visit **HydroOne.com/Etobicoke**.

Community Open House #1

November 16, 2022 1:00 – 3:00 p.m. EST St. Andrew's Presbyterian Church Islington 3819 Bloor Street West

Community Open House #2

November 17, 2022 5:30 – 7:30 p.m. EST St. Andrew's Presbyterian Church Islington 3819 Bloor Street West

Online Open House

View the interactive online open house featuring information boards. Visit **GreenwayVirtualRoom.com** starting November 16, 2022

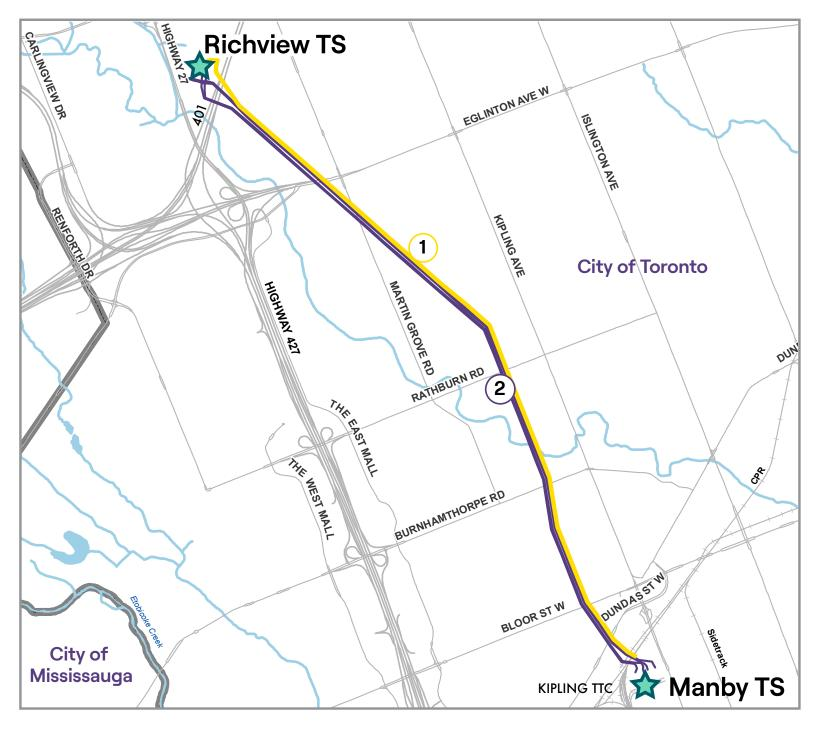
We're here to help

If you would like any further information or have any questions, please contact Community Relations at:





HydroOne.com/Etobicoke



Map Legend	Roads	
115 kV Transmission Lines (being upgraded to 230 kV)	++++	Railway
		Watercourse
230 kV Transmission Lines		Waterbody
Transformer Station		Municipal Boundaries

Appendix B9 Community Open House #2 Information Panels





Welcome

Etobicoke Greenway Project Community Open House #2

We are here to provide an update on:

- What's involved in rebuilding and energizing the line
- Feedback and input on what we've heard to date
- Our commitment to reimagine the corridor
- The Class Environmental Assessment process

Your input has played a vital role in shaping the project to date, and we will continue to listen and collect feedback.



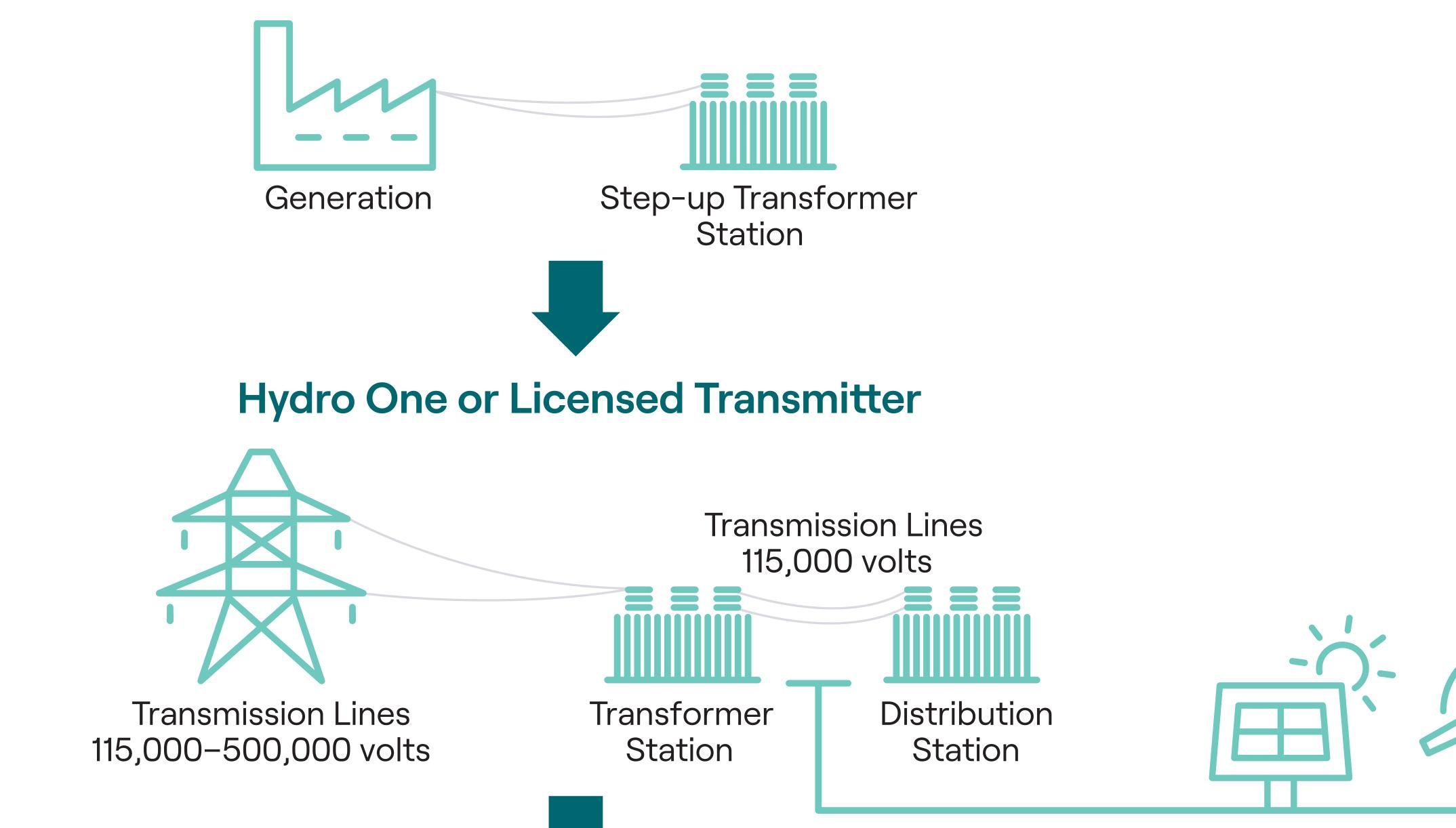




We keep the lights on

We energize life for people and communities, helping Ontarians live a better and brighter future. We distribute power to Toronto Hydro to help keep the lights on for homes and businesses in your community.

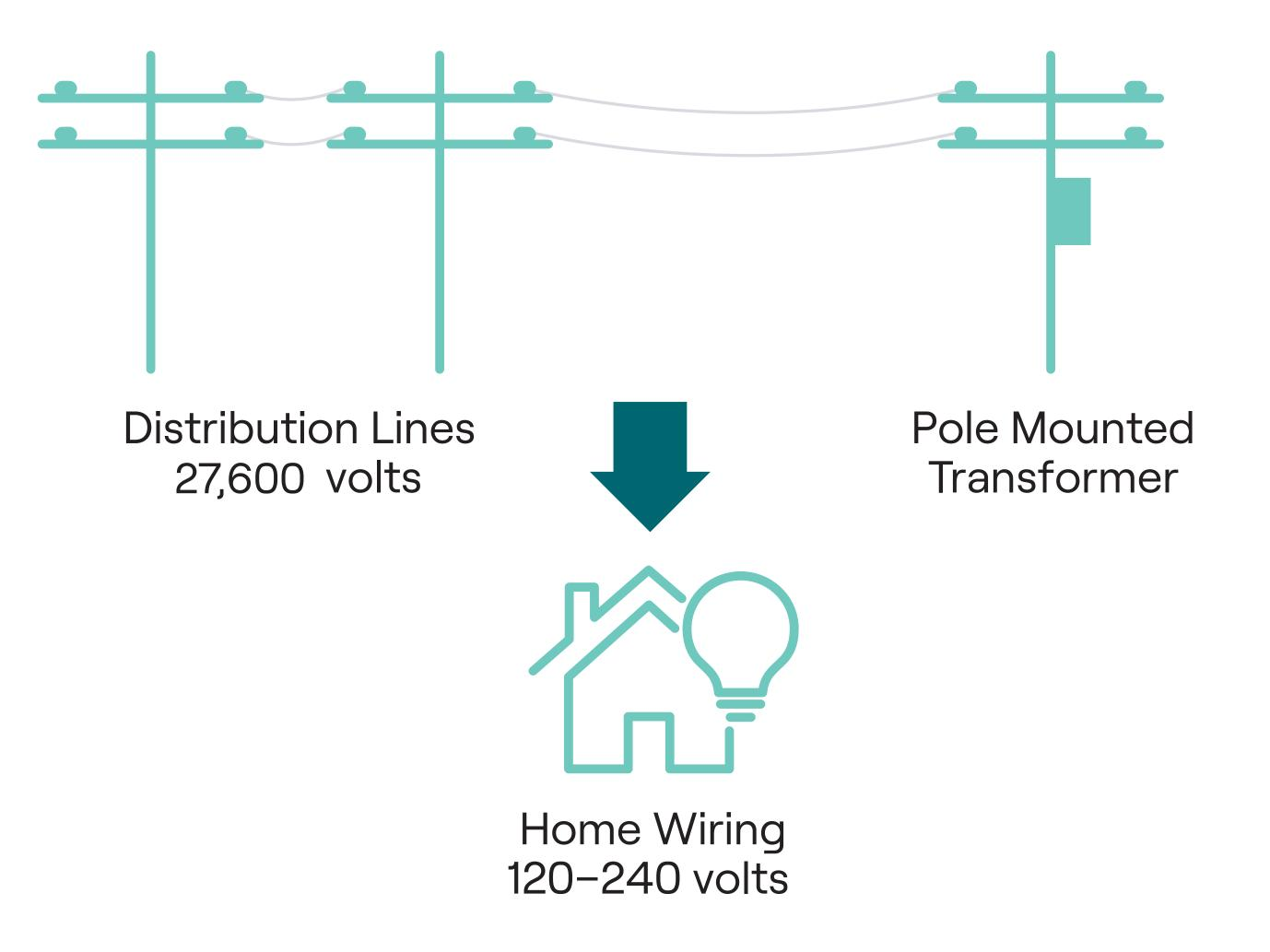
Ontario Power Generation and Private Generation Companies



Renewable Generation



Toronto Hydro







Local energy partners

Building infrastructure to meet the energy needs of today and tomorrow involves a number of partners, including:



The Independent Electricity System Operator (IESO) oversees planning to ensure electricity



TORONTO HYDRO®

needs are met both now and in the future.

Builds, owns, operates and maintains transmission and distribution electricity facilities across Ontario.

Builds, owns, operates and maintains its distribution electricity facilities within the City of Toronto.



Ministry of the Environment, Conservation and Parks



Legislative authority for environmental assessments in Ontario.

Regulates the electricity market in Ontario, including electricity rates.





Project details

To ensure energy is available when and where it's needed, Hydro One is proposing to rebuild an existing 115 kilovolt (kV) transmission line into a 230 kV line between the Richview and Manby Transformer Stations.

This 6.5 km hydro corridor is a critical electricity highway serving west and central Toronto, and currently includes two 230 kV lines that are energized and one 115 kV line that is non-energized.

This project was identified in the Toronto Integrated Regional Resource Plan, led by the Independent Electricity System Operator with input from Toronto Hydro and Hydro One, to support economic growth, transit initiatives and electrification.

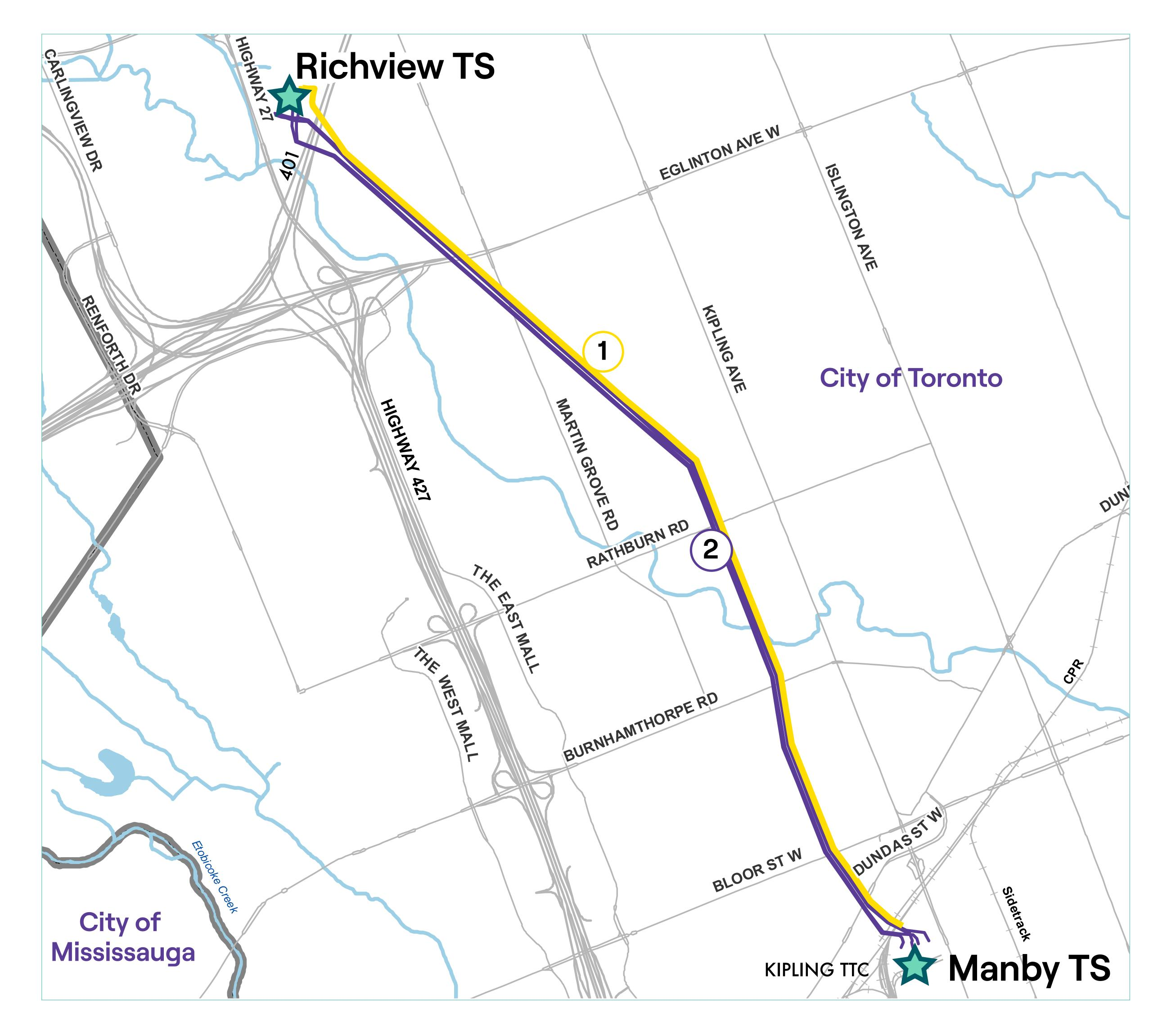
In June 2022 we began the Class Environmental Assessment process and expect the line will be energized in 2026.







Etobicoke Greenway Corridor



Map Legend







What is a Class **Environmental Assessment?**

This project is subject to the Class Environmental Assessment (Class EA) for Minor Transmission Facilities (Hydro One, 2022), in accordance with the Ontario

Environmental Assessment Act. This process ensures that transmission projects that have a predictable range of effects are planned and carried out in an environmentally acceptable manner.

As part of the Class EA process, all project planning will be shaped by:



Engagement with government agencies, residents, interest groups, elected officials and Indigenous communities



Collection of natural and socio-economic data



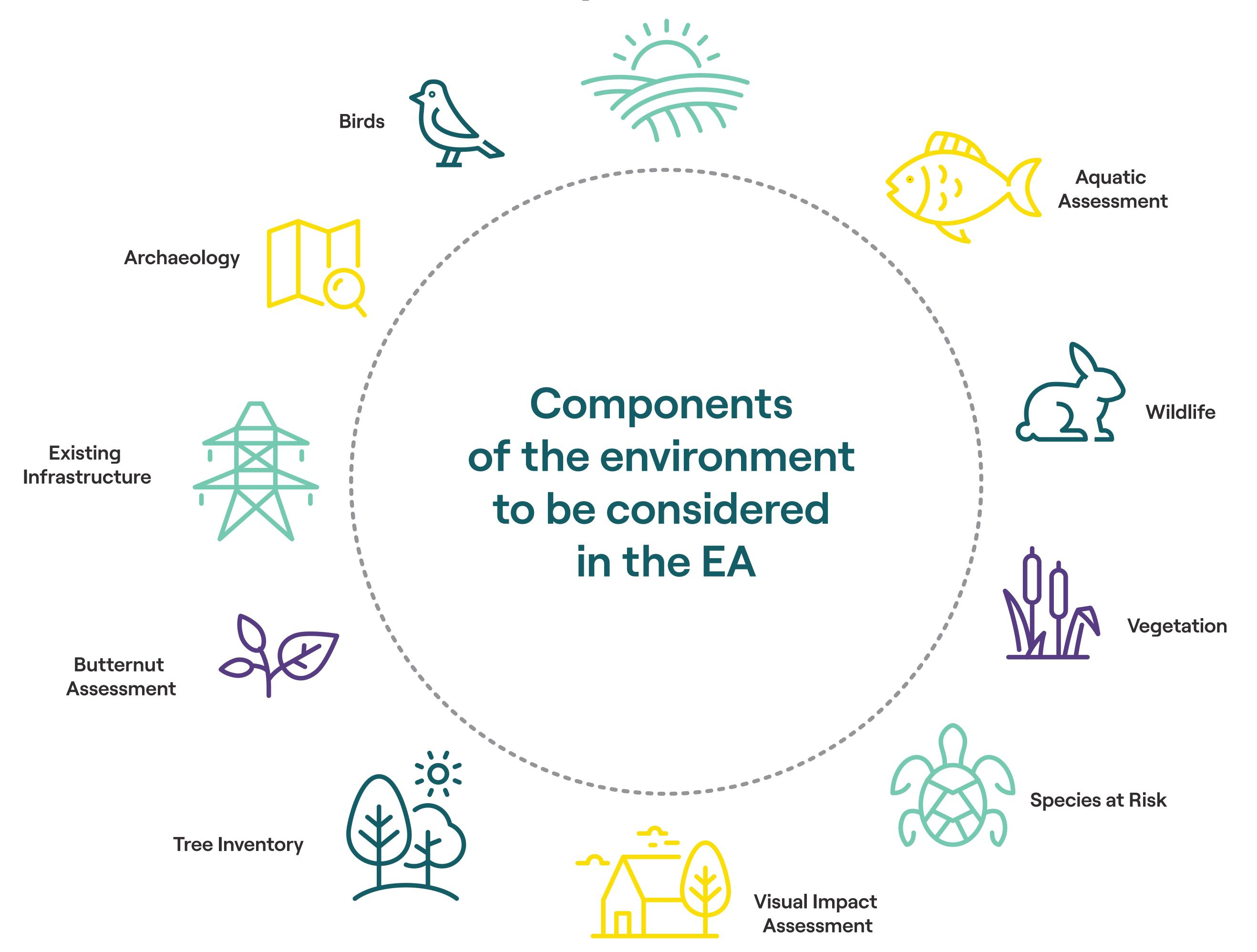
Hydro One's Class EA is available at: HydroOne.com/ClassEA





Environmental considerations and studies

Ecological Land Classification



Hydro One's Class EA is available at: HydroOne.com/ClassEA





Project milestones

June 2022 Notice Of Commencement

July 2022

Community Open House Series #1

August 2022

Corridor Walks, Community Workshops & Ongoing One-On-One Meetings

November 2022 Community Open House Series #2

Early 2023

Draft Environmental Study Report Release for Public Review and Comment

May 2023

Final Environmental Study Report Submission

2023

OEB Section 92: Leave to Construct Approval Submitted

2023

Community Open House Series #3

2024

Construction Begins


2026

Line Energized





Community outreach to date



4 Notices

to ~10k addresses

2 Open Houses with ~70



Engaged

local Conservation

participants

Authority, elected officials and key stakeholders




Heard and interacted with more than 275 community members



2 Community Workshops with ~40 participants



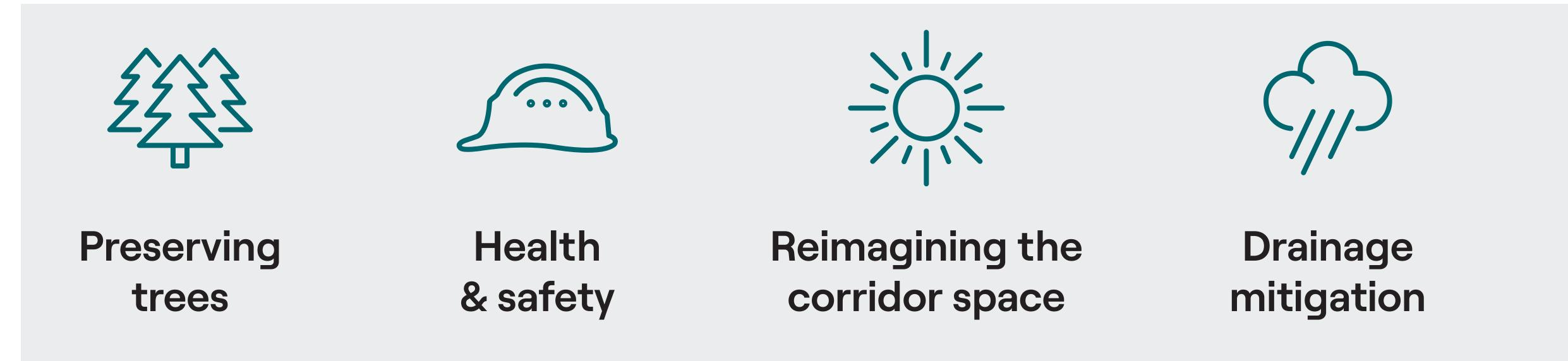
1 Virtual Meeting with ~1.1k participants



5 Community Walks

with ~100 participants

Key areas of feedback:







Environmental mitigation measures

Based on community feedback, we are considering several mitigation measures for the project, including:


- Utilizing several unique measures to help preserve trees and vegetation
- Developing a shared vision to reimagine the corridor
- Planning enhanced corridor restoration in regulated areas
- Applying erosion and sediment controls, where required
- Employing dust control measures during construction
- Installing measures to help divert stormwater run-off, where applicable
- Completed health and safety modelling








Construction activities to remove the line



Remove vegetation and required structures or objects to establish




construction areas






Install temporary gravel construction areas at each tower and at six locations for wire installation equipment



Install temporary wood poles near existing towers and over dense vegetation for construction activities



Remove existing tower structures





Construction activities to rebuild the line




Install tower foundations to support new tower

structures






Trim vegetation, with minimal removals, to install wires



Install new transmission towers and wires that can carry a voltage of 230 kV

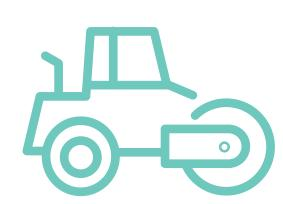


Make upgrades within the stations to connect





Prepare the line for energizing by trimming or removing additional vegetation



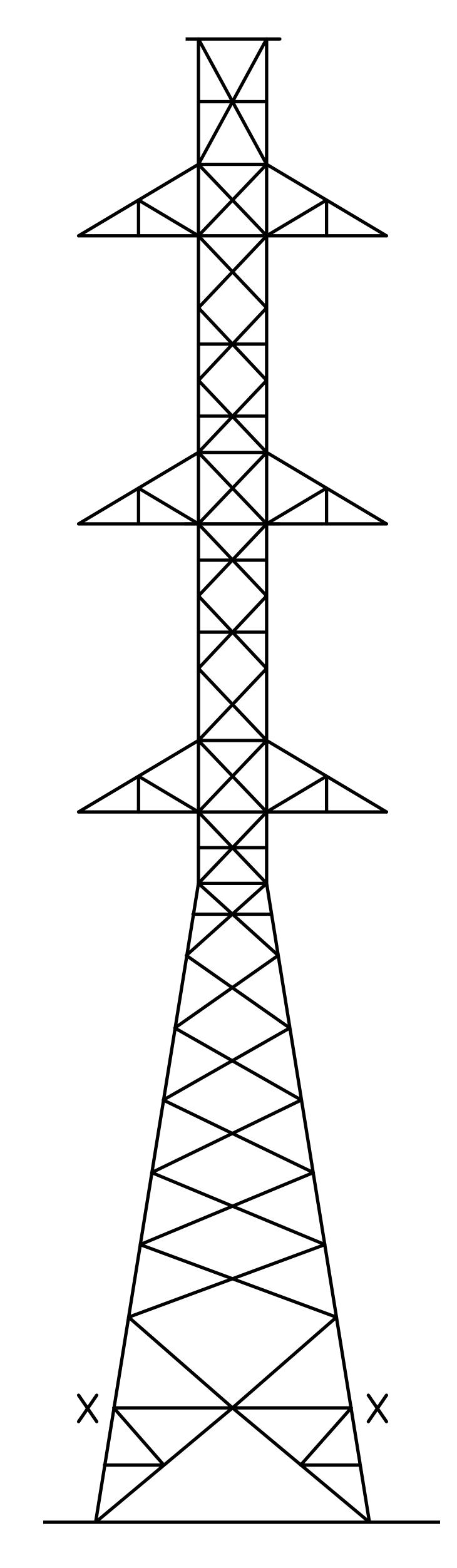
Remove temporary access roads and restore work areas





Tower details

Over the last months, our team has refined our proposed tower design. To support the new 230 kV line, the new towers will be:



- Constructed within a few meters of existing locations
- Slightly taller or similar in height to those on the west side of the corridor
 - Generally, range in height from 135 ft and 160 ft
- Similar in footprint to the lattice structures on the west side of the corridor
- More compact design with narrower

arms than the west side of the corridor

To help preserve dense vegetation and mature trees in and near Echo Valley Park, we are proposing to install four taller towers, up to 180 ft.

Proposed Towers





Preserving vegetation

For this project, we will be utilizing a number of unique measures to help preserve vegetation throughout each stage:

Typical	Etobicoke Greenway
Approach	Project

<section-header></section-header>	Remove all vegetation under and near the power lines for access.	 Use aerial construction methods. Strategically place temporary access roads to avoid vegetation. Install wood poles near dense vegetation to support installing the new wires.
Tower Design	Use standard design and height.	 Use towers with narrower arms. Build taller towers to preserve dense and



mature vegetation in and near Echo Valley Park.

Future Maintenance

Remove all vegetation that would pose a risk to the electrical system.

 Complete annual assessment of tree health and growth, and maintain as required.



Through these measures, it is anticipated that 2/3 of the trees will be saved.





Upcoming vegetation work

To prepare for construction and energizing the line, vegetation trimming and removal will be completed in three stages:



Stage 1: Preparing for construction

Remove vegetation at and near tower bases and construction areas.

Stage 2: Stringing the line

Selectively trim and in limited instances remove vegetation under and near the power lines.

Stage 3: Energizing the line

Selectively trim and in limited instances remove vegetation on the edge of the corridor.

Future maintenance work

Once the line is energized, crews will return annually to perform routine maintenance to ensure trees and vegetation remain within a safe distance from the power lines.





Reimagining the corridor

Hydro One is committed to investing in the corridor so it can be enjoyed by the community once the project is complete.

We have developed a preliminary design concept that balances public input with Hydro One's technical and safety

considerations.

The concept features 4.5 km of trails with meadows, pollinator plantings, trail amenities and five frequently mown spaces for recreational activities within the 70-hectare greenspace.







Reimagining the corridor – what we heard

Through open houses, community walks and workshops we heard:

- The corridor is currently used for walking, running, dog walking, birdwatching and recreational enjoyment
- There is strong interest in making the corridor publicly accessible
- There is support for a design that includes trails, open spaces and other amenities

The key considerations we heard include:

- Locating the trail in the middle of the corridor and not near adjacent properties
- Placing amenities and activities near roads
- Planting pollinators to provide more privacy
- Garbage pick-up and long-term maintenance should be considered





Reimagining the corridor – proposed greenway features

Path

• A 3 m wide path will be

located along 4.5 km of the corridor

 The path will be located between the 230 kV lines on the west side of the corridor

Naturalized Meadows

- Open meadows will be located along the path





to encourage a more naturalized landscape through seeding with a native species "meadow mix" to enhance biodiversity and habitat

 Naturalized meadows feature low-maintenance species including native grasses, wildflowers





Reimagining the corridor – proposed greenway features

Meadow Rooms and Buffers

Five 'meadow rooms' consisting of frequently mown areas

that encourage a variety of recreational uses - from dog areas to casual sports - will be located along the path

 Mown buffers are frequently mown strips located beside trails and at the perimeter next to adjacent properties







Reimagining the corridor – proposed greenway features

Pollinator Planting

• Two areas near Mimico Creek will be planted with native

wildflowers and pollinator plants

- Pollinators will also be planted under tower bases next to paths
- Pollinator plantings attract insects and animals that are fundamental to pollination

Amenities

- Trail markers and signage will be located at segment thresholds
- Seating and garbage cans will be located primarily at road crossings and meadow rooms







Health & safety in the corridor

Hydro One has a dedicated team that regularly monitors global studies around electric and magnetic fields (EMF) and ensures that our infrastructure is built and maintained following best

practices and industry standards. We look to Health Canada, the World Health Organization and the International Commission on Non-Ionizing Radiation Protection, for guidance on EMF and our approach.

Based on global studies which have and continue to be regularly monitored, Health Canada and the World Health Organization indicate that members of the public do not need to take precautions to protect from fields produced by extremely low frequencies such as transmission lines.

Hydro One has completed modeling which confirmed that once the line is energized the fields produced will remain within a safe level.





Next steps




Continue to listen to community feedback and answer questions.



Prepare a draft Environmental Study Report which will be shared for a review and comment period.





Continue to plan for the design and construction for rebuilding the line and reimagining the corridor.







Thank you for coming

Please fill out a comment form before you leave, or send us your comments afterward.

Join our project contact list to receive important updates.





Community.Relations@HydroOne.com

www.HydroOne.com/Etobicoke

Follow us

HydroOneOfficial



@HydroOne





Welcome

Virtual Community Open House #2

Etobicoke Greenway Project

We are here to provide an update on:



What's involved in rebuilding and energizing the line



Feedback and input on what we've heard to date



Our commitment to reimagine the corridor



The Class Environmental Assessment process





We keep the lights on

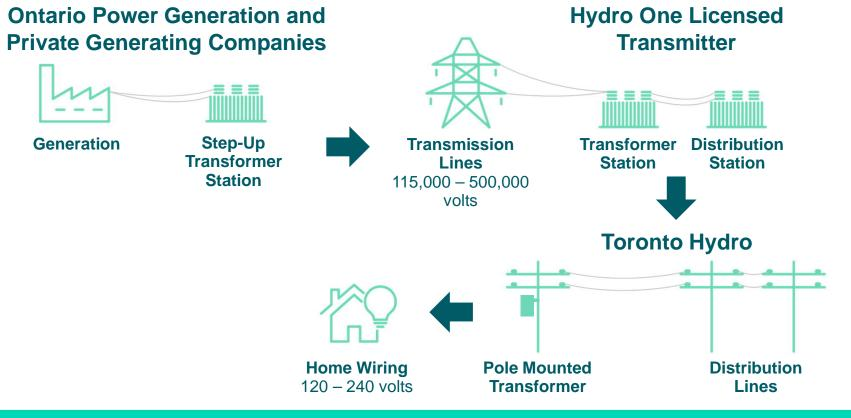


Local energy partners



We keep the lights on

We energize life for people and communities, helping Ontarians live a better and brighter future. We distribute power to Toronto Hydro to help keep the lights on for homes and businesses in your community.





Local energy partners

Building infrastructure to meet the energy needs of today and tomorrow involves a number of partners, including:



The Independent Electricity System Operator (IESO) oversees planning to ensure electricity needs are met both now and in the future.



Legislative authority for environmental assessments in Ontario.



Builds, owns, operates and maintains transmission and distribution electricity facilities across Ontario.



Builds, owns, operates and maintains its distribution electricity facilities within the City of Toronto.



Regulates the electricity market in Ontario, including electricity rates.

Project details

To ensure energy is available when and where it's needed, Hydro One is proposing to rebuild an existing 115 kilovolt (kV) transmission line into a 230 kV line between the Richview and Manby Transformer Stations.

This 6.5 km hydro corridor is a critical electricity highway serving west and central Toronto, and currently includes two 230 kV lines that are energized and one 115 kV line that is non-energized.

This project was identified in the Toronto Integrated Regional Resource Plan, led by the Independent Electricity System Operator with input from Toronto Hydro and Hydro One, to support economic growth, transit initiatives and electrification.

In June 2022 we began the Class Environmental Assessment process and expect the line will be energized in 2026.



Etobicoke Greenway Corridor

Map Legend



230 kV Transmission Lines

(being upgraded to 230 kV)

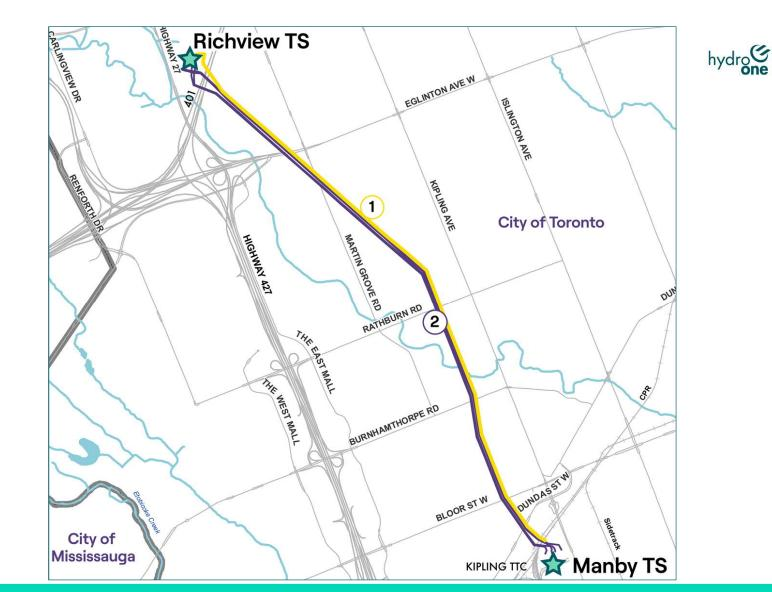
Transformer Station





Waterbody

Municipal Boundaries



What is a Class Environmental Assessment?

Environmental considerations

Project milestones Next steps









What is a Class Environmental Assessment?

This project is subject to the Class Environmental Assessment (Class EA) for Minor Transmission Facilities (Hydro One, 2022), in accordance with the Ontario *Environmental Assessment Act*. This process ensures that transmission projects that have a predictable range of effects are planned and carried out in an environmentally acceptable manner.

As part of the Class EA process, all project planning will be shaped by:



Engagement with government agencies, residents, interest groups, elected officials and Indigenous communities

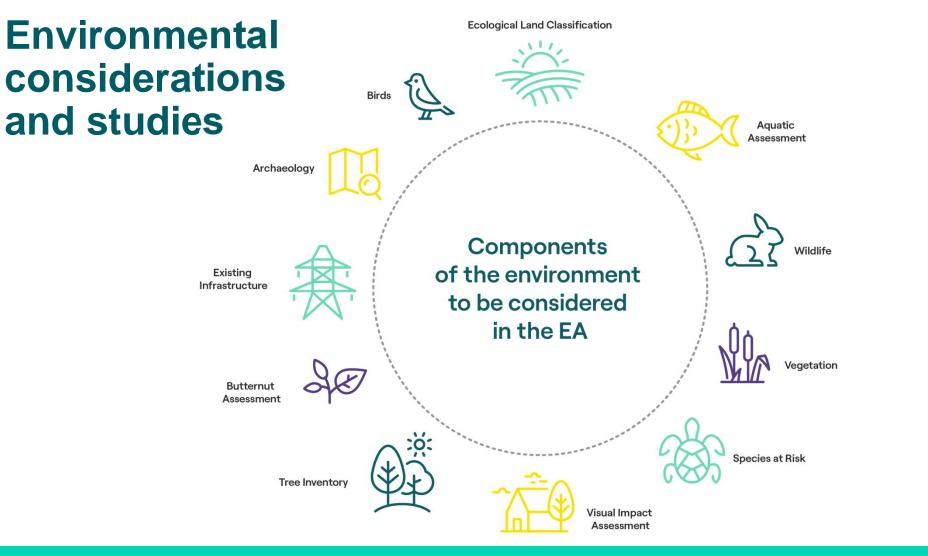


Collection of natural and socio-economic data



Identification of potential effects and proposed mitigation measures

Hydro One's Class EA is available at: HydroOne.com/ClassEA



Hydro One Etobicoke Greenway Project Open House

hydro

Project Milestones

November 2022 July 2022 May 2023 2023 2026 **Community Open** Community Open **Final Environmental Community Open** Line House Series #2 House Series #1 Study Report Submission House Series #3 Energized June 2022 August 2022 **Early 2023** 2023 2024 **OEB Section 92:** Notice of Corridor Walks, **Draft Environmental** Construction Community Study Report Release Leave to Construct Begins Commencement Workshops & Ongoing Application for Public Review **One-On-One Meetings** and Comment Submitted



Next steps



Continue to listen to community feedback and answer questions.



Prepare a draft Environmental Study Report which will be shared for a review and comment period.



Continue to plan for the design and construction for rebuilding the line and reimagining the corridor.





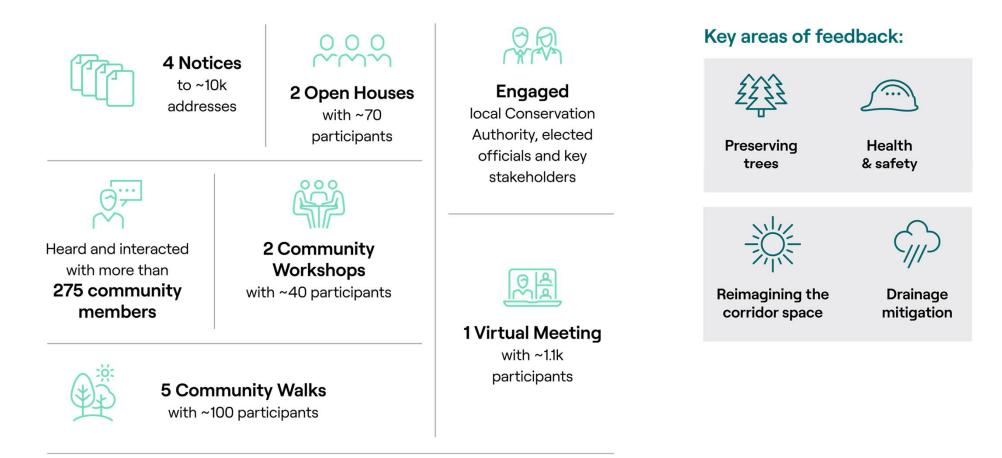
Community outreach to date



Environmental mitigation measures

Community outreach to date






Environmental mitigation measures

Based on community feedback, we are considering several mitigation measures for the project, including:

- Utilizing several unique measures to help preserve trees and vegetation
- Developing a shared vision to reimagine the corridor
- Planning enhanced corridor restoration in regulated areas
- Applying erosion and sediment controls, where required
- Employing dust control measures during construction
- Installing measures to help divert stormwater run-off, where applicable
- Completed health and safety modelling





Activities to remove the line



Activities to rebuild the line



Tower design

Construction activities to remove the line



Remove vegetation and required structures or objects to establish construction areas



Construct temporary gravel roads to safely access tower bases


Install temporary gravel construction areas at each tower and at six locations for wire installation equipment



Install temporary wood poles near existing towers and over dense vegetation for construction activities



Remove existing tower structures



Construction activities to rebuild the line



Install tower foundations to support the new tower structures



Trim vegetation, with minimal removals, to install wires

Install new transmission towers and wires that can carry a voltage of 230 kV

Make upgrades within the stations to connect to the new line



1

Prepare the line for energizing by trimming or removing additional vegetation

Remove temporary access roads and restore work areas



Tower design

Over the last months, our team has refined our proposed tower design. To support the new 230 kV line the new towers will be:



Constructed within a few meters of existing locations

Slightly taller or similar in height to those on the west side of the corridor


• Generally, range in height from 135 ft and 160 ft



Similar in footprint to the lattice structures on the west side of the corridor


More compact design with narrower arms than the west side of the corridor

To help preserve dense vegetation and mature trees in and near Echo Valley Park, we are proposing to install four taller towers, up to 180ft.



hydro

Proposed Towers





Preserving vegetation

Upcoming vegetation work

Preserving vegetation



For this project, we will be utilizing a number of unique measures to help preserve vegetation throughout each stage:

	Typical Approach	Etobicoke Greenway Project
Construction	Remove all vegetation under and near the power lines to provide access.	 ✓ Use aerial construction methods. ✓ Strategically place temporary access roads to avoid vegetation. ✓ Install wood poles near dense vegetation to support installing the new wires.
Tower Design	Use standard design and height.	 Use towers designed with narrower arms. Build taller towers to preserve dense and mature vegetation in and near Echo Valley Park.
Future Maintenance	Remove all vegetation that would pose a risk to the electrical system.	 Complete annual assessment of tree health and growth, and maintain as required.

Through these measures, it is anticipated 2/3 of the trees will be saved.

Upcoming vegetation work

To prepare for construction and energizing the line, vegetation trimming and removal will be completed in three stages:

Stage 1: Preparing for construction

Remove vegetation at and near tower bases and construction areas.

Stage 2: Stringing the line

Selectively trim and in limited instances remove vegetation under and near the power lines.

Stage 3: Energizing the line

Selectively trim and in limited instances remove vegetation on the edge of the corridor.

Future maintenance work

Once the line is energized, crews will return annually to perform routine maintenance to ensure trees and vegetation remain within a safe distance from the power lines.





Reimagining the corridor



What we heard

Proposed greenway features 1



Proposed greenway features 2

Hydro One Etobicoke Greenway Project Open House

Reimagining the corridor

Hydro One is committed to investing in the corridor so it can be enjoyed by the community once the project is complete.

We have developed a preliminary design concept that balances public input with Hydro One's technical and safety considerations.

The concept features 4.5 km of trails with meadows, pollinator plantings, trail amenities and five frequently mown spaces for recreational activities within the 70-hectare greenspace.





Reimagining the corridor – what we heard

Through open houses, community walks and workshops we heard:

- The corridor is currently used for walking, running, dog walking, birdwatching and recreational enjoyment
- There is strong interest in making the corridor publicly accessible
- There is support for a design that includes trails, open spaces and other amenities

The key considerations we heard include:

- Locating the trail in the middle of the corridor and not near adjacent properties
- Placing amenities and activities near roads
- Planting pollinators as a form property privacy
- Garbage pick-up and long-term maintenance should be considered

Reimagining the corridor – proposed greenway features

Path

- A 3 m wide compacted limestone path will be located along 4.5 km of the corridor
- The path will be located between the 230 kV lines on the west side of the corridor

Naturalized Meadows

- Open meadows will be located along the path to encourage a more naturalized landscape through seeding with a native species "meadow mix" to enhance biodiversity and habitat
- Naturalized meadows feature low-maintenance species including native grasses, wildflowers









Reimagining the corridor – proposed greenway features

Meadow Rooms and Buffers

- Five 'meadow rooms' consisting of frequently mown areas that encourage a variety of recreational uses from dog areas to casual sports will be located along the path
- Mown buffers are frequently mown strips located beside trails and at the perimeter next to adjacent properties

Pollinator Planting

- Two areas near Mimico Creek will be planted with native wildflowers and pollinator plants
- Pollinators will also be planted under tower bases next to paths
- Pollinator plantings attract insects and animals that are fundamental to pollination

Amenities

- Trail markers and signage will be located at segment thresholds
- Seating and garbage cans will be located primarily at road crossings and meadow rooms







Health & safety in the corridor

Hydro One has a dedicated team that regularly monitors global studies around electric and magnetic fields (EMF) and ensures that our infrastructure is built and maintained following best practices and industry standards. We look to Health Canada, the World Health Organization and the International Commission on Non-Ionizing Radiation Protection, for guidance on EMF and our approach.

Based on global studies which have and continue to be regularly monitored, Health Canada and the World Health Organization indicate that members of the public do not need to take precautions to protect from fields produced by extremely low frequencies such as transmission lines.

Hydro One has completed modeling which confirmed that once the line is energized the fields produced will remain within a safe level.

Thank you

for taking a virtual tour of our Community Open House

Please fill out a comment form before you leave or send us your comments.

If you have any questions about the project, please contact Hydro One Community Relations:



416.345.6799



Community.Relations@HydroOne.com



www.HydroOne.com/Etobicoke

Appendix B10 Community Open House #2 Comment Form



Comment Form



Etobicoke Greenway Project Open House

November 16, 2022 - St. Andrew's Presbyterian Church

Please provide your contact information so we may follow up on your comments or questions and add you to our project contact list for future communications.

Name:

E-mail address:

Phone:

1. Did you find the open house helpful in understanding information on the Etobicoke Greenway project?

🗌 Yes		No
-------	--	----

2. Do you feel that Hydro One has considered feedback shared as part of project planning?

🗌 Yes		No
-------	--	----

- 3. When it comes to Reimagining the Corridor, please provide any specific comments on the following design elements:
 - Paths
 - Naturalized Meadows
 - Meadow Rooms and Buffers
 - Pollinators

All personal information included in your request – such as name, address, telephone number and property location – is collected and maintained for the purpose of creating a record that is available to the general public. As this information is collected for the purpose of a public record, the protection of personal information provided in the *Freedom of Information and Protection of Privacy Act* (FIPPA) does not apply (s.37). Personal information you submit will become part of the available public record unless you request that your personal information remain confidential.

Comment Form



4. Do you feel that your feedback was incorporated into the Reimagining the Corridor Concept Plan?

5. Are there other comments or considerations that Hydro One needs to consider?

If you would like any further information or have any questions, please contact us:

1.877.345.6799

Community.Relations@HydroOne.com

All personal information included in your request – such as name, address, telephone number and property location – is collected and maintained for the purpose of creating a record that is available to the general public. As this information is collected for the purpose of a public record, the protection of personal information provided in the *Freedom of Information and Protection of Privacy Act* (FIPPA) does not apply (s.37). Personal information you submit will become part of the available public record unless you request that your personal information remain confidential.

Appendix B11 Summary of Community Open House #2



Memo



То:	Renee Pettigrew, Hydro One Networks Inc.
From:	Karla Kolli, Dillon Consulting Limited (Dillon) Lucia Jara M., Dillon
Date:	January 13th, 2023
Subject:	Etobicoke Greenway Transmission Line Project
	In Person and Virtual Community Open House #2 Summary Report
Our File:	18 -7554

This memo summarizes the second series of Community Open Houses (COHs): two in-person meetings and one virtual room. The first event was held in-person on November 16, 2022, from 1:00pm to 3:00pm at St. Andrew's Presbyterian Church Islington. The second in the series was held in-person on November 17, 2022, in the same venue, from 5:30pm to 7:30pm. An interactive online open house or virtual room was launched on November 16, 2022 at the following link: www.greenwayvirtualroom.com

At the in-person meetings and in the virtual room Hydro One shared an update on the project through informational panels on the following topics:

- What is involved in rebuilding and energizing the line;
- Feedback and input on what the team has heard to date;
- Hydro One's commitment to re-imagine the corridor;
- The Class Environmental Assessment (EA) process; and,
- Next steps.

In addition to the panels, there were two different sets of maps available. The first set were technical maps showing the proposed construction layouts, tower locations and a general idea of the vegetation management within the study area. The second set of maps showed the preliminary concept of the shared vision for reimagining the corridor including the proposed 10% design of the trail and amenities. Both set of maps were provided as large table maps, so details could be clearly conveyed. These visual tools gave participants perspective on potential impacts and changes to the corridor.

Staff were available in person at the COHs to listen to feedback, collect input, respond to questions, and carry conversations regarding any aspect of the project. The virtual room encouraged attendees to contact Hydro One if they had questions.

Hydro One's subject experts attending the COHs included representatives from forestry, community relations, environment, project delivery, and real estate.

The invitation for both the in-person and virtual COH was emailed to the Project contact list, sent by Canada Post admail the week of November 1st, 2022, and published in the Etobicoke Guardian

DILLON CONSULTING LIMITED www.dillon.ca Page 1 of 6 on Thursday November 3, 2022. The invitation included Hydro One's contact details for community members to provide comments or ask questions.

Date and Time	Location	Number of Attendees	
	In – Person Sessions		
November 16, 2022	St. Andrews Presbyterian	Approximately 25	
1:00 p.m 3:00 p.m. E.T.	Church Islington – 3819 Bloor		
	St. East		
November 17, 2022	St. Andrews Presbyterian	Approximately 27	
5:30 p.m. – 7:30 p.m. E.T.	Church Islington – 3819 Bloor		
	St. East		
	Virtual Session		
November 16, 2022	Interactive online open house	Approximately 116	
	featuring information boards		

Table 1 - Summary of In-Person and Virtual Sessions

In-Person Sessions

For the in-person COHs, fifty-two individuals participated between both in-person meetings (Table 1). Participants were invited to read and learn more about the Project through information panels and had the opportunity to speak directly with the project team and associated subject matter experts.

Overall, during the in-person meetings the community shared feedback and asked questions about the subjects noted below. These are reflective of questions asked and themes discussed during the virtual COH as well:

- What the work will look like, including impacts during and after construction;
- What changes adjacent residents would see, including location of towers, temporary roads, wires, and tree removals;
- Approaches to minimizing project impacts, including vegetation preservation;
- Potential health concerns from re-building the line;
- Shared overall support of the trail, and suggested additional amenities (pollinator areas, community gardens, benches, fences, etc.); and,
- Inconsistency regarding right-of-way maintenance (grass cutting, garbage removal etc.).

During both in-person sessions comment forms were provided to the attendees.

Table 2 shows the public's input provided in the comment forms. All seven comments forms indicated that the open houses were helpful in understanding information on the Etobicoke Greenway Project. Out of the seven forms, five noted that Hydro One has considered feedback shared as part of project planning, one noted it did not consider feedback, and one responded it was unknown if Hydro One has considered the feedback received. All comment forms provided comments and questions based on the information shared. All questions and concerns on comments forms were then addressed by the Community Relations team.

Through dialogue and comment forms, community members shared feedback on four specific design elements:

- Paths;
- Naturalized meadows;
- Meadow rooms and buffers; and,
- Pollinators.

All community members that requested additional information have been added to the main contact list, and additional information has been shared via e-mail and phone calls. It was also encouraged that participants that have further questions contact the Project Team directly, at community.realtion@hydroone.com <u>community.relations@hydroone.com</u> or 1-877-345-6799.

Virtual Session

There was a total of 116 stakeholders that had visited the virtual room. Attendees could join by accessing the interactive online open house through the link noted above. In the virtual room, Hydro One provided information boards which walked through the main updates of the project. The virtual room also provided details on how to contact the project team.

Overall Summary

Community Open House #1 Date: November 16 & 17, 2022 Number Attendees: fifty-two

Table 2 summarizes the input provided by the public throughout dialogue, during the COH. The subjects discussed were classified into four main categories:

- Category 1: Reimagining the corridor
- Category 2: Health and Safety
- Category 3: Construction
- Category 4: Engineering

Table 2 – Summary of Public Feedback

Subject	Main Themes	General		
Category 1:	Proposed path	During COH #2 the participants had great interest on the		
Reimagining the	location and	reimagining piece of the project. Multiple residents shared		
corridor	amenity	their support for the proposed path on the corridor as a		
	suggestions and	publicly accessible green space to the community. Hydro		
	design inquiries	One took note of the overall sentiment.		
		Residents shared suggestions on amenities and location of		
		the proposed path. Suggestions included:		
		- Community gardens		
		- Green space for kids		
		- Fencing		
		- Pollinator areas		
		- Path connection to the Mimico Creek area		
		- Proper maintenance		
		- Bus shelter seating		
		- Meadow		
		- Connection to bike paths		
		The design team made sure to take note of all the		
		suggestions. Residents were able to draw on the design		
		maps and specify the location of the suggested amenities.		
		Hydro One is taking into consideration the public's		
		feedback as the project progresses.		
		Residents showed interest in the design process and		
		inquired about the path's location logic, design principles,		
		material of the path, crossing of Burnhamthorpe and other		
		intersections, and next steps in the design process. The		
		design team went through the design progress of the 10%		
		preliminary design being shared and reviewed the design		
		principles taken into consideration. They noted that the		
		path's material has not yet been determined. Hydro One		
		noted that regarding all intersections and suggested		
		crossways, the team is discussing this with the City of		
		Toronto and will continue to do so.		
Category 2:	Concern raised	Road intersections were brought up by multiple residents.		
Health and Safety	about road	A signalized crossing at Burnhamthorpe Road (4 lane road)		
	intersections	was suggested to ensure safety when crossing the road		
		and accessing the remaining section of the corridor. Hydro		

Subject	Main Themes	General
		One's design team noted that any concept with a
		signalized crossing would involve the City of Toronto. The
		team is having discussions with the city regarding their
		involvement in the project. These discussions are in
		progress.
	Security concerns	Some residents showed opposition towards the corridor
	when opening	becoming publicly accessible. Residents shared their safet
	corridor to the	concerns with having the corridor open to the public. The
	public	expressed concern as it would mean having more people
		near their properties and increases the risk of littering and
		garbage dumping. Hydro One made sure to document the
		feedback and concerns. The team confirmed safety is one
		of the design principles and is a major priority for the
		entire project.
	Electromagnetic	An EMF expert addressed these concerns. Residents had
	Fields (EMFs)	the opportunity to ask specific information and additional
		information was provided via handouts, completed
		modeling and links as well.
		Hydro One made sure to take note of these concerns and
		confirmed that safety is a priority for all aspects of the
		project including using Crime Prevention through
		Environmental Design (CPTED) guidelines.
Category 3:	Construction and	Residents inquired about impacts that might be caused by
Construction	new towers	construction of the new infrastructure. Hydro One used
	impact;	the technical maps to show the construction areas, new
	Vegetation	tower locations, construction staging, and vegetation wor
	management	The team confirmed that there will be mitigation measure
		put in place and these will be noted in the publicly
		available Environmental Study Report (ESR).
	Property value	Property values was one of the main concerns raised.
	Flooding Concerns	Residents adjacent to the corridor expressed concern
		regarding the potential of flooding in their properties.
		Technical team noted this concern and is looking at low
		impact development solutions, where applicable, so that
		there is not surface water impact to adjacent properties.

Subject	Main Themes	General
Category 4:	Tower	Residents inquired about tower location and asked why
Engineering	Design/Location	the new locations are different from the new ones.
		Technical team provided a thorough explanation noting
		that new towers cannot be place in the exact same
		location due to soil stability. However, the team targeted
		new tower locations being within a few meters of existing
		locations to mitigate impacts.

Appendix C1 Hydro One Inquiry Letter to the Crown and the Crown Duty to Consult Delegation Letter



Ministry of Energy

Ministère de l'Énergie

77 Grenville Street 6th Floor Toronto ON M7A 2C1

Tel: (416) 314-2599

77 rue Grenville ^{6e} étage Toronto ON M7A 2C1

Tél: (416) 314-2599



Indigenous Energy Policy

April 20, 2017

Brian McCormick Manager, Environmental Engineering & Project Support Hydro One Networks Inc. 483 Bay Street, TCT6, South Tower Toronto, ON M5G 2P5

<u>Re: Richview TS to Manby TS Transmission Reinforcement – First Nation and</u> <u>Métis Inquiry</u>

Dear Mr. McCormick:

Thank you for your letter of March 20, 2017 regarding the proposed work to reinforce transmission infrastructure between Richview TS and Manby TS in the City of Toronto.

I understand that the proposed work will require a *Class Environmental Assessment for Minor Transmission Facilities (2016).* You have advised the Ministry of Energy (the Ministry) that the work will consist of a rebuild and upgrade of the existing idle line into a new double-circuit 230 kV line, along with work on the transformer stations. We understand that the project construction will take place within the existing Right of Way and on station properties, and that the environmental effects will be limited to the construction phase and will be temporary in nature.

Based on the information Hydro One has provided to date, and on currently available information, the proposed project is unlikely to have an adverse impact on First Nation or Métis rights. Nonetheless, we suggest you contact the following communities to provide information about the project and offer them an opportunity to respond:

- Mississaugas of the New Credit First Nation
- Huron Wendat
- Mississaugas of Scugog Island First Nation
- Alderville First Nation
- Curve Lake First Nation

Hiawatha First Nation

I recommend that Hydro One maintain a record of their interactions with First Nation and Métis communities about the project. In the event that a community provides Hydro One with information indicating a potential adverse impact of this project on its Aboriginal or treaty rights, I request that you notify the Ministry. Should project details change significantly, or if in the course of undertaking this work Hydro One finds any sites of archaeological or cultural significance in the project area, please submit details to the Ministry for further consideration.

Please do not hesitate to contact Morgan Owen, Senior Advisor at 416-314-6204 or morgan.owen@ontario.ca if you have any further questions or you wish to discuss this matter in more detail.

Sincerely,

Shannon McCabe A/Manager Indigenous Energy Policy

cc: Paul Dalmazzi, Environmental Planner,Environmental Engineering & Project Support, Hydro One Daniel Charbonneau, Senior Manager, First Nations & Métis Relations, Hydro One Appendix C2 Indigenous Record of Consultation



Organisations	Stakeholders	Date	Type of communication	Summary
Mississaugas of the Credit First Nation	Jessica Maurice - Mississaugas of the Credit First Nation (Major Projects Assistant)	2023-03-08	Email	Hydro One emailed the Mississaugas of the Cred virtual meeting invite for the time and date they
Mississaugas of the Credit First Nation	Jessica Maurice - Mississaugas of the Credit First Nation (Major Projects Assistant)	2023-03-08	Email	The Mississaugas of the Credit First Nation (MCF meeting to discuss the next steps for the Enviror Project. They suggested a time and date for a me
Mississaugas of the Credit First Nation	Casey Jonathan - Mississaugas of the Credit First Nation Fawn Sault - Mississaugas of the Credit First Nation (Councillor) Jessica Maurice - Mississaugas of the Credit First Nation (Major Projects Assistant)	2023-03-02	Email	Hydro One emailed the Mississaugas of the Cred documents and correspondences for their review and a description of the Etobicoke Greenway Pro if needed.
Mississaugas of the Credit First Nation	Jessica Maurice - Mississaugas of the Credit First Nation (Major Projects Assistant) Mississaugas of the Credit First Nation	2023-02-27	Phone	Hydro One called a MCFN capital project team re project.
Mississaugas of the Credit First Nation	Casey Jonathan - Mississaugas of the Credit First Nation Jessica Maurice - Mississaugas of the Credit First Nation (Major Projects Assistant)	2023-02-22	Event (attended)	Hydro One attended a MCFN hosted event and r Project team and provided a project update and review and comments. MCFN is interested in rev Hydro One informed that the reimagine corridor participation.
Mississaugas of the Credit First Nation	Abby LaForme - Mississaugas of the Credit First Nation (Acting Consultation Coordinator)	2023-02-14	Email	Hydro One emailed the Mississaugas of the Cred environmental assessment for Etobicoke Greenv concerns or issues regarding the project or any f
Mississaugas of the Credit First Nation	Abby LaForme - Mississaugas of the Credit First Nation (Acting Consultation Coordinator) Jessica Maurice - Mississaugas of the Credit First Nation (Major Projects Assistant) Mississaugas of the Credit First Nation	2023-02-14	Phone	Hydro One called Mississaugas of the Credit First project information previously sent.
Mississaugas of the Credit First Nation	Abby LaForme - Mississaugas of the Credit First Nation (Acting Consultation Coordinator) Mississaugas of the Credit First Nation	2023-02-14	Phone	Mississaugas of the Credit First Nation represent Etobicoke Greenway/Richview x Manby Transmi project material to provide any comments or iss assessment that will be released.

redit First Nation (MCFN) to inform them to send a ney had suggested.

CFN) emailed Hydro One to follow up regarding a ronmental Study Report for the Etobicoke Greenway meeting.

edit First Nation (MCFN) to provide them with iew. They provided additional background information Project. They offered to set up a virtual or in person call,

representative regarding capacity and input into the

d met with representatives from the MCFN Capital nd a notice for the upcoming draft ESR to be released for reviewing the draft ESR and requested for capacity. for project is ongoing and would welcome MCFN

edit First Nation (MCFN) about the release of the draft enway project. Hydro One asked if there were any y feedback.

rst Nation representative regarding comments on

entative called Hydro One regarding project updates for mission Line. Hydro One requested to review the last issues and informed on the draft environmental

First Nations Métis - Record of Consultation

Organisations	Stakeholders	Date	Type of communication	Summary
Huron-Wendat Nation	Isabelle Lechasseur - Huron-Wendat Nation (Project Research and Development Officer) Jean-François Richard - Huron-Wendat Nation Thiéfaine Terrier - Huron-Wendat Nation (Archéologue et Archéoentomologue)	2022-11-24	Email	Hydro One emailed Huron-Wendat Nation to sta site for the Project. Hydro One provided revisior
Mississaugas of the Credit First Nation	Jessica Maurice - Mississaugas of the Credit First Nation (Major Projects Assistant)	2022-10-24	Invitation	Meeting invitation sent by Mississauga of the Cr regarding the Richview to Manby project and the Project team was forwarded the meeting by the received from MCFN.
Mississaugas of the Credit First Nation	Jessica Maurice - Mississaugas of the Credit First Nation (Major Projects Assistant)	2022-10-14	Email	Mississauga of the Credit First Nation emailed H commitment pertaining to providing project det Manby. The meeting was scheduled for October 24.
Mississaugas of the Credit First Nation	Casey Jonathan - Mississaugas of the Credit First Nation Jessica Maurice - Mississaugas of the Credit First Nation (Major Projects Assistant)	2022-09-28	Email	Mississauga of the Credit First Nation Major Proj meeting availability during the month of Octobe Meeting was being planned to discuss the projec Corridor workshop/input
Huron-Wendat Nation	Dominic Ste-Marie - Huron-Wendat Nation (Land Management Consultant)	2022-09-28	Phone	Hydro One called and left voicemail with Huron- participating in the corridor workshop and if the provide a project overview.
Huron-Wendat Nation	Dominic Ste-Marie - Huron-Wendat Nation (Land Management Consultant) Lori-Jeanne Bolduc - Huron-Wendat Nation (Land Use Planning Advisor) Louis Lesage - Huron-Wendat Nation (Director of the Nionwentsio Office) Marie-Sophie Gendron - Huron-Wendat Nation Mario Gros-Louis - Huron-Wendat Nation	2022-09-27	Email	Hydro One emailed Huron-Wendat Nation (HWN person meeting to discuss the Etobicoke Greenw

state that they look forward to having a monitor join onions to the Capacity Funding Agreement.

Credit First Nation (MCFN) to Hydro One for discussions the associated reimagine corridor workshops and input. he Indigenous Relations Coordinator once it was

l Hydro One Indigenous Relations to follow up on letails prior to the scheduled meeting on Richview to

rojects team responding to Hydro One regarding ber.

ject broadly, and to seek interest in the the Reimagine

on-Wendat Nation to follow up regarding their interest in hey would like to schedule a meeting for Hydro One to

WN) to ask if they were interested in schduling an inenway Project.

First Nations Métis - Record of Consultation

Organisations	Stakeholders	Date	Type of communication	Summary
Mississaugas of the Credit First Nation	Casey Jonathan - Mississaugas of the Credit First Nation Georgia LaForme - Mississaugas of the Credit First Nation Jessica Maurice - Mississaugas of the Credit First Nation (Major Projects Assistant)	2022-09-22	Email	Mississauga of the Credit First Nation (MCFN) re discuss the Etobicoke Greenway project and req through their assistant. Additionally, MCFN requ them to review.
Huron-Wendat Nation	Huron-Wendat Nation Isabelle Lechasseur - Huron-Wendat Nation (Project Research and Development Officer) Jean-François Richard - Huron-Wendat Nation Marie-Sophie Gendron - Huron-Wendat Nation Raphaelle Gaudreau-couture - Huron-Wendat Nation	2022-08-30	Email	ASI emailed Huron-Wendat Nation the Stage 1 A comments be provided by September 2.
Beth Kapusta Design Excellence Consulting Huron-Wendat Nation	Beth Kapusta - Beth Kapusta Design Excellence Consulting (Principal) Dominic Ste-Marie - Huron-Wendat Nation (Land Management Consultant) Lori-Jeanne Bolduc - Huron-Wendat Nation (Land Use Planning Advisor) Louis Lesage - Huron-Wendat Nation (Director of the Nionwentsio Office) Marie-Sophie Gendron - Huron-Wendat Nation Mario Gros-Louis - Huron-Wendat Nation	2022-08-19	Email	Hydro One emailed Huron Wendat Nation (HWN Greenway Project. Hydro One requested HWN s
Mississaugas of the Credit First Nation	Abby LaForme - Mississaugas of the Credit First Nation (Acting Consultation Coordinator) Adam LaForme - Mississaugas of the Credit First Nation (Archaeological Supervisor) Georgia LaForme - Mississaugas of the Credit First Nation	2022-08-03	Email	Hydro One emailed Mississauga's of the Credit F reimagining the corridor workshop.
Hiawatha First Nation	Sean Davison - Hiawatha First Nation (Lands/Resource Consultation) Tom Cowie - Hiawatha First Nation (Lands Resource Consultation Liaison)	2022-07-12	Email	Hydro One emailed Hiawatha First Nation to req Project. Hydro One provided the Notice of Comr Virtual Information Sessions that are scheduled.

responded to Hydro One's invitation to meet and equested that future communications be directed quested that some background materials be shared for

1 Archaeological Assessment Report. ASI requested

WN) to provide logistical details regarding the Etobicoke N state if they have interest in participating.

t First Nation to invite them to participate in the

request a phone call to discuss the Etobicoke Greenway mmencement, noting the Community Open Houses and ed.

Organisations	Stakeholders	Date	Type of communication	Summary
Huron-Wendat Nation	Dominic Ste-Marie - Huron-Wendat Nation (Land Management Consultant) Lori-Jeanne Bolduc - Huron-Wendat Nation (Land Use Planning Advisor) Louis Lesage - Huron-Wendat Nation (Director of the Nionwentsio Office) Mario Gros-Louis - Huron-Wendat Nation	2022-07-11	Email	Hydro One emailed Huron-Wendat Nation (HWN provide notice that Hydro One's consultant, ASI, Assessment for their review.
Mississaugas of the Credit First Nation	Abby LaForme - Mississaugas of the Credit First Nation (Acting Consultation Coordinator) Adam LaForme - Mississaugas of the Credit First Nation (Archaeological Supervisor)	2022-06-24	Email	Hydro One emailed Mississauga's of the Credit F Project engagements going forward.
Curve Lake First Nation	Julie Kapyrka - Curve Lake First Nation (Lands Resource Consultation Liaison)	2022-06-23	Email	Hydro One called Curve Lake First Nation (CLFN) Etobicoke Greenway Project. CLFN confirmed th traditional territory.
Alderville First Nation	Dave Mowat - Alderville First Nation (Chief), Alderville First Nation (Consultation Officer)	2022-06-08	Email	Hydro One emailed Alderville First Nation to tha
Alderville First Nation	Dave Mowat - Alderville First Nation (Chief), Alderville First Nation (Consultation Officer)	2022-06-08	Email	Alderville First Nation (AFN) emailed Hydro One Mississauga's of the New Credit First Nation, the Project unless participation is invited by Mississa
Mississaugas of the Credit First Nation	Abby LaForme - Mississaugas of the Credit First Nation (Acting Consultation Coordinator)	2022-06-07	Email	Hydro One emailed an alternative contact for M provide the Notice of Commencement for the Et
Curve Lake First Nation	Audrey Paudash - Curve Lake First Nation (Executive Assistant) Emily Whetung-MacInnes - Curve Lake First Nation (Chief) Julie Kapyrka - Curve Lake First Nation (Lands Resource Consultation Liaison) Kaitlin Hill - Curve Lake First Nation (Lands Resource Consultation Liaison)	2022-06-07	Email	Hydro One emailed Curve Lake First Nation (CLF Etobicoke Greenway Project.

WN) to resend the Notice of Commencement and SI, will be sending the Stage 1 Archaeological

t First Nation to advise that they will be included in the

N) to follow up on the Notice of Commencement for there is no interest in the project as it is outside of their

hank them for their response.

ne to note that the Project is in the territory of therefore they will not be making comments on the ssauga's of the New Credits First Nation.

Mississauga's of the Credit First Nation (MCFN) to Etobicoke Greenway Project.

CLFN) to provide the Notice of Commencement for the

First Nations Métis - Record of Consultation

Organisations	Stakeholders	Date	Type of communication	Summary
Huron-Wendat Nation	Dominic Ste-Marie - Huron-Wendat Nation (Land Management Consultant) Huron-Wendat Nation Lori-Jeanne Bolduc - Huron-Wendat Nation (Land Use Planning Advisor) Louis Lesage - Huron-Wendat Nation (Director of the Nionwentsio Office) Mario Gros-Louis - Huron-Wendat Nation	2022-06-07	Email	Hydro One emailed Huron-Wendat Nation (HW
Hiawatha First Nation	Laurie Carr - Hiawatha First Nation (Chief) Sean Davison - Hiawatha First Nation (Lands/Resource Consultation) Tom Cowie - Hiawatha First Nation (Lands Resource Consultation Liaison)	2022-06-07	Email	Hydro One emailed Hiawatha First Nation (HFN) Etobicoke Greenway Project.
Mississaugas of the Credit First Nation	Fawn Sault - Mississaugas of the Credit First Nation (Councillor) Stacey LaForme - Mississaugas of the Credit First Nation (Chief)	2022-06-07	Email	Hydro One emailed Mississauga's of the Credit R Commencement for the Etobicoke Greenway Pr
Mississaugas of Scugog Island First Nation	Michael Thoms - Mississaugas of Scugog Island First Nation (Community Consultation Specialist)	2022-06-07	Email	Hydro One emailed Mississauga's of Scugog Isla for the Etobicoke Greenway Project.
Alderville First Nation	Dave Mowat - Alderville First Nation (Consultation Officer), Alderville First Nation (Chief)	2022-06-07	Email	Hydro One emailed Alderville First Nation (AFN) Greenway Project.
Mississaugas of the Credit First Nation	Megan DeVries - Mississaugas of the Credit First Nation (Archaeological Operations Supervisor - Department of Consultation and Accommodation)	2020-07-23	Email	Hydro One emailed Mississauga's of the Credit I the Stage 1 Archaeological Assessment for the E

IWN) to provide the Notice of Commencement for the

FN) to provide the Notice of Commencement for the

lit First Nation (MCFN) to provide the Notice of / Project.

sland First Nation (MSIFN) the Notice of Commencement

FN) the Notice of Commencement for the Etobicoke

lit Frist Nation (MCFN) to respond to their inquiry about ne Etobicoke Greenway Project. Appendix C3 Federal Government and Agencies Record of Consultation



Organisations	Stakeholders	Date	Type of communication	Summary
Transport Canada	Environmental Assessment Program Ontario Region - Transport Canada	2022-06-24	Email	Hydro One emailed Transport Canada to provide
(TC)	(TC) (General Inbox)			Greenway Project.

de the Notice of Commencement for the Etobicoke

Appendix C4 Provincial Government and Agencies Record of Consultation



Organisations	Stakeholders	Date	Type of communication	Summary
Ministry of the Environment, Conservation and Parks (MECP) Ministry of Tourism, Culture and Sport (MTCS)	Dan Delaquis - Ministry of the Environment, Conservation and Parks (MECP) (Senior Project Manager - Environmental Assessment and Permissions Branch) Ministry of Tourism, Culture and Sport (MTCS)	2019-12-20	Email	Hydro One emailed the Ministry of Energy to rec delegation for Indigenous communities.
	Adam Carr - Infrastructure Ontario (IO) (Vice President, Sales, Easements & Acquisitions) Infrastructure Ontario (IO)	2020-01-28	Meeting	Hydro One had a meeting with Infrastructure On Environmental Assessment (EA) project and futu
Ministry of the Environment, Conservation and Parks (MECP)	Dan Delaquis - Ministry of the Environment, Conservation and Parks (MECP) (Senior Project Manager - Environmental Assessment and Permissions Branch) Shannon McCabe - Ministry of Energy, Northern Development and Mines (MENDM) (Manager (A) - Indigenous Energy Policy)	2020-05-25	Email	The Ministry of Energy emailed Hydro One to comprovided in 2017 should be consulted for the Cla
Ministry of Energy	Karen Moore - Ministry of Energy (Assistant Deputy Minister) Stephen Rhodes - Ministry of Energy (Deputy Minister)	2022-02-23	Meeting	Hydro One had a meeting with the Ministry of Er Purpose of the meeting was to share high level p plan over the next several months, listen to feed
Toronto and Region Conservation Authority (TRCA)	Konain Sajid - Toronto and Region Conservation Authority (TRCA)	2022-03-04	Email	Hydro One emailed staff from the Toronto and R meeting in late March or early April. The purpose the meeting on November 15th, as well as to dis One noted that a more detailed agenda would be
Legislative Assembly of Ontario	Michelle Telfeyan - Legislative Assembly of Ontario (Executive Assistant (Etobicoke North))	2022-03-31	Meeting	Hydro One had a meeting with the Premier's Cor project. Purpose of the meeting was to share hig corridor, outreach approach and engagement pla and respond to questions.
Legislative Assembly of Ontario	Stacie Korjenevitch - Legislative Assembly of Ontario (Executive Assistant (Etobicoke Centre))	2022-04-04	Meeting	Hydro One had a meeting with the Office of the Center. Purpose of the meeting was to share hig corridor, outreach approach and engagement pla and respond to questions.
Legislative Assembly of Ontario	Michelle Telfeyan - Legislative Assembly of Ontario (Executive Assistant (Etobicoke North)) Murphy Ceaser - Legislative Assembly of Ontario (Constituency Assistant (Etobicoke North))	2022-04-04	Email	Hydro One emailed the staff for the Member of thank them for meeting with them. Hydro One p briefing and noted that they will continue to pro

reconfirm the duty to consult determination and

Ontario to provide an introduction to the Class ature collaboration relationships.

confirm that the original list of Indigenous communities Class Environmental Assessment (EA).

Energy regarding the Richview to Manby project. I project details, outreach approach and engagement edback and respond to questions.

d Region Conservation Authority (TRCA) to organize a ose of the meeting is to follow up on issues discussed at discuss TRCA's Trail Strategy and other initiatives. Hydro I be provided once the meeting has been scheduled.

Constituency Office regarding the Etobicoke Greenway high level project details, including reimagining the plan over the next several months, listen to feedback

ne Member of Provincial Parliament (MPP) for Etobicokenigh level project details, including reimagining the plan over the next several months, listen to feedback

of Provincial Parliament (MPP) for Etobicoke North to e provided the slide deck that was shared during the rovide project updates.

Organisations	Stakeholders	Date	Type of communication	Summary
Beth Kapusta Design	Beth Kapusta - Beth Kapusta Design Excellence Consulting (Principal) Beth Williston - Toronto and Region Conservation Authority (TRCA) (Associate Director) Brad Stephens - Toronto and Region Conservation Authority (TRCA) (Senior Manager, Planning Ecology) Konain Sajid - Toronto and Region Conservation Authority (TRCA) Lisa Turnbull - Toronto and Region Conservation Authority (TRCA) (Associate Director, Professional Services) Ralph Toninger - Toronto and Region Conservation Authority (TRCA) (Associate Director, Restoration and Resource Management) Sharon Lingertat - Toronto and Region Conservation Authority (TRCA) (Senior Planner, Infrastructure Planning and Permits)	2022-04-22	Meeting	Hydro One hosted a Meeting for the Toronto an overview of the Etobicoke Greenway Project. Hy project planning. They intend to develop partne within regulated areas and for potential initiative
Beth Kapusta Design Excellence Consulting Toronto and Region Conservation Authority (TRCA)	Beth Kapusta - Beth Kapusta Design Excellence Consulting (Principal) Beth Williston - Toronto and Region Conservation Authority (TRCA) (Associate Director) Brad Stephens - Toronto and Region Conservation Authority (TRCA) (Senior Manager, Planning Ecology) Konain Sajid - Toronto and Region Conservation Authority (TRCA) Lisa Turnbull - Toronto and Region Conservation Authority (TRCA) (Associate Director, Professional Services) Ralph Toninger - Toronto and Region Conservation Authority (TRCA) (Associate Director, Restoration and Resource Management) Sharon Lingertat - Toronto and Region Conservation Authority (TRCA) (Senior Planner, Infrastructure Planning and Permits)	2022-05-10	Email	Hydro One emailed the Toronto and Region Con from the meeting on April 22.
Beth Kapusta Design Excellence Consulting Toronto and Region Conservation Authority (TRCA)	Beth Kapusta - Beth Kapusta Design Excellence Consulting (Principal) Beth Williston - Toronto and Region Conservation Authority (TRCA) (Associate Director) Brad Stephens - Toronto and Region Conservation Authority (TRCA) (Senior Manager, Planning Ecology) Konain Sajid - Toronto and Region Conservation Authority (TRCA) Lisa Turnbull - Toronto and Region Conservation Authority (TRCA) (Associate Director, Professional Services) Ralph Toninger - Toronto and Region Conservation Authority (TRCA) (Associate Director, Restoration and Resource Management) Sharon Lingertat - Toronto and Region Conservation Authority (TRCA) (Senior Planner, Infrastructure Planning and Permits)	2022-05-18	Email	Hydro One emailed the Toronto and Region Con minutes and shapefile for the Etobicoke Greenw

and Region Conservation Authority (TRCA) to provide an Hydro One is seeking input from TRCA to better inform nerships with relevant agencies on potential works tives within the corridor.

onservation Authority (TRCA) to provide meeting notes

onservation Authority (TRCA) to provide the meeting nway Project.

Organisations	Stakeholders	Date	Type of communication	Summary
Beth Kapusta Design	Beth Kapusta - Beth Kapusta Design Excellence Consulting (Principal)	2022-05-26	Email	The Toronto and Region Conversation Authority
Excellence Consulting	Beth Williston - Toronto and Region Conservation Authority (TRCA)			Hydro One to participate in internal quarterly m
Toronto and Region	(Associate Director)			
Conservation	Brad Stephens - Toronto and Region Conservation Authority (TRCA)			
Authority (TRCA)	(Senior Manager, Planning Ecology)			
	Konain Sajid - Toronto and Region Conservation Authority (TRCA)			
	Lisa Turnbull - Toronto and Region Conservation Authority (TRCA)			
	(Associate Director, Professional Services)			
	Ralph Toninger - Toronto and Region Conservation Authority (TRCA)			
	(Associate Director, Restoration and Resource Management)			
	Sharon Lingertat - Toronto and Region Conservation Authority (TRCA)			
	(Senior Planner, Infrastructure Planning and Permits)			
Toronto and Region	Madison Antonangeli - Toronto and Region Conservation Authority (TRCA)	2022-06-06	Email	The Toronto and Region Conservation Authority
Conservation	(Planner)			data request for the Etobicoke Greenway Proje
Authority (TRCA)	Olusola Obembe - Toronto and Region Conservation Authority (TRCA) (GIS			preparation fee associated with this request an
	Technician)			
Toronto and Region	Madison Antonangeli - Toronto and Region Conservation Authority (TRCA)	2022-06-07	Email	The Toronto and Region Conservation Authority
Conservation	(Planner)			requested dataset. They noted that the fees ha
Authority (TRCA)	Olusola Obembe - Toronto and Region Conservation Authority (TRCA) (GIS			
	Technician)			
Toronto and Region	Alexander Schuler - Toronto and Region Conservation Authority (TRCA)	2022-06-15	Email	The Toronto and Region Conservation Authority
Conservation	(Associate Director, Property, Assets and Risk Management)			final agenda for their meeting that was schedul
Authority (TRCA)	Anil Wijesooriya - Toronto and Region Conservation Authority (TRCA)			c c
	(Director - Restoration and Infrastructure)			
	Beth Williston - Toronto and Region Conservation Authority (TRCA)			
	(Associate Director)			
	Brad Stephens - Toronto and Region Conservation Authority (TRCA)			
	(Senior Manager, Planning Ecology)			
	Konain Sajid - Toronto and Region Conservation Authority (TRCA)			
	Laurie Nelson - Toronto and Region Conservation Authority (TRCA)			
	(Director - Policy Planning)			
	Lisa Turnbull - Toronto and Region Conservation Authority (TRCA)			
	(Associate Director, Professional Services)			
	Nancy Gaffney - Toronto and Region Conservation Authority (TRCA)			
	(Government and Community Relations Specialist)			
	Ralph Toninger - Toronto and Region Conservation Authority (TRCA)			
	(Associate Director, Restoration and Resource Management)			
	Sameer Dhalla - Toronto and Region Conservation Authority (TRCA)			
	(Director - Development and Engineering Services)			
	Sharon Lingertat - Toronto and Region Conservation Authority (TRCA)			
	(Senior Planner, Infrastructure Planning and Permits)			
	Suzanne Bevan - Toronto and Region Conservation Authority (TRCA)			
	(Senior Manager - Planning & Permits)			
	Victoria Kramkowski - Toronto and Region Conservation Authority (TRCA)			
	(Government and Community Relations Specialist)			
	(oovernment and community relations specialist)			

ity emailed Hydro One to schedule a time and date for meetings.

ity (TRCA) emailed Hydro One to inform them that their ject has been completed. They noted that there is a data and attached a data sharing agreement to be completed.

ity (TRCA) emailed Hydro One to provided them with a nave been waived for this request.

ity (TRCA) emailed Hydro One to provide them with the uled for the following day.

Organisations	Stakeholders	Date	Type of communication	Summary
Beth Kapusta Design	Stakeholders Alexander Schuler - Toronto and Region Conservation Authority (TRCA) (Associate Director, Property, Assets and Risk Management) Beth Kapusta - Beth Kapusta Design Excellence Consulting (Principal) Beth Williston - Toronto and Region Conservation Authority (TRCA) (Associate Director) Brad Stephens - Toronto and Region Conservation Authority (TRCA) (Senior Manager, Planning Ecology) Konain Sajid - Toronto and Region Conservation Authority (TRCA) Lisa Turnbull - Toronto and Region Conservation Authority (TRCA) (Associate Director, Professional Services) Ralph Toninger - Toronto and Region Conservation Authority (TRCA) (Associate Director, Restoration and Resource Management) Sharon Lingertat - Toronto and Region Conservation Authority (TRCA) (Senior Planner, Infrastructure Planning and Permits) Victoria Kramkowski - Toronto and Region Conservation Authority (TRCA)	Date 2022-06-16	Type of communication Meeting	Summary Hydro One hosted a meeting for the Toronto and recap of the Etobicoke Greenway Project.
Legislative Assembly of Ontario	Christine Hogarth - Legislative Assembly of Ontario (MPP (Etobicoke—Lakeshore)) Valeriya Kalimbet - Legislative Assembly of Ontario (Constituency Assistant (Etobicoke–Lakeshore))	2022-06-16	Email	Hydro One emailed the staff of Etobicoke - Lakes meeting regarding the Etobicoke Greenway proje Commencement. Purpose of the meeting is to pu and respond to questions.
Legislative Assembly of Ontario Ministry of Energy	Stacie Korjenevitch - Legislative Assembly of Ontario (Executive Assistant (Etobicoke Centre)) Zachary Zarnett-Klein - Ministry of Energy (Senior Advisor, Communications and Caucus Relations)	2022-06-16	Meeting	Hydro One had a meeting with the Etobicoke-Ce advance of releasing the Notice of Commenceme on the project, listen to feedback and respond to
Legislative Assembly of Ontario	Michelle Telfeyan - Legislative Assembly of Ontario (Executive Assistant (Etobicoke North))	2022-06-17	Meeting	Hydro One had a meeting with the Premier of Or the Notice of Commencement. Purpose of the m to feedback and respond to questions.
Toronto and Region Conservation Authority (TRCA)	Madison Antonangeli - Toronto and Region Conservation Authority (TRCA) (Planner) Sharon Lingertat - Toronto and Region Conservation Authority (TRCA) (Senior Planner, Infrastructure Planning and Permits)	2022-06-23	Email	The Toronto and Region Conservation Authority They provided two dates (July 15 , July 28) during meet.
Legislative Assembly of Ontario	Kinga Surma - Legislative Assembly of Ontario (MPP (Etobicoke Centre)) Stacie Korjenevitch - Legislative Assembly of Ontario (Executive Assistant (Etobicoke Centre))	2022-06-23	Email	Hydro One emailed the Member of Provincial Pa Commencement for the Etobicoke Greenway pro
of Ontario	Michelle Telfeyan - Legislative Assembly of Ontario (Executive Assistant (Etobicoke North)) Sharon Lingertat - Toronto and Region Conservation Authority (TRCA) (Senior Planner, Infrastructure Planning and Permits)	2022-06-23 2022-06-24	Email Email	Hydro One emailed the Member of Provincial Pa share the Notice of Commencement for the Etob Hydro One emailed the Toronto and Region Cons Commencement for the Etobicoke Greenway Pro

and Region Conservation Authority (TRCA) to provide a

keshore Member of Provincial Parliament to schedule a roject in advance of issuing the Notice of provide an update on the project, listen to feedback

Center Member of Provincial Parliament (MPP) in ement. Purpose of the meeting is to provide an update d to questions.

Ontario's Constituency Office in advance of releasing e meeting is to provide an update on the project, listen

ity (TRCA) emailed Hydro One to schedule a site visit. ring the month of July that TRCA staff were available to

Parliament for Etobicoke Center to share the Notice of project.

Parliament for Etobicoke North constituency office to tobicoke Greenway project.

onservation Authority (TRCA) to provide the Notice of Project.

Organisations	Stakeholders	Date	Type of communication	Summary
Toronto and Region Conservation Authority (TRCA) Toronto Hydro- Electric System Ltd. (THESL)	Amee Patel - Toronto Hydro-Electric System Ltd. (THESL) (Sr. IT Project Manager) Patrick McDonnell - Toronto Hydro-Electric System Ltd. (THESL) Sharon Lingertat - Toronto and Region Conservation Authority (TRCA) (Senior Planner, Infrastructure Planning and Permits) TPUCC Circulation Toronto Hydro - Toronto Hydro-Electric System Ltd. (THESL)	2022-06-27	Email	Toronto Hydro-Electric System Ltd. emailed inte Authority (Utility Circulations) to provide the Not chain.
Toronto and Region Conservation Authority (TRCA)	Ralph Toninger - Toronto and Region Conservation Authority (TRCA) (Associate Director, Restoration and Resource Management)	2022-06-28	Email	Hydro One emailed the Toronto and Region Cons Restoration and Resource Management to conne information for a slide deck specific to the TRCA Hydro One noted that they wanted to get the pa appreciated as soon as someone on the TRCA tea and validity of information within the area.
Beth Kapusta Design Excellence Consulting Toronto and Region Conservation Authority (TRCA)	Alexander Schuler - Toronto and Region Conservation Authority (TRCA) (Associate Director, Property, Assets and Risk Management) Anil Wijesooriya - Toronto and Region Conservation Authority (TRCA) (Director - Restoration and Infrastructure) Beth Kapusta - Beth Kapusta Design Excellence Consulting (Principal) Beth Williston - Toronto and Region Conservation Authority (TRCA) (Associate Director) Brad Stephens - Toronto and Region Conservation Authority (TRCA) (Senior Manager, Planning Ecology) Konain Sajid - Toronto and Region Conservation Authority (TRCA) (Director - Policy Planning) Lisa Turnbull - Toronto and Region Conservation Authority (TRCA) (Director - Policy Planning) Lisa Turnbull - Toronto and Region Conservation Authority (TRCA) (Associate Director, Professional Services) Nancy Gaffney - Toronto and Region Conservation Authority (TRCA) (Waterfront Specialist) Ralph Toninger - Toronto and Region Conservation Authority (TRCA) (Jirector - Development and Region Conservation Authority (TRCA) (Girector - Development and Region Conservation Authority (TRCA) (Senior Planla - Toronto and Region Conservation Authority (TRCA) (Senior Planla - Toronto and Region Conservation Authority (TRCA) (Director - Development and Engineering Services) Sharon Lingertat - Toronto and Region Conservation Authority (TRCA) (Senior Planner, Infrastructure Planning and Permits) Shauna Fernandes - Toronto and Region Conservation Authority (TRCA) (Senior Ecologist) Suzanne Bevan - Toronto and Region Conservation Authority (TRCA) (Senior Kamkowski - Toronto and Region Conservation Authority (TRCA) (Senior Manager - Planning & Permits) Victoria Kramkowski - Toronto and Region Conservation Authority (TRCA) (Government and Community Relations Specialist)	2022-06-28	Email	Hydro One emailed the Toronto and Region Cons June 16. Hydro One provided notice of Commun Information Session on July 21.
Ministry of the Environment, Conservation and Parks (MECP)	EA Notification Central Region - Ministry of the Environment, Conservation and Parks (MECP) (General Mailbox)	2022-06-29	Email	Hydro One emailed the Ministry of the Environm Notice of Commencement for the Etobicoke Gre

nternal staff and the Toronto and Region Conservation Notice of Commencement. Hydro One was cc'd on email

onservation Authority (TRCA) Associate Director of nnect them with the relevant contact to verify CA lands for the Hydro One Etobicoke Greenway Project. panels to the printers soon and that feedback would be team might be able to provide comment on priorities

onservation Authority to provide meeting minutes from nunity Open Houses on July 6 and 14 and a Virtual

nment, Conservation and Parks (MECP) to provide the Greenway Project.

Organisations	Stakeholders	Date	Type of communication	Summary
Toronto and Region Conservation Authority (TRCA)	Lisa Turnbull - Toronto and Region Conservation Authority (TRCA) (Associate Director, Professional Services)	2022-07-04	Email	Hydro One emailed the Toronto and Region Con the TRCA to share on social media.
Toronto and Region Conservation Authority (TRCA) Toronto Hydro- Electric System Ltd. (THESL)	 Amee Patel - Toronto Hydro-Electric System Ltd. (THESL) (Sr. IT Project Manager) Madison Antonangeli - Toronto and Region Conservation Authority (TRCA) (Planner) Patrick McDonnell - Toronto Hydro-Electric System Ltd. (THESL) Sharon Lingertat - Toronto and Region Conservation Authority (TRCA) (Senior Planner, Infrastructure Planning and Permits) 	2022-07-05	Email	Toronto Hydro emailed Dillon Consulting, Toron Hydro Utility Relocations to request Toronto Hyd
Toronto and Region Conservation Authority (TRCA)	Sharon Lingertat - Toronto and Region Conservation Authority (TRCA) (Senior Planner, Infrastructure Planning and Permits)	2022-07-05	Email	Hydro One emailed the Toronto and Region Con information regarding the Etobicoke Greenway I
Toronto and Region Conservation Authority (TRCA)	Sharon Lingertat - Toronto and Region Conservation Authority (TRCA) (Senior Planner, Infrastructure Planning and Permits)	2022-07-06	Email	Toronto and Region Conservation Authority ema Toronto Hydro.
Legislative Assembly of Ontario	Kinga Surma - Legislative Assembly of Ontario (MPP (Etobicoke Centre)) Stacie Korjenevitch - Legislative Assembly of Ontario (Executive Assistant (Etobicoke Centre))	2022-07-12	Meeting	Hydro One had a meeting with the Member of P discuss the Etobicoke Greenway Project. Hydro after the Open Houses to establish next steps if
Beth Kapusta Design Excellence Consulting Toronto and Region Conservation Authority (TRCA)	Beth Kapusta - Beth Kapusta Design Excellence Consulting (Principal) John Stille - Toronto and Region Conservation Authority (TRCA) (Manager) Karen McDonald - Toronto and Region Conservation Authority (TRCA) (Senior Manager, Ecosystem Management - Restoration and Resource Management) Madison Antonangeli - Toronto and Region Conservation Authority (TRCA) (Planner) Sharon Lingertat - Toronto and Region Conservation Authority (TRCA) (Senior Planner, Infrastructure Planning and Permits)	2022-07-15	Meeting	Hydro One hosted a sit visit for the Toronto and Etobicoke Greenway project site and further und maintenance and budgeting post-project and ma and north of Eglinton.
Toronto and Region Conservation Authority (TRCA)	John Stille - Toronto and Region Conservation Authority (TRCA) (Manager) Katie Turnbull - Toronto and Region Conservation Authority (TRCA) (Senior Project Manager, Ecosystem Management) Leila Forsyth - Toronto and Region Conservation Authority (TRCA) Madison Antonangeli - Toronto and Region Conservation Authority (TRCA) (Planner) Ralph Toninger - Toronto and Region Conservation Authority (TRCA) (Associate Director, Restoration and Resource Management) Sharon Lingertat - Toronto and Region Conservation Authority (TRCA) (Senior Planner, Infrastructure Planning and Permits) Tammy Duong - Toronto and Region Conservation Authority (TRCA) (Planning Ecologist) Victoria Kramkowski - Toronto and Region Conservation Authority (TRCA) (Government and Community Relations Specialist)		Email	The Toronto and Region Conservation Authority opportunities for the Etobicoke Greenway Proje

onservation Authority (TRCA) to provide information for

onto and Region Conseration Authority, and Toronto Hydro-Electric System Limited (THESL) input.

onservation Authority to ask if they require additional ay Project.

mailed Hydro One to state that they will follow up with

f Provincial Parliament (MPP) for Etobicoke Centre to ro One was instructed to reach out to the MPP office if their is public concern.

nd Region Conservation Authority (TRCA) to view the understand the project. They discussed concerns for made environmental observations about Mimico Creek

ity emailed Hydro One to provide a PDF of restoration oject.

Organisations	Stakeholders	Date	Type of communication	Summary
Toronto and Region Conservation Authority (TRCA)	John Stille - Toronto and Region Conservation Authority (TRCA) (Manager) Katie Turnbull - Toronto and Region Conservation Authority (TRCA) (Senior Project Manager, Ecosystem Management) Leila Forsyth - Toronto and Region Conservation Authority (TRCA) Madison Antonangeli - Toronto and Region Conservation Authority (TRCA) (Planner) Ralph Toninger - Toronto and Region Conservation Authority (TRCA) (Associate Director, Restoration and Resource Management) Sharon Lingertat - Toronto and Region Conservation Authority (TRCA) (Senior Planner, Infrastructure Planning and Permits) Tammy Duong - Toronto and Region Conservation Authority (TRCA) (Planning Ecologist) Victoria Kramkowski - Toronto and Region Conservation Authority (TRCA) (Government and Community Relations Specialist)		Email	Hydro One emailed the Toronto and Region Con review the document of restoration activities for requested the contact information of the Geoter
Toronto and Region Conservation Authority (TRCA)	Corey Wells - Toronto and Region Conservation Authority (TRCA) (Senior Project Manager, Project Management Office) John Stille - Toronto and Region Conservation Authority (TRCA) (Manager) Katie Turnbull - Toronto and Region Conservation Authority (TRCA) (Senior Project Manager, Ecosystem Management) Leila Forsyth - Toronto and Region Conservation Authority (TRCA) Lisa Turnbull - Toronto and Region Conservation Authority (TRCA) (Associate Director, Professional Services) Madison Antonangeli - Toronto and Region Conservation Authority (TRCA) (Planner) Ralph Toninger - Toronto and Region Conservation Authority (TRCA) (Associate Director, Restoration and Region Conservation Authority (TRCA) (Senior Planner, Restoration and Region Conservation Authority (TRCA) (Senior Planner, Infrastructure Planning and Permits) Tammy Duong - Toronto and Region Conservation Authority (TRCA) (Planning Ecologist) Victoria Kramkowski - Toronto and Region Conservation Authority (TRCA) (Government and Community Relations Specialist)		Email	The Toronto and Region Conservation Authority survey indicating their availability to attend a Me to line up a site visit to The Meadoway and look corridor and buffers and setbacks that are in pla
Toronto and Region Conservation Authority (TRCA)	Corey Wells - Toronto and Region Conservation Authority (TRCA) (Senior Project Manager, Project Management Office)	2022-07-21	Email	Hydro One emailed the Toronto and Region Con the Project Management Office regarding geote Mimico Creek and another regulated area up to any feedback for the program and if there are ar for possible future permitting or other issues wit
Toronto and Region Conservation Authority (TRCA)	Corey Wells - Toronto and Region Conservation Authority (TRCA) (Senior Project Manager, Project Management Office) Madison Antonangeli - Toronto and Region Conservation Authority (TRCA) (Planner)	2022-07-21	Email	The Toronto and Region Conservation Authority staff member who is currently assigned to the Et any next steps related to subsurface activities wi

onservation Authority (TRCA) to state that they will for the Etobicoke Greenway Project. Hydro One stechnical staff member at the TRCA.

ity (TRCA) emailed Hydro One to invite them to fill out a Meadoway site walk. They noted that there was interest ok closer at the current meadow plants within the hydro place.

onservation Authority (TRCA) Senior Project Manager of otechnical work within the corridor. This work bisects to the north of Eglinton Ave. Hydro One was looking for any specific requirements for geo-tech within the areas within the regulated areas.

ity (TRCA) emailed Hydro One to connect them with a e Etobicoke Greenway project and can assist you with within the TRCAs regulatory limit.

Organisations	Stakeholders	Date	Type of communication	Summary
Toronto and Region Conservation Authority (TRCA)	Corey Wells - Toronto and Region Conservation Authority (TRCA) (Senior Project Manager, Project Management Office) Madison Antonangeli - Toronto and Region Conservation Authority (TRCA) (Planner)	2022-07-21	Email	Hydro One emailed the Toronto and Region Con the Project Management Office regarding the co inquired whether there are any TRCA-specific re regulated areas for the line. They also inquired a form part of the project.
Ministry of Tourism, Culture and Sport (MTCS)	Laura Hatcher - Ministry of Tourism, Culture and Sport (MTCS) (Heritage Planner - Heritage Planning Unit)	2022-07-22	Email	The Ministry Citizenship and Multiculturalism (N comments on the Etobicoke Greenway Project.
	Alexander Schuler - Toronto and Region Conservation Authority (TRCA) (Associate Director, Property, Assets and Risk Management) Anil Wijesooriya - Toronto and Region Conservation Authority (TRCA) (Director - Restoration and Infrastructure) Beth Kapusta - Beth Kapusta Design Excellence Consulting (Principal) Brad Stephens - Toronto and Region Conservation Authority (TRCA) (Senior Manager, Planning Ecology) Konain Sajid - Toronto and Region Conservation Authority (TRCA) Laurie Nelson - Toronto and Region Conservation Authority (TRCA) (Director - Policy Planning) Lisa Turnbull - Toronto and Region Conservation Authority (TRCA) (Associate Director, Professional Services) Nancy Gaffney - Toronto and Region Conservation Authority (TRCA) (Government and Community Relations Specialist) Ralph Toninger - Toronto and Region Conservation Authority (TRCA) (Director - Development and Region Conservation Authority (TRCA) (Senior Phalla - Toronto and Region Conservation Authority (TRCA) (Government and Community Relations Specialist) Ralph Toninger - Toronto and Region Conservation Authority (TRCA) (Director - Development and Engineering Services) Sharon Lingertat - Toronto and Region Conservation Authority (TRCA) (Director - Development and Engineering Services) Sharon Lingertat - Toronto and Region Conservation Authority (TRCA) (Senior Planner, Infrastructure Planning and Permits) Shauna Fernandes - Toronto and Region Conservation Authority (TRCA) (Senior Ecologist) Suzanne Bevan - Toronto and Region Conservation Authority (TRCA) (Senior Manager - Planning & Permits) Tammy Duong - Toronto and Region Conservation Authority (TRCA) (Planning Ecologist) Victoria Kramkowski - Toronto and Region Conservation Authority (TRCA) (Planning Ecologist)	2022-07-22	Email	The Toronto and Region Conservation Authority minutes from their quarterly meeting that was h One staff that had attended and noted that any should be sent over to finalize the agenda.
Toronto and Region Conservation Authority (TRCA)	Madison Antonangeli - Toronto and Region Conservation Authority (TRCA) (Planner) Sharon Lingertat - Toronto and Region Conservation Authority (TRCA) (Senior Planner, Infrastructure Planning and Permits)	2022-07-28	Email	The Toronto and Region Conservation Authority receipt of the Geotechnical Specification report the Hydro Corridor on July 21, 2022. They noted between Hydro One and Conservation Ontario w outlined in the MOU document should be follow staff can begin the review process of the boreho

onservation Authority (TRCA) Senior Project Manager of comparison of the technical scope of the work. They requirements for geotechnical work within the d about potential public corridor amenities that may

(MCM) emailed Dillon Consulting to provide their

ity emailed Hydro One to provide them with the meeting s held on June 16th. They asked for the title of Hydro ny agenda items prior to the next meeting (August 17)

ity emailed Hydro One to inform them that staff were in ort for the proposed borehole investigation works within ed that a Memorandum of Understanding (MOU) o was finalized in July 2021, and that the process owed. They posed four questions to be answered before shole investigation works.

Organisations	Stakeholders	Date	Type of communication	Summary
Beth Kapusta Design Excellence Consulting City of Toronto Toronto and Region Conservation Authority (TRCA)	Beth Kapusta - Beth Kapusta Design Excellence Consulting (Principal) Bill Snodgrass - City of Toronto John Stille - Toronto and Region Conservation Authority (TRCA) (Manager) Katie Turnbull - Toronto and Region Conservation Authority (TRCA) (Senior Project Manager, Ecosystem Management) Madison Antonangeli - Toronto and Region Conservation Authority (TRCA) (Planner) Nancy Gaffney - Toronto and Region Conservation Authority (TRCA) (Waterfront Specialist) Sharon Lingertat - Toronto and Region Conservation Authority (TRCA) (Senior Planner, Infrastructure Planning and Permits) Zack Carlan - Toronto and Region Conservation Authority (TRCA)	2022-07-28	Email	The Toronto Region and Conservation Authority response to the Notice of Commencement. The interest, recommendations, and assessment of r
Excellence Consulting City of Toronto Toronto and Region Conservation Authority (TRCA)	Beth Kapusta - Beth Kapusta Design Excellence Consulting (Principal) John Stille - Toronto and Region Conservation Authority (TRCA) (Manager) Katie Turnbull - Toronto and Region Conservation Authority (TRCA) (Senior Project Manager, Ecosystem Management) Madison Antonangeli - Toronto and Region Conservation Authority (TRCA) (Planner) Nancy Gaffney - Toronto and Region Conservation Authority (TRCA) (Government and Community Relations Specialist) Sharon Lingertat - Toronto and Region Conservation Authority (TRCA) (Senior Planner, Infrastructure Planning and Permits) Zack Carlan - Toronto and Region Conservation Authority (TRCA)	2022-07-28	Email	The Toronto and Region Conservation Authority to the Notice of Commencement for the Etobico 'The Living City Policies and noted that they have of this project's Environmental Assessment. The Program and Policy Areas (Natural System, Susta additional detail provided regarding assessment submission requirements and review fees.
Toronto and Region Conservation Authority (TRCA)	Sharon Lingertat - Toronto and Region Conservation Authority (TRCA) (Senior Planner, Infrastructure Planning and Permits)	2022-08-10	Email	An automatic email response was received from advising that they are out of office and will retur
	EA Notification Central Region - Ministry of the Environment, Conservation and Parks (MECP) (General Mailbox)	2022-08-10	Email	Dillon Consulting emailed the Ministry of the Environmentation to particpate in Community Walks and project.

ity (TRCA) emailed Hydro One to provide a letter in ne TRCA provided details regarding their areas of of route alternatives.

ity (TRCA) emailed Hydro One to provide their response icoke Greenway Project. The TRCA identified their 2014 ave numerous commenting roles relative to the review he TRCA identified areas of interest including: TRCA istainability) and Provincial Program Areas. There was ent of alternatives, recommended contact points,

om the Toronto and Region Conservation Authority turn August 15.

Environment, Conservation and Parks to provide an and Community Workshops for the Etobicoke Greenway

Organisations	Stakeholders	Date	Type of communication	Summary
Beth Kapusta Design	Alexander Schuler - Toronto and Region Conservation Authority (TRCA) (Associate Director, Property, Assets and Risk Management) Anil Wijesooriya - Toronto and Region Conservation Authority (TRCA) (Director - Restoration and Infrastructure) Beth Kapusta - Beth Kapusta Design Excellence Consulting (Principal) Beth Williston - Toronto and Region Conservation Authority (TRCA) (Associate Director) Brad Stephens - Toronto and Region Conservation Authority (TRCA) (Senior Manager, Planning Ecology) John Stille - Toronto and Region Conservation Authority (TRCA) (Manager) Konain Sajid - Toronto and Region Conservation Authority (TRCA) (Laurie Nelson - Toronto and Region Conservation Authority (TRCA) (Director - Policy Planning) Lisa Turnbull - Toronto and Region Conservation Authority (TRCA) (Associate Director, Professional Services) Madison Antonangeli - Toronto and Region Conservation Authority (TRCA) (Planner) Nancy Gaffney - Toronto and Region Conservation Authority (TRCA) (Government and Community Relations Specialist) Ralph Toninger - Toronto and Region Conservation Authority (TRCA) (Associate Director, Restoration and Resource Management) Sameer Dhalla - Toronto and Region Conservation Authority (TRCA) (Director - Development and Engineering Services) Sharon Lingertat - Toronto and Region Conservation Authority (TRCA) (Senior Planner, Infrastructure Planning and Permits) Suzanne Bevan - Toronto and Region Conservation Authority (TRCA) (Senior Manager - Planning & Permits)	2022-08-10	Email	The Toronto and Region Conservation Authority drafted agenda for their upcoming quarterly mee meeting minutes from their Meeting in June 202
Legislative Assembly of Ontario	Tammy Duong - Toronto and Region Conservation Authority (TRCA) Michelle Telfeyan - Legislative Assembly of Ontario (Executive Assistant (Etobicoke North))	2022-08-10	Email	Hydro One emailed the constituency office for the North tto provide an update on the July Open Ho invitation to participate in the upcoming Commu
Ministry of the Environment, Conservation and Parks (MECP)	Trevor Bell - Ministry of the Environment, Conservation and Parks (MECP) (Environmental Resource Planner & EA Coordinator - Air, Pesticides & Environmental Planning, Technical Support Section - Central Region)	2022-08-12	Email	Dillon Consulting (Dillon) emailed the Ministry of that the Notice of Commencement was sent on J

ty (TRCA) emailed Hydro One to provide them with the neeting on Wednesday, August 17 at 11:00 AM. The 022 were included in the email.

r the Member of Provincial Parliament for Etobicoke Houses and feedback heard to date, and shared an munity Walks and Community Workshops.

y of the Environment, Conservation and Parks to note on June 29. Dillon re-attached the original email.

Organisations	Stakeholders	Date	Type of communication	Summary
Beth Kapusta Design	Beth Kapusta - Beth Kapusta Design Excellence Consulting (Principal)	2022-08-17	Meeting	Hydro One hosted a meeting for the Toronto an
Excellence Consulting	Brad Stephens - Toronto and Region Conservation Authority (TRCA)			discussions on possible partnerships, permitting
Toronto and Region	(Senior Manager, Planning Ecology)			Greenway Project.
Conservation	John Stille - Toronto and Region Conservation Authority (TRCA) (Manager)			
Authority (TRCA)	Konain Sajid - Toronto and Region Conservation Authority (TRCA)			
	Lisa Turnbull - Toronto and Region Conservation Authority (TRCA)			
	(Associate Director, Professional Services)			
	Madison Antonangeli - Toronto and Region Conservation Authority (TRCA)			
	(Planner)			
	Nancy Gaffney - Toronto and Region Conservation Authority (TRCA)			
	(Waterfront Specialist)			
	Ralph Toninger - Toronto and Region Conservation Authority (TRCA)			
	(Associate Director, Restoration and Resource Management)			
	Sameer Dhalla - Toronto and Region Conservation Authority (TRCA)			
	(Director - Development and Engineering Services)			
	Sharon Lingertat - Toronto and Region Conservation Authority (TRCA)			
	(Senior Planner, Infrastructure Planning and Permits)			
	Tammy Duong - Toronto and Region Conservation Authority (TRCA)			
	(Planning Ecologist)			
	Victoria Kramkowski - Toronto and Region Conservation Authority (TRCA)			
	(Government and Community Relations Specialist)			
Toronto and Region	Corinna Thomassen-Darby - Toronto and Region Conservation Authority	2022-08-19	Email	The Toronto and Region Conservation Authority
Conservation	(TRCA) (Planner)			received the complete first submission of the Et
Authority (TRCA)	Madison Antonangeli - Toronto and Region Conservation Authority (TRCA)			noted that they understand that Hydro One is pr
,,,,,,,,,,,,,,,,,,,,,,,,,,,,,,,,,,,,,,,	(Planner)			the west side of 10 Haliburton Avenue, within th
				there won't be any tree removals associated wit
Beth Kapusta Design	Beth Kapusta - Beth Kapusta Design Excellence Consulting (Principal)	2022-08-25	Email	The Toronto and Region Conservation Authority
Excellence Consulting	Madison Antonangeli - Toronto and Region Conservation Authority (TRCA)			had received their invitation to upcoming comm
Toronto and Region	(Planner)			had attended a site walk on July 15 and a future
Conservation	Sharon Lingertat - Toronto and Region Conservation Authority (TRCA)			attending upcoming walks or workshops. They n
Authority (TRCA)	(Senior Planner, Infrastructure Planning and Permits)			materials from the community workshops.
	Zack Carlan - Toronto and Region Conservation Authority (TRCA)			
Toronto and Region	Corinna Thomassen-Darby - Toronto and Region Conservation Authority	2022-08-29	Email	The Toronto and Region Conservation Authority
Conservation	(TRCA) (Planner)			document that identified standard best practice
Authority (TRCA)	Madison Antonangeli - Toronto and Region Conservation Authority (TRCA)			response to a screening request for a Hydro One
	(Planner)			Authorities to conduct borehole investigation we
	Sharon Lingertat - Toronto and Region Conservation Authority (TRCA)			
	(Senior Planner, Infrastructure Planning and Permits)			
Legislative Assembly	Michelle Telfeyan - Legislative Assembly of Ontario (Executive Assistant	2022-09-14	Email	Hydro One emailed the constituency office for the
of Ontario	(Etobicoke North))			North to provide a letter that will be delivered to

and Region Conservation Authority (TRCA) to continue ng & other issues of mutual interest for the Etobicoke

ity (TRCA) emailed Hydro One to inform them that they Etobicoke Greenway Project on August 16, 2022. They proposing to undertake borehole investigation work on the Hydro Corridor. They wanted confirmation that with this project.

ty (TRCA) emailed Hydro One to inform them that they munity walks and workshops. The TRCA noted that they re site walk is scheduled. As such, TRCA staff will not be r noted that they would like to receive presentation

ity (TRCA) emailed Hydro One to provide them with a ces for the Etobicoke Greenway Project. This was in One Application for Permission from Conservation works located west of Haliburton Avenue.

r the Member of Provincial Parliament for Etobicoke I to residents in their electoral district.

Organisations	Stakeholders	Date	Type of communication	Summary
Toronto and Region Conservation Authority (TRCA)	Corey Wells - Toronto and Region Conservation Authority (TRCA) (Senior Project Manager, Project Management Office) John Stille - Toronto and Region Conservation Authority (TRCA) (Manager) Karen McDonald - Toronto and Region Conservation Authority (TRCA) (Senior Manager, Ecosystem Management - Restoration and Resource Management) Katie Turnbull - Toronto and Region Conservation Authority (TRCA) (Senior Project Manager, Ecosystem Management) Sharon Lingertat - Toronto and Region Conservation Authority (TRCA) (Senior Planner, Infrastructure Planning and Permits)	2022-09-16	Meeting	Hydro One hosted a meeting for the Toronto and Meadoway. Any details and lessons learned forn Greenway Project.
City of Toronto South Eatonville Residents Association Toronto and Region Conservation Authority (TRCA)	Harri Somanlall - South Eatonville Residents Association (Chair) Irene Jones Mark Grimes - City of Toronto (Councillor, Etobicoke-Lakeshore) Mary Campbell - City of Toronto (Senior Policy Advisor, Planning - Councillor Grimes (Etobicoke-Lakeshore)) Paula Fletcher - City of Toronto (Councillor, Toronto-Danforth) Peter Morris Stephen Holyday - City of Toronto (Councillor, Etobicoke Centre) Toronto and Region Conservation Authority (TRCA)	2022-09-19	Email	A member of the South Eatonville Residents Ass Etobicoke Centre Councillor to thank them for co supportive of the community amenities propose and off-leash areas for dogs.
Toronto and Region Conservation Authority (TRCA)	Corey Wells - Toronto and Region Conservation Authority (TRCA) (Senior Project Manager, Project Management Office) Emily Thomas - Toronto and Region Conservation Authority (TRCA) Johanna Kyte - Toronto and Region Conservation Authority (TRCA) (Senior Manager, Government & Community Relations) John Stille - Toronto and Region Conservation Authority (TRCA) (Manager) Karen McDonald - Toronto and Region Conservation Authority (TRCA) (Manager) (Senior Manager, Ecosystem Management - Restoration and Resource Management) Katie Turnbull - Toronto and Region Conservation Authority (TRCA) (Senior Project Manager, Ecosystem Management) Leila Forsyth - Toronto and Region Conservation Authority (TRCA) Lisa Turnbull - Toronto and Region Conservation Authority (TRCA) (Associate Director, Professional Services) Ralph Toninger - Toronto and Region Conservation Authority (TRCA) (Associate Director, Restoration and Resource Management) Sharon Lingertat - Toronto and Region Conservation Authority (TRCA) (Senior Planner, Infrastructure Planning and Permits)		Email	The Toronto and Region Conservation Authority Meadoway. They wanted to provide some backg research, seed mixes and monitoring reports.
Toronto and Region Conservation Authority (TRCA)	John Stille - Toronto and Region Conservation Authority (TRCA) (Manager)	2022-10-11	Email	The Toronto and Region Conservation Authority a call. They noted that they had completed their starting to map what they found. The TRCA requ preliminary mapping as there might be a rough p

and Region Conservation Authority (TRCA) to discuss the orm this project are to be applied for the Etobicoke

Association (SERA) emailed Hydro One and Ward 2 r community consultation. SERA stated that they are osed which include pollinator gardens, pedestrian trails

ity (TRCA) emailed Hydro One following a site visit at The ckground information tied to The Meadoway's past

ity (TRCA) emailed Hydro One to follow up on scheduling eir site walk to identify restoration opportunities and are equested any information that might help with our sh plan or trail desire line that might help.

Organisations	Stakeholders	Date	Type of communication	Summary
Beth Kapusta Design	Alexander Schuler - Toronto and Region Conservation Authority (TRCA)	2022-10-27	Email	The Toronto and Region Conservation Authority
Excellence Consulting	(Associate Director, Property, Assets and Risk Management)			from their meeting on August 17, 2022, and the
Toronto and Region	Anil Wijesooriya - Toronto and Region Conservation Authority (TRCA)			November 2, 2022.
Conservation	(Director - Restoration and Infrastructure)			
Authority (TRCA)	Beth Kapusta - Beth Kapusta Design Excellence Consulting (Principal)			
	Beth Williston - Toronto and Region Conservation Authority (TRCA)			
	(Associate Director)			
	Brad Stephens - Toronto and Region Conservation Authority (TRCA)			
	(Senior Manager, Planning Ecology)			
	Johanna Kyte - Toronto and Region Conservation Authority (TRCA) (Senior			
	Manager, Government & Community Relations)			
	John Stille - Toronto and Region Conservation Authority (TRCA) (Manager)			
	Katie Turnbull - Toronto and Region Conservation Authority (TRCA)			
	(Senior Project Manager, Ecosystem Management)			
	Konain Sajid - Toronto and Region Conservation Authority (TRCA)			
	Laurie Nelson - Toronto and Region Conservation Authority (TRCA)			
	(Director - Policy Planning)			
	Lisa Turnbull - Toronto and Region Conservation Authority (TRCA)			
	(Associate Director, Professional Services)			
	Madison Antonangeli - Toronto and Region Conservation Authority (TRCA)	l.		
	(Planner)			
	Nancy Gaffney - Toronto and Region Conservation Authority (TRCA)			
	(Government and Community Relations Specialist)			
	Ralph Toninger - Toronto and Region Conservation Authority (TRCA)			
	(Associate Director, Restoration and Resource Management)			
	Sameer Dhalla - Toronto and Region Conservation Authority (TRCA)			
	(Director - Development and Engineering Services)			
	Shardha Jayaraman - Toronto and Region Conservation Authority (TRCA)			

ity (TRCA) emailed Hydro One with the Meeting Minutes he Meeting Agenda for their upcoming meeting on

Organisations	Stakeholders	Date	Type of communication	Summary
Beth Kapusta Design	Beth Kapusta - Beth Kapusta Design Excellence Consulting (Principal) Beth Williston - Toronto and Region Conservation Authority (TRCA) (Associate Director) Brad Stephens - Toronto and Region Conservation Authority (TRCA) (Senior Manager, Planning Ecology) Lisa Turnbull - Toronto and Region Conservation Authority (TRCA) (Associate Director, Professional Services) Madison Antonangeli - Toronto and Region Conservation Authority (TRCA) (Planner) Nancy Gaffney - Toronto and Region Conservation Authority (TRCA) (Waterfront Specialist) Ralph Toninger - Toronto and Region Conservation Authority (TRCA) (Associate Director, Restoration and Resource Management) Sameer Dhalla - Toronto and Region Conservation Authority (TRCA) (Director - Development and Engineering Services) Shardha Jayaraman - Toronto and Region Conservation Authority (TRCA) (Administrative Planning Technician) Sharon Lingertat - Toronto and Region Conservation Authority (TRCA) (Senior Planner, Infrastructure Planning and Permits) Tammy Duong - Toronto and Region Conservation Authority (TRCA) (Planning Ecologist) Victoria Kramkowski - Toronto and Region Conservation Authority (TRCA) (Government and Community Relations Specialist)	2022-11-02	Meeting	Hydro One hosted a meeting for the Toronto and discussions about the Etobicoke Greenway Proje opportunities.
Legislative Assembly of Ontario	Michelle Telfeyan - Legislative Assembly of Ontario (Executive Assistant (Etobicoke North))	2022-11-08	Email	Hydro One emailed the constituency office for the North to schedule a virtual briefing in advance of share an update on the project, present a prelime corridor to be enjoyed by the community once the and listen to feedback.
Legislative Assembly of Ontario	Michelle Telfeyan - Legislative Assembly of Ontario (Executive Assistant (Etobicoke North))	2022-11-10	Email	Hydro One emailed the constituency office for the North to confirm availability for briefing.
Legislative Assembly of Ontario	Michelle Telfeyan - Legislative Assembly of Ontario (Executive Assistant (Etobicoke North))	2022-11-14	Meeting	Hydro One held a meeting for the Legislative Ass Community Open Houses. During the meeting H preliminary concept of the shared vision for rein once the project has been completed, respond t
Legislative Assembly of Ontario	Doug Ford - Legislative Assembly of Ontario (MPP (Etobicoke North)) Michelle Telfeyan - Legislative Assembly of Ontario (Executive Assistant (Etobicoke North))	2022-12-06	Email	Hydro One emailed the constituency office for the North to provide an update on the November Opprovide details about the virtual open house.

and Region Conservation Authority (TRCA) to continue oject, permitting, and potential partnership

r the Member of Provincial Parliament for Etobicoke e of the second round of Community Open Houses to liminary concept of the shared vision for reimagining the e the project has been completed, respond to questions

the Member of Provincial Parliament for Etobicoke

Assembly of Ontario in advance of the November g Hydro One shared an update on the project, present a eimagining the corridor to be enjoyed by the community d to questions and listen to feedback.

r the Member of Provincial Parliament for Etobicoke Open Houses, share feedback heard to date, and

Organisations	Stakeholders	Date	Type of communication	Summary
Toronto and Region Conservation Authority (TRCA)	Brad Stephens - Toronto and Region Conservation Authority (TRCA) (Senior Manager, Planning Ecology) Johanna Kyte - Toronto and Region Conservation Authority (TRCA) (Senior Manager, Government & Community Relations) John Stille - Toronto and Region Conservation Authority (TRCA) (Manager) Katie Turnbull - Toronto and Region Conservation Authority (TRCA) (Senior Project Manager, Ecosystem Management) Ralph Toninger - Toronto and Region Conservation Authority (TRCA) (Associate Director, Restoration and Resource Management) Sharon Lingertat - Toronto and Region Conservation Authority (TRCA) (Senior Planner, Infrastructure Planning and Permits) Victoria Kramkowski - Toronto and Region Conservation Authority (TRCA) (Government and Community Relations Specialist)		Meeting	Hydro One hosted a meeting for the Toronto an overall agreement for restoration projects that o
Toronto and Region Conservation Authority (TRCA)	Brad Stephens - Toronto and Region Conservation Authority (TRCA) (Senior Manager, Planning Ecology) Emily Thomas - Toronto and Region Conservation Authority (TRCA) Johanna Kyte - Toronto and Region Conservation Authority (TRCA) (Senior Manager, Government & Community Relations) John Stille - Toronto and Region Conservation Authority (TRCA) (Manager) Katie Turnbull - Toronto and Region Conservation Authority (TRCA) (Manager) Katie Turnbull - Toronto and Region Conservation Authority (TRCA) (Senior Project Manager, Ecosystem Management) Ralph Toninger - Toronto and Region Conservation Authority (TRCA) (Associate Director, Restoration and Resource Management) Sharon Lingertat - Toronto and Region Conservation Authority (TRCA) (Senior Planner, Infrastructure Planning and Permits) Victoria Kramkowski - Toronto and Region Conservation Authority (TRCA) (Government and Community Relations Specialist)	2022-12-13	Email	The Toronto and Region Conservation Authority meeting to discuss partnership opportunities an link to example agreements that could apply. Ba approach might be similar to the "Toronto Mast Template".
Infrastructure Ontario (IO)	David Chang - Infrastructure Ontario (IO) (Environmental Manager, Procurement and Program Management) Infrastructure Ontario (IO) Isabella Guy - Infrastructure Ontario (IO) Jeff Giffen - Infrastructure Ontario (IO) (Manager, Communications) Valerie Naso - Infrastructure Ontario (IO) (Co-op, Environmental Management)	2023-01-24	Meeting	Hydro One hosted a meeting with Infrastructure partnerships and licensing agreements. The action One sharing a lookahead schedule of engagement as the next project touch point.
Infrastructure Ontario (IO)	David Chang - Infrastructure Ontario (IO) (Environmental Manager, Procurement and Program Management) Isabella Guy - Infrastructure Ontario (IO) Jeff Giffen - Infrastructure Ontario (IO) (Manager, Communications) Mark Carafa - Infrastructure Ontario (IO) (Director, Hydro Lands Transactions) Valerie Naso - Infrastructure Ontario (IO) (Co-op, Environmental Management)	2023-01-24	Email	Hydro One staff forwarded a meeting invite to s meeting invite included an agenda of touchpoin

and Region Conservation Authority (TRCA) to discuss an at can be used throughout TRCA jurisdiction.

ity (TRCA) emailed Hydro One to follow up on their and potential agreement scenarios. The TRCA provided a Based on their discussion, they noted that the best aster Servicing Agreement" and "Letter Agreement

ure Ontario. They discussed consultation activities, ction items resulting from the meeting included Hydro nent activities for awareness and a meeting to be set up

o staff from Infrastructure Ontario and Hydro One. The bints with Infrastructure Ontario.

Organisations	Stakeholders	Date	Type of communication	Summary
Ministry of	Jason White - Ministry of Transportation (MTO) (Manager - Engineering,	2023-02-09	Email	Hydro One emailed the Ministry of Transportation
Transportation (MTO)	Central Region)			Greenway Project and the associated Environme
	Paul Nunes - Ministry of Transportation (MTO) (Senior Project Manager -			prior to the completion of the EA process, that H
	Corridor Management West)			and discuss next steps for works where it may in
Ministry of	Anthea Lau - Ministry of Transportation (MTO) (Engineering Intern EDP,	2023-02-09	Email	Staff from the Ministry of Transportation emaile
Transportation (MTO)	MTO Central Region)			throughout the Environmental Assessment proce
	Christian Singh - Ministry of Transportation (MTO) (Advisor, Director)			
Ministry of	Anthea Lau - Ministry of Transportation (MTO) (Engineering Intern EDP,	2023-02-09	Email	Hydro One emailed staff from the Ministry of Tra
Transportation (MTO)	MTO Central Region)			draft Environmental Study Report for the project
	Christian Singh - Ministry of Transportation (MTO) (Advisor, Director)			the report is ready for review. They also noted the
				crossing of the transmission lines across Highway
Ministry of	Anthea Lau - Ministry of Transportation (MTO) (Engineering Intern EDP,	2023-02-09	Email	Staff from the Ministry of Transportation emaile
Transportation (MTO)	MTO Central Region)			on the project.
	Christian Singh - Ministry of Transportation (MTO) (Advisor, Director)			
Ministry of	Anthea Lau - Ministry of Transportation (MTO) (Engineering Intern EDP,	2023-02-13	Email	Staff from the Ministry of Transportation emaile
Transportation (MTO)	MTO Central Region)			regarding the Etobicoke Greenway Project.
	Christian Singh - Ministry of Transportation (MTO) (Advisor, Director)			
Ministry of	Anthea Lau - Ministry of Transportation (MTO) (Engineering Intern EDP,	2023-02-13	Email	Hydro One emailed Staff from the Ministry of Tr
Transportation (MTO)	MTO Central Region)			specifications for the Etobicoke Greenway Proje
	Christian Singh - Ministry of Transportation (MTO) (Advisor, Director)			
Ministry of	Anthea Lau - Ministry of Transportation (MTO) (Engineering Intern EDP,	2023-02-13	Email	Staff from the Ministry of Transportation emaile
Transportation (MTO)				details.
	Christian Singh - Ministry of Transportation (MTO) (Advisor, Director)			
Ministry of	Anthea Lau - Ministry of Transportation (MTO) (Engineering Intern EDP,	2023-02-15	Email	Hydro One emailed staff from the Ministry of Tra
Transportation (MTO)	MTO Central Region)			Transformer Station.
	Christian Singh - Ministry of Transportation (MTO) (Advisor, Director)			
Ministry of	Anthea Lau - Ministry of Transportation (MTO) (Engineering Intern EDP,	2023-02-15	Email	Staff from the Ministry of Transportation emaile
Transportation (MTO)	MTO Central Region)			method for the Islington project and inquired ab
	Christian Singh - Ministry of Transportation (MTO) (Advisor, Director)			
Ministry of	Anthea Lau - Ministry of Transportation (MTO) (Engineering Intern EDP,	2023-02-16	Email	Hydro One emailed staff from the Ministry of Tra
Transportation (MTO)	MTO Central Region)			details over Highway 401.
	Christian Singh - Ministry of Transportation (MTO) (Advisor, Director)			
Ministry of	Anthea Lau - Ministry of Transportation (MTO) (Engineering Intern EDP,	2023-02-16	Email	Staff from the Ministry of Transportation emaile
Transportation (MTO)	- · ·			details have been finalized for the Etobicoke Gre
	Christian Singh - Ministry of Transportation (MTO) (Advisor, Director)			

ation (MTO) to provide details about the Etobicoke mental Assessment (EA) process. Hydro One noted that It Hydro One will answer any questions about the project v interact with MTO interests.

iled Hydro One to inform them that they will assist them ocess and answer any questions that arise.

Transportation to inform that they will be releasing a ect. They noted that the Ministry will be notified when d that will also be engaging with the Ministry for the way 401.

iled Hydro One to thank them for keeping them updated

iled Hydro One with questions and clarifications

Transportation to provide information on installation ject.

iled Hydro One to thank them for providing project

Transportation to provide details about the Richview

iled Hydro One about a micro-tunneling installation about the method for the Etobicoke Greenway Project.

Transportation to inform them about construction

iled Hydro One to keep them updated once construction Greenway Project.

Appendix C5 Municipal Government and Agencies Record of Consultation



Organisations	Stakeholders	Date	Type of communication	Summary
City of Toronto	Brian Klochko - City of Toronto (Administrative Assistant - Etobicoke North) Michael Ford - City of Toronto (Ward 1 Councillor for Etobicoke North)	2022-03-25	Email	Hydro One emailed the Ward 1 Etobicoke North Etobicoke Greenway Project in order to share his engagement plan over the next several months,
City of Toronto	Mark Grimes - City of Toronto (Councillor, Etobicoke-Lakeshore) Mary Campbell - City of Toronto (Senior Policy Advisor, Planning - Councillor Grimes (Etobicoke-Lakeshore))	2022-03-25	Email	Hydro One emailed the Ward 3 Etobicoke Lakes Etobicoke Greenway Project in order to share his engagement plan over the next several months,
City of Toronto	Calum MacMillan - City of Toronto (Councillor Assistant - Ward 2 (Etobicoke Centre)) Stephen Holyday - City of Toronto (Councillor, Etobicoke Centre)	2022-03-25	Email	Hydro One emailed the Office for the Councillor briefing for the Etobicoke Greenway Project in o approach and engagement plan over the next se questions.
City of Toronto	Calum MacMillan - City of Toronto (Councillor Assistant - Ward 2 (Etobicoke Centre)) Stephen Holyday - City of Toronto (Councillor, Etobicoke Centre)	2022-03-25	Email	The Office of the Ward 2 Councillor for Etobicok availability and requested that more information
City of Toronto	Calum MacMillan - City of Toronto (Councillor Assistant - Ward 2 (Etobicoke Centre)) Stephen Holyday - City of Toronto (Councillor, Etobicoke Centre)	2022-03-28	Email	Hydro One emailed the Office of the Councillor of date for a meeting.
City of Toronto	Brian Klochko - City of Toronto (Administrative Assistant - Etobicoke North) Debora Pak Michael Ford - City of Toronto (Ward 1 Councillor for Etobicoke North) Trent Jennett - City of Toronto (Policy and Communications Advisor, Councillor Milczyn (Etobicoke North))	2022-03-28	Email	The Office of the Ward 1 Councilor for Etobicoke out to schedule a briefing. The MPP's Office advi Constituency Assistant and suggested a date and
City of Toronto	Brian Klochko - City of Toronto (Administrative Assistant - Etobicoke North) Debora Pak Michael Ford - City of Toronto (Ward 1 Councillor for Etobicoke North) Trent Jennett - City of Toronto (Policy and Communications Advisor, Councillor Milczyn (Etobicoke North))	2022-03-28	Email	Hydro One emailed the Ward 1 Councillor for Ete
City of Toronto	 Brian Klochko - City of Toronto (Administrative Assistant - Etobicoke North) Debora Pak - City of Toronto (Constituency Relations - Ward 1 (Etobicoke North)) Michael Ford - City of Toronto (Ward 1 Councillor for Etobicoke North) Trent Jennett - City of Toronto (Policy and Communications Advisor, Councillor Milczyn (Etobicoke North)) 	2022-03-28	Email	The Office of the Ward 1-Etobicoke North Counc briefing.

th Councilor to schedule a virtual briefing for the high level project details, outreach approach and ns, listen to feedback and respond to questions.

eshore Councilor to schedule a virtual briefing for the high level project details, outreach approach and his, listen to feedback and respond to questions.

or of Ward 2-Etobicoke Centre to schedule a virtual n order to share high level project details, outreach several months, listen to feedback and respond to

oke Centre emailed Hydro One to state the Councillor's ion about the project in preparation for the briefing.

r of Ward 2-Etobicoke Centre to confirm a time and

oke North emailed Hydro One to thank them for reaching dvised that the meeting can be scheduled with the and time.

Etobicoke North to confirm availability for briefing.

incillor emailed Hydro One to confirm availability for

Organisations	Stakeholders	Date	Type of communication	Summary
City of Toronto	Brian Klochko - City of Toronto (Administrative Assistant - Etobicoke North) Debora Pak Michael Ford - City of Toronto (Ward 1 Councillor for Etobicoke North) Trent Jennett - City of Toronto (Policy and Communications Advisor, Councillor Milczyn (Etobicoke North))	2022-03-28	Email	Hydro One emailed the Ward 1 Councillor for Eta them that a calendar invite will be shared.
City of Toronto	Aaron Prance - City of Toronto (Policy Advisor) Kim Edgar - City of Toronto (Chief of Staff (Etobicoke-Lakeshore)) Mark Grimes - City of Toronto (Councillor, Etobicoke-Lakeshore)	2022-03-30	Email	The Office of the Councillor of Ward 3-Etobicoke briefing offer and provided dates and times that
City of Toronto	Trent Jennett - City of Toronto (Policy and Communications Advisor, Councillor Milczyn (Etobicoke North))	2022-04-01	Meeting	Hydro One had a meeting with Ward 1 Etobicoke approach and engagement plan over the next se questions. The Ward 1 Councillor shared positive uses of the hydro corridor.
City of Toronto	Kim Edgar - City of Toronto (Chief of Staff (Etobicoke-Lakeshore)) Mark Grimes - City of Toronto (Councillor, Etobicoke-Lakeshore) Mary Campbell - City of Toronto (Senior Policy Advisor, Planning - Councillor Grimes (Etobicoke-Lakeshore))	2022-04-05	Meeting	Hydro One had a meeting with the Ward 3 Coun outreach approach and engagement plan over th respond to questions.
City of Toronto	Luke Robertson - City of Toronto (Chief of Staff, Office of the Mayor)	2022-05-03	Meeting	Hydro One had a meeting with the City of Toron share project details, outreach approach and en feedback and respond to questions.
City of Toronto	Calum MacMillan - City of Toronto (Councillor Assistant - Ward 2 (Etobicoke Centre)) Stephen Holyday - City of Toronto (Councillor, Etobicoke Centre)	2022-06-08	Email	Hydro One emailed the City of Toronto Ward 2 E briefing meeting in advance of releasing the Not provide an update on the project, listen to feed
City of Toronto	Aaron Prance - City of Toronto (Policy Advisor) Kim Edgar - City of Toronto (Chief of Staff (Etobicoke-Lakeshore)) Mark Grimes - City of Toronto (Councillor, Etobicoke-Lakeshore)	2022-06-08	Email	Hydro One emailed City of Toronto Ward 3 Etob briefing meeting in advance of releasing the Not provide an update on the project, listen to feed
City of Toronto	Calum MacMillan - City of Toronto (Councillor Assistant - Ward 2 (Etobicoke Centre)) Stephen Holyday - City of Toronto (Councillor, Etobicoke Centre)	2022-06-08	Email	The Office of the Councillor for Ward 2 - Etobico Councillor's availability for a briefing.
City of Toronto	Mary Campbell - City of Toronto (Senior Policy Advisor, Planning - Councillor Grimes (Etobicoke-Lakeshore))	2022-06-14	Meeting	Hydro One had a meeting with the City of Toron Etobicoke Greenway Project. Purpose of the me over the next months, listen to feedback and res
City of Toronto	Daniel Fleming - City of Toronto (Senior Policy Advisor - Ward 1 (Etobicoke North)) Mark Grimes - City of Toronto (Councillor, Etobicoke-Lakeshore) Mary Campbell - City of Toronto (Senior Policy Advisor, Planning - Councillor Grimes (Etobicoke-Lakeshore))	2022-06-20	Email	Hydro One emailed the City of Toronto Ward 3 E of Commencement for the Etobicoke Greenway

Etobicoke North to confirm their meeting and to inform

ke Lakeshore emailed Hydro One to thank them for the at the Councillor is available.

oke North Councillor share project details, outreach several months, listen to feedback and respond to ive feedback regarding public outreach and secondary

uncillor Etobicoke Lakeshore to share project details, r the next several months, listen to feedback and

onto Mayor's staff regarding the Etobicoke Greenway to engagement plan over the next several months, listen to

2 Etobicoke Centre Councillor to schedule a virtual otice of Commencement. Purpose of the meeting is to edback and respond to questions.

obicoke Lakeshore Councillor to to schedule a virtual otice of Commencement. Purpose of the meeting is to edback and respond to questions.

coke Centre emailed Hydro One to provide the

onto Ward 1 Etobicoke North Councillor regarding the neeting was to provide details around what to expect respond to questions.

3 Etobicoke Lakeshore Councillor to provide the Notice ay Project.

Organisations	Stakeholders	Date	Type of communication	Summary
Organisations John G. Althouse Middle School Martingrove Collegiate Institute St. Gregory Catholic School Toronto Catholic District School Board (TCDSB) Toronto District School Board (TDSB)	Stakeholders Alison Vicente - Toronto District School Board (TDSB) Angela Nardiaddesa - Toronto District School Board (TDSB) Dan MacLean - Toronto District School Board (TDSB) (School Board Trustee - Ward 2) Erin Altosaar - Toronto District School Board (TDSB) Harpreet Gill - Toronto District School Board (TDSB) (School Trustee Ward 1) Joe Pannozzo - St. Gregory Catholic School (Principal) John G. Althouse Middle School Markus De Domenico - Toronto Catholic District School Board (TCDSB) (School Trustee Ward 2) Martingrove Collegiate Institute - Martingrove Collegiate Institute Parkfield Junior School - Toronto District School Board (TDSB) (Princess Margaret Junior School - Toronto District School Board (TDSB) (Princess Margaret Junior School) Sandra Figliomeni - Toronto Catholic District School Board (TCDSB) (Principle (Our Lady Peace Catholic School)) Wedgewood Junior School - Toronto District School Board (TDSB)	2022-06-24	Type of communication Email	Summary Hydro One emailed the Toronto District School I provide the Notice of Commencement for the E
Toronto District School Board (TDSB)	Tanya Hazelton - Toronto District School Board (TDSB) (Principal - Rosethorn Junior School)	2022-06-24	Email	Hydro One emailed Rosethorn Junior School the Greenway Project and offered to schedule a virt outreach approach and engagement plan over the respond to questions.
City of Toronto	Gayle Bursey - City of Toronto (Director Healthy Public Policy)	2022-06-28	Email	Hydro One emailed the City of Toronto Director for the Etobicoke Greenway Project.
City of Toronto	Joanne Figliano-scott - City of Toronto (Associate Director Public Health)	2022-06-28	Email	Hydro One emailed the City of Toronto Associat Commencement for the Etobicoke Greenway Pr
Beth Kapusta Design Excellence Consulting City of Toronto	Beth Kapusta - Beth Kapusta Design Excellence Consulting (Principal) Christina Iacovino - City of Toronto (Director - Client and Business Services)	2022-06-30	Email	Hydro One emailed the City of Toronto to provid
City of Toronto	Christina Iacovino - City of Toronto (Director - Client and Business Services)	2022-06-30	Email	Hydro One emailed the City of Toronto to provid
City of Toronto	Christine Arezes - City of Toronto (Councillor Assistant - Ward 2 (Etobicoke Centre))	2022-07-14	Event (hosted)	An in-person Community Open House was held (two in-person and one virtual meeting), with th to learn more about the project, listen to feedba Hydro One shared details about the Project need rebuilding and energizing the line (including vego
City of Toronto	Christina Iacovino - City of Toronto (Director - Client and Business Services) Donna Kovachis - City of Toronto (Director - Parks) Jennifer Hyland - City of Toronto (Transportation Planner, Transportation Services)	2022-07-25	Meeting	Hydro One hosted a meeting for the City of Torc provide project details.

ol Board and Toronto District Catholic School Board to Etobicoke Greenway Project.

he Notice of Commencement for the Etobicoke irtual briefing to share high level project details, r the next several months, listen to feedback and

or of Healthy Public Policy the Notice of Commencement

ate Director of Public Health the Notice of Project.

vide the Etobicoke Greenway Design Panels.

vide the Etobicoke Greenway Design Panels.

Id on July, 14, 2022. This was the first of three meetings the intent of providing stakeholders with an opportunity black and respond to questions. During the meeting, eed, the Class EA process, reimagining the corridor, the egetation requirements), and next steps.

pronto to introduce the Etobicoke Greenway Project and

Organisations	Stakeholders	Date	Type of communication	Summary
Beth Kapusta Design	 Beth Kapusta - Beth Kapusta Design Excellence Consulting (Principal) Bill Snodgrass - City of Toronto John Stille - Toronto and Region Conservation Authority (TRCA) (Manager) Katie Turnbull - Toronto and Region Conservation Authority (TRCA) (Senior Project Manager, Ecosystem Management) Madison Antonangeli - Toronto and Region Conservation Authority (TRCA) (Planner) Nancy Gaffney - Toronto and Region Conservation Authority (TRCA) (Waterfront Specialist) Sharon Lingertat - Toronto and Region Conservation Authority (TRCA) (Senior Planner, Infrastructure Planning and Permits) Zack Carlan - Toronto and Region Conservation Authority (TRCA) 		Email	The Toronto Region and Conservation Authority response to the Notice of Commencement. The interest, recommendations, and assessment of r
Beth Kapusta Design Excellence Consulting City of Toronto Toronto and Region Conservation Authority (TRCA)	Beth Kapusta - Beth Kapusta Design Excellence Consulting (Principal) John Stille - Toronto and Region Conservation Authority (TRCA) (Manager) Katie Turnbull - Toronto and Region Conservation Authority (TRCA) (Senior Project Manager, Ecosystem Management) Madison Antonangeli - Toronto and Region Conservation Authority (TRCA) (Planner) Nancy Gaffney - Toronto and Region Conservation Authority (TRCA) (Government and Community Relations Specialist) Sharon Lingertat - Toronto and Region Conservation Authority (TRCA) (Senior Planner, Infrastructure Planning and Permits) Zack Carlan - Toronto and Region Conservation Authority (TRCA)		Email	The Toronto and Region Conservation Authority to the Notice of Commencement for the Etobico 'The Living City Policies and noted that they have of this project's Environmental Assessment. The Program and Policy Areas (Natural System, Susta additional detail provided regarding assessment submission requirements and review fees.
City of Toronto South Eatonville Residents Association	Christine Arezes - City of Toronto (Councillor Assistant - Ward 2 (Etobicoke Centre)) Irene Jones - South Eatonville Residents Association Kathryn O'Connor - First Nations Major Project Coalition	2022-08-04	Email	Hydro One emailed an invitation to members of of Toronto for upcoming community walks and w
City of Toronto	Mary Campbell - City of Toronto (Senior Policy Advisor, Planning - Councillor Grimes (Etobicoke-Lakeshore))	2022-08-10	Email	Hydro One emailed Ward 3-Etobicoke Lakeshore Houses and feedback heard to date, and shared Community Walks and Community Workshops.
City of Toronto	Brian Klochko - City of Toronto (Administrative Assistant - Etobicoke North) Trent Jennett - City of Toronto (Policy and Communications Advisor, Councillor Milczyn (Etobicoke North))	2022-08-10	Email	The Constituency Assistant for the Councillor of them for keeping their office updated on the cur Councillor currently in place, but they are set to They stated that they can confirm with the inter- regarding the project.

ity (TRCA) emailed Hydro One to provide a letter in ne TRCA provided details regarding their areas of of route alternatives.

ity (TRCA) emailed Hydro One to provide their response icoke Greenway Project. The TRCA identified their 2014 ave numerous commenting roles relative to the review he TRCA identified areas of interest including: TRCA istainability) and Provincial Program Areas. There was ent of alternatives, recommended contact points,

of the public, South Eaton Residents Groups and the City d workshops.

ore Councillor to provide an update on the July Open ed an invitation to participate in the upcoming

of Ward 1-Etobicoke North emailed Hydro One to thank current status of the project. They noted that there is no to have an interim Councillor in place by August 15th. erim Councillor if they would be interested in a briefing

Organisations	Stakeholders	Date	Type of communication	Summary
City of Toronto	Becky Katz - City of Toronto (Manager of Cycling and Pedestrian Projects) James Nowlan - City of Toronto (Executive Director of Environment & Climate) Janie Romoff - City of Toronto (Parks, Forestry & Recreation, General Manager) Jennifer Hyland - City of Toronto (Transportation Planner, Transportation Services)	2022-08-10	Email	Hydro One emailed the City of Toronto Parks, Fo
City of Toronto	Brian Klochko - City of Toronto (Administrative Assistant - Etobicoke North) Rose Milczyn - City of Toronto (Councillor, Etobicoke North) Trent Jennett - City of Toronto (Policy and Communications Advisor, Councillor Milczyn (Etobicoke North))	2022-08-19	Email	Hydro One emailed the City of Toronto Ward 1 E update on the Community Walks and feedback H participate in the upcoming Community Worksh
City of Toronto	Mary Campbell - City of Toronto (Senior Policy Advisor, Planning - Councillor Grimes (Etobicoke-Lakeshore))	2022-08-19	Email	Hydro One emailed Ward 3-Etobicoke Lakeshor Walks and feedback heard to date, and shared a Community Workshops.
City of Toronto	Christine Arezes - City of Toronto (Councillor Assistant - Ward 2 (Etobicoke Centre))	2022-08-25	Email	Hydro One sent a reminder email invitation to a upcoming community workshops.
City of Toronto	Diane Di Iorio - City of Toronto (Constituency Relations - Etobicoke North)	2022-09-01	Email	The City of Toronto Ward 1 Etobicoke North Cou availbility for a meeting and stated that they will
City of Toronto	Diane Di Iorio - City of Toronto (Constituency Relations - Etobicoke North) Rose Milczyn - City of Toronto (Councillor, Etobicoke North)	2022-09-14	Email	Hydro One emailed the City of Toronto's Ward 1 attending a meeting with the Hydro One team. H residents. Hydro One noted that no action is req owners early in the project.
City of Toronto Toronto Transit Commission (TTC)	Diane Di Iorio - City of Toronto (Constituency Relations - Etobicoke North) Rose Milczyn - City of Toronto (Councillor, Etobicoke North)	2022-09-14	Email	The City of Toronto Ward 1 Etobicoke North Interproviding a briefing and inquired about addition
City of Toronto South Eatonville	Harri Somanlall - South Eatonville Residents Association (Chair) Mark Grimes - City of Toronto (Councillor, Etobicoke-Lakeshore) Mary Campbell - City of Toronto (Senior Policy Advisor, Planning - Councillor Grimes (Etobicoke-Lakeshore)) Paula Fletcher - City of Toronto (Councillor, Toronto-Danforth) Peter Morris Stephen Holyday - City of Toronto (Councillor, Etobicoke Centre) Toronto and Region Conservation Authority (TRCA)	2022-09-19	Email	A member of the South Eatonville Residents Ass Etobicoke Centre Councillor to thank them for co supportive of the community amenities propose and off-leash areas for dogs.
City of Toronto	Christina Iacovino - City of Toronto (Director - Client and Business Services) Donna Kovachis - City of Toronto (Director - Parks)	2022-09-29	Meeting	Hydro One hosted a meeting for the City of Toro corridor", amenities and further City discussions consultation and engagement with the public ov
City of Toronto	Christina Iacovino - City of Toronto (Director - Client and Business Services) Donna Kovachis - City of Toronto (Director - Parks)	2022-09-29	Email	Hydro One emailed the City of Toronto's Directo they will receive an updated version of the draft Greenway Project.
City of Toronto	Christina Iacovino - City of Toronto (Director - Client and Business Services) Donna Kovachis - City of Toronto (Director - Parks)	2022-09-29	Email	Hydro One emailed the City of Toronto's Directo Etobicoke Greenway Project.

Forestry and Recreation Manager to provide an y Walks and Community Workshops.

1 Etobicoke North Interim Councillor to provide an k heard to date, and shared a reminder invitation to shops.

ore Councillor to provide an update on the Community d a reminder invitation to participate in the upcoming

a members of the public and the City of Toronto for

councillor's office emailed Hydro One to confirm their vill provide a meeting invite.

1 Etobicoke North Councillor to thank them for . Hydro One provided a notice that will be delivered to equired and this notice is to engage with property

nterim Councillor emailed Hydro One to thank them for onal uses within the corridor.

ssociation (SERA) emailed Hydro One and Ward 2 community consultation. SERA stated that they are sed which include pollinator gardens, pedestrian trails

pronto to provide an overview of the "reimagined ns. Hydro One completed their latest round of over the summer.

ctor of Client and Business Services to inform them that aft plan for proposed design materials for the Etobicoke

ctor of Client and Business Services the design for the

Organisations	Stakeholders	Date	Type of communication	Summary
City of Toronto	Christine Arezes - City of Toronto (Councillor Assistant - Ward 2 (Etobicoke Centre))	2022-11-02	Email	Hydro One emailed an invitation to members of Open Houses (November 16 and 17). Invitation i opportunity to re-imagine the corridor and mate
City of Toronto	Becky Katz - City of Toronto (Manager of Cycling and Pedestrian Projects) James Nowlan - City of Toronto (Executive Director of Environment & Climate) Janie Romoff - City of Toronto (Parks, Forestry & Recreation, General Manager) Jennifer Hyland - City of Toronto (Transportation Planner, Transportation Services)	2022-11-04	Email	Dillon Consulting emailed an invitation to City of upcoming Community Workshops (November 16
Toronto District School Board (TDSB)	Parkfield Junior School - Toronto District School Board (TDSB)	2022-11-04	Email	Hydro One emailed an invitation to Parkfield Jun Community Open Houses (November 16 and 17) details about the project, Class EA process, prelin materials shared to date.
City of Toronto	Desiree Liu - City of Toronto (Planner - Community Planning, Etobicoke- York)	2022-11-04	Email	A City of Toronto Planner emailed Hydro One to 17.
City of Toronto	Matt Cook - City of Toronto (Director of Operations - Etobicoke- Lakeshore)	2022-11-06	Email	A staff member of Ward 3 Councillor for Etobico availability for briefing.
City of Toronto	Christina Iacovino - City of Toronto (Director - Client and Business Services) Donna Kovachis - City of Toronto (Director - Parks)	2022-11-10	Meeting	Hydro One hosted a meeting for the City of Toro upcoming engagement events on November 16 environmental assessment. The City of Toronto I agreement for the Etobicoke Greenway trail. Fur
City of Toronto	Amber Morley - City of Toronto (Councillor, Etobicoke-Lakeshore) Matt Cook - City of Toronto (Director of Operations - Etobicoke- Lakeshore)	2022-11-15	Email	The Etobicoke-Lakeshore Councillor's office ema and time.
City of Toronto	Amber Morley - City of Toronto (Councillor, Etobicoke-Lakeshore) Matt Cook - City of Toronto (Director of Operations - Etobicoke- Lakeshore)	2022-11-16	Email	Hydro One emailed the Office of the Etobicoke-L calendar invite.
City of Toronto	Amber Morley - City of Toronto (Councillor, Etobicoke-Lakeshore) Matt Cook - City of Toronto (Director of Operations - Etobicoke- Lakeshore)	2022-11-17	Meeting	Hydro One had a briefing with Ward 3 Etobicoke Greenway Project. Purpose of the briefing was to present the preliminary concept for reimaging th questions.
City of Toronto	Desiree Liu - City of Toronto (Planner - Community Planning, Etobicoke- York) Kathryn O'Connor - First Nations Major Project Coalition	2022-11-17	Email	Hydro One emailed members of the public to th upcoming meeting. Hydro One provided them w
City of Toronto South Eatonville Residents Association	Al Rezoski - City of Toronto (Manager - Community Planning - North York District (West Section; Wards 6, 8, 15)) Desiree Liu - City of Toronto (Planner - Community Planning, Etobicoke- York) General Public Irene Jones - South Eatonville Residents Association	2022-11-17	Event (hosted)	Hydro One conducted a Community Open House community open houses to provide an update o proposed line design, construction activities, pot

of the public for the upcoming November Community n included details about the project, Class EA process, aterials shared to date.

of Toronto Staff to provide logistical details for 16 and 17).

unior School for the upcoming two in-person L7) and offered a virtual briefing. Invitation included eliminary concept for reimaging the corridor, and

to register for Community Open House #2 on November

coke Lakeshore emailed Hydro One to confirm

pronto to discuss reimagining the Corridor opportunities, L6 and 17 and the project schedule for the to has agreed to the idea of a shared maintenance Further opportunities and details were discussed.

nail Hydro One to confirm their scheduled briefing date

e-Lakeshore Councillor to confirm that they've shared a

ke-Lakeshore Councillor regarding the Etobicoke s to share an update about the project, Class EA process, the corridor, understand feedback, and respond to

thank them for confirming their attendance for an with details on time and location.

use on November 17, 2022. This was the second of two e on the project including the Class EA process, potential project impacts and proposed mitigations.

Municipal Staff and Agencies - Record of Consultation

Organisations	Stakeholders	Date	Type of communication	Summary
Toronto District School Board (TDSB)	Alison Vicente - Toronto District School Board (TDSB)	2022-11-23	Email	Hydro One emailed Toronto District School Boar week of November 28 to share more details abo included details about the project, Class EA proc corridor.
Toronto District School Board (TDSB)	Erin Altosaar - Toronto District School Board (TDSB)	2022-11-23	Email	Hydro One emailed Toronto District School Boar week of November 28 to share more details abo included details about the project, Class EA proc corridor.
Toronto District School Board (TDSB)	Alison Gaymes San Vicente - Toronto District School Board (TDSB) (Superintendent)	2022-11-23	Email	Hydro One emailed Toronto District School Boa week of November 28 to share more details abo included details about the project, Class EA proc corridor.
Toronto District School Board (TDSB)	Patrick Nunziata - Toronto District School Board (TDSB) (School Board Trustee - Ward 3)	2022-11-25	Email	Hydro One emailed Toronto District School Boa week of November 28 to share more details abo included details about the project, Class EA proc corridor.
Toronto District School Board (TDSB)	Dan MacLean - Toronto District School Board (TDSB) (School Board Trustee - Ward 2)	2022-11-25	Email	Hydro One emailed Toronto District School Boar week of November 28 to share more details abo included details about the project, Class EA proc corridor.
Toronto District School Board (TDSB)	Dennis Hastings - Toronto District School Board (TDSB) (School Board Trustee - Ward 1)	2022-11-25	Email	Hydro One emailed Toronto District School Boar week of November 28 to share more details abo included details about the project, Class EA proc corridor.
Toronto District School Board (TDSB)	Dennis Hastings - Toronto District School Board (TDSB) (School Board Trustee - Ward 1)	2022-11-26	Email	Toronto District School Board Ward 1 Trustee er schedule a briefing.
Toronto District School Board (TDSB)	Mary Kokinakis - Toronto District School Board (TDSB) (Administrative Assistant - Sustainability, Facility Services and Planning)	2022-11-28	Email	Staff from the Toronto District School Board em
Toronto District School Board (TDSB)	Mary Kokinakis - Toronto District School Board (TDSB) (Administrative Assistant - Sustainability, Facility Services and Planning)	2022-11-29	Email	Hydro One emailed Staff from the Toronto Distr
Toronto District School Board (TDSB)	Mary Kokinakis - Toronto District School Board (TDSB) (Administrative Assistant - Sustainability, Facility Services and Planning)	2022-11-30	Email	Staff from the Toronto District School Board em meeting link for December 8.
City of Toronto	Amanda Da Costa - City of Toronto (Executive Assistant – Ward 1 (Etobicoke North))	2022-12-07	Meeting	Hydro One held a meeting to brief the Ward 1 E Transformer Station and Line Project. Hydro On status of route selection options and anticipated Etobicoke Greenway Project, including details a imagine the corridor. Hydro One committed to
Toronto District School Board (TDSB)	Dan MacLean - Toronto District School Board (TDSB) (School Board Trustee - Ward 2) Kristen Evers - Toronto District School Board (TDSB) (Green Projects Team Leader) Richard Christie - Toronto District School Board (TDSB) (Senior Manager, Sustainability)	2022-12-08	Meeting	Hydro One held a briefing with the Toronto Dist purpose of the briefing was to share an update (EA) process, present the preliminary concept for respond to questions.

oard Superintendent to schedule a virtual briefing the about the project and understand feedback. Invitation rocess, and preliminary concept for reimaging the

bard Superintendent to schedule a virtual briefing the about the project and understand feedback. Invitation rocess, and the preliminary concept for reimaging the

oard Superintendent to schedule a virtual briefing the about the project and understand feedback. Invitation rocess, and the preliminary concept for reimaging the

bard Ward 3 Trustee to schedule a virtual briefing the about the project and understand feedback. Invitation rocess, and the preliminary concept for reimaging the

oard Ward 2 Trustee to schedule a virtual briefing the about the project and understand feedback. Invitation rocess, and the preliminary concept for reimaging the

bard Ward 1 Trustee to schedule a virtual briefing the about the project and understand feedback. Invitation rocess, and the preliminary concept for reimaging the

emailed Hydro One that they will be in touch to

emailed Hydro One to schedule a meeting.

strict School Board to share a Zoom meeting link.

emailed Hydro One confirming that they had sent a

1 Etobicoke-North Councillor's office on the Islington One provided information on the need for the project, ted impacts. Hydro One also provided an update on the s about preserving vegetation and opportunities to reto provide updates as work progresses on both projects.

istrict School Board and Ward 2 School Trustee. The re about the project, Class Environmental Assessment r for reimagining the corridor, understand feedback, and

Appendix C6 Elected Officials Record of Consultation



Organisations	Stakeholders	Date	Type of communication	Summary
Legislative Assembly of Ontario	Doug Ford - Legislative Assembly of Ontario (Premier)	2022-03-03	Meeting	Hydro One a meeting with the Premier's Office r the meeting was to share high level project deta next several months, listen to feedback and resp
City of Toronto	Brian Klochko - City of Toronto (Administrative Assistant - Etobicoke North) Michael Ford - City of Toronto (Ward 1 Councillor for Etobicoke North)	2022-03-25	Email	Hydro One emailed the Ward 1 Etobicoke North Etobicoke Greenway Project in order to share hi engagement plan over the next several months,
City of Toronto	Mark Grimes - City of Toronto (Councillor, Etobicoke-Lakeshore) Mary Campbell - City of Toronto (Senior Policy Advisor, Planning - Councillor Grimes (Etobicoke-Lakeshore))	2022-03-25	Email	Hydro One emailed the Ward 3 Etobicoke Lakesl Etobicoke Greenway Project in order to share hi engagement plan over the next several months,
City of Toronto	Calum MacMillan - City of Toronto (Councillor Assistant - Ward 2 (Etobicoke Centre)) Stephen Holyday - City of Toronto (Councillor, Etobicoke Centre)	2022-03-25	Email	Hydro One emailed the Office for the Councillor briefing for the Etobicoke Greenway Project in o approach and engagement plan over the next se questions.
City of Toronto	Calum MacMillan - City of Toronto (Councillor Assistant - Ward 2 (Etobicoke Centre)) Stephen Holyday - City of Toronto (Councillor, Etobicoke Centre)	2022-03-25	Email	The Office of the Ward 2 Councillor for Etobicok availability and requested that more information
City of Toronto	Calum MacMillan - City of Toronto (Councillor Assistant - Ward 2 (Etobicoke Centre)) Stephen Holyday - City of Toronto (Councillor, Etobicoke Centre)	2022-03-28	Email	Hydro One emailed the Office of the Councillor of the councillor of date for a meeting.
City of Toronto	Brian Klochko - City of Toronto (Administrative Assistant - Etobicoke North) Debora Pak Michael Ford - City of Toronto (Ward 1 Councillor for Etobicoke North) Trent Jennett - City of Toronto (Policy and Communications Advisor, Councillor Milczyn (Etobicoke North))	2022-03-28	Email	The Office of the Ward 1 Councilor for Etobicoke out to schedule a briefing. The MPP's Office advi Constituency Assistant and suggested a date and
City of Toronto	Brian Klochko - City of Toronto (Administrative Assistant - Etobicoke North) Debora Pak Michael Ford - City of Toronto (Ward 1 Councillor for Etobicoke North) Trent Jennett - City of Toronto (Policy and Communications Advisor, Councillor Milczyn (Etobicoke North))	2022-03-28	Email	Hydro One emailed the Ward 1 Councillor for Et
City of Toronto	Brian Klochko - City of Toronto (Administrative Assistant - Etobicoke North) Debora Pak - City of Toronto (Constituency Relations - Ward 1 (Etobicoke North)) Michael Ford - City of Toronto (Ward 1 Councillor for Etobicoke North) Trent Jennett - City of Toronto (Policy and Communications Advisor, Councillor Milczyn (Etobicoke North))	2022-03-28	Email	The Office of the Ward 1-Etobicoke North Counc briefing.

e regarding the Richview to Manby project. Purpose of etails, outreach approach and engagement plan over the espond to questions.

th Councilor to schedule a virtual briefing for the high level project details, outreach approach and is, listen to feedback and respond to questions.

eshore Councilor to schedule a virtual briefing for the high level project details, outreach approach and as, listen to feedback and respond to questions.

or of Ward 2-Etobicoke Centre to schedule a virtual n order to share high level project details, outreach several months, listen to feedback and respond to

oke Centre emailed Hydro One to state the Councillor's ion about the project in preparation for the briefing.

r of Ward 2-Etobicoke Centre to confirm a time and

oke North emailed Hydro One to thank them for reaching dvised that the meeting can be scheduled with the and time.

Etobicoke North to confirm availability for briefing.

incillor emailed Hydro One to confirm availability for

City of Toronto	Brian Klochko - City of Toronto (Administrative Assistant - Etobicoke North)	2022-03-28	Email	Hydro One emailed the Ward 1 Councillor for E
	Debora Pak Michael Ford - City of Toronto (Ward 1 Councillor for Etobicoke North) Trent Jennett - City of Toronto (Policy and Communications Advisor, Councillor Milczyn (Etobicoke North))			them that a calendar invite will be shared.
City of Toronto	Stephen Holyday - City of Toronto (Councillor, Etobicoke Centre)	2022-03-28	Email	The Office of the Councillor for Ward 2 - Etobic Councillor would like to discuss, including the tr technical requirements.
City of Toronto	Stephen Holyday - City of Toronto (Councillor, Etobicoke Centre)	2022-03-28	Email	Hydro One emailed the Office of the Councillor informing Hydro One of what they would like to
City of Toronto	Aaron Prance - City of Toronto (Policy Advisor) Kim Edgar - City of Toronto (Chief of Staff (Etobicoke-Lakeshore)) Mark Grimes - City of Toronto (Councillor, Etobicoke-Lakeshore)	2022-03-30	Email	The Office of the Councillor of Ward 3-Etobicok briefing offer and provided dates and times that
City of Toronto	Stephen Holyday - City of Toronto (Councillor, Etobicoke Centre)	2022-03-31	Meeting	Hydro One had a meeting with Ward 2 Etobicol approach and engagement plan over the next s questions. Ward 2 Etobicoke Centre Councillor corridor.
City of Toronto	Kim Edgar - City of Toronto (Chief of Staff (Etobicoke-Lakeshore)) Mark Grimes - City of Toronto (Councillor, Etobicoke-Lakeshore) Mary Campbell - City of Toronto (Senior Policy Advisor, Planning - Councillor Grimes (Etobicoke-Lakeshore))	2022-04-05	Meeting	Hydro One had a meeting with the Ward 3 Cou outreach approach and engagement plan over respond to questions.
City of Toronto	Calum MacMillan - City of Toronto (Councillor Assistant - Ward 2 (Etobicoke Centre)) Stephen Holyday - City of Toronto (Councillor, Etobicoke Centre)	2022-06-08	Email	Hydro One emailed the City of Toronto Ward 2 briefing meeting in advance of releasing the No provide an update on the project, listen to feed
City of Toronto	Aaron Prance - City of Toronto (Policy Advisor) Kim Edgar - City of Toronto (Chief of Staff (Etobicoke-Lakeshore)) Mark Grimes - City of Toronto (Councillor, Etobicoke-Lakeshore)	2022-06-08	Email	Hydro One emailed City of Toronto Ward 3 Eto briefing meeting in advance of releasing the No provide an update on the project, listen to feed
City of Toronto	Mark Grimes - City of Toronto (Councillor, Etobicoke-Lakeshore)	2022-06-08	Email	The Office of the Councillor of Ward 3-Etobicok briefing offer and provided dates that the Coun
City of Toronto	Mark Grimes - City of Toronto (Councillor, Etobicoke-Lakeshore)	2022-06-08	Email	The Office of the Councillor of Ward 3-Etobicok Councillor is not available on the suggested day date.
City of Toronto	Calum MacMillan - City of Toronto (Councillor Assistant - Ward 2 (Etobicoke Centre)) Stephen Holyday - City of Toronto (Councillor, Etobicoke Centre)	2022-06-08	Email	The Office of the Councillor for Ward 2 - Etobic Councillor's availability for a briefing.
City of Toronto	Stephen Holyday - City of Toronto (Councillor, Etobicoke Centre)	2022-06-09	Email	The Office of the Ward 2 Councillor for Etobico meeting times.
City of Toronto	Stephen Holyday - City of Toronto (Councillor, Etobicoke Centre)	2022-06-14	Meeting	Hydro One had a meeting with the City of Toro Etobicoke Greenway Project. Purpose of the me over the next months, listen to feedback and re
Legislative Assembly of Ontario	Christine Hogarth - Legislative Assembly of Ontario (MPP (Etobicoke—Lakeshore))	2022-06-16	Meeting	Hydro One had a meeting with the Etobicoke-La of releasing the Notice of Commencement. Pur project, listen to feedback and respond to ques

Etobicoke North to confirm their meeting and to inform

icoke Centre emailed Hydro One to note topics that the trail through the Right-Of-Way and Hydro One's

or of Ward 2-Etobicoke Centre to thank them for to discuss at their upcoming meeting. oke Lakeshore emailed Hydro One to thank them for the hat the Councillor is available.

coke Centre Councillor to share project details, outreach t several months, listen to feedback and respond to or shared feedback regarding secondary uses within the

ouncillor Etobicoke Lakeshore to share project details, er the next several months, listen to feedback and

2 Etobicoke Centre Councillor to schedule a virtual Notice of Commencement. Purpose of the meeting is to edback and respond to questions.

tobicoke Lakeshore Councillor to to schedule a virtual Notice of Commencement. Purpose of the meeting is to edback and respond to questions.

oke Lakeshore emailed Hydro One to thank them for the uncillor is available.

oke Lakeshore emailed Hydro One to state that the ay, but offered to schedule a briefing on an alternative

icoke Centre emailed Hydro One to provide the

coke Centre emailed Hydro One to provide alternative

ronto Ward 2 Etobicoke Centre Councillor regarding the meeting was to provide details around what to expect respond to questions.

-Lakeshore Member of Provincial Parliament in advance urpose of the meeting is to provide an update on the estions.

Organisations	Stakeholders	Date	Type of communication	Summary
Legislative Assembly of Ontario	Christine Hogarth - Legislative Assembly of Ontario (MPP (Etobicoke—Lakeshore)) Valeriya Kalimbet - Legislative Assembly of Ontario (Constituency Assistant (Etobicoke–Lakeshore))	2022-06-16	Email	Hydro One emailed the staff of Etobicoke - Lakes meeting regarding the Etobicoke Greenway proje Commencement. Purpose of the meeting is to pro and respond to questions.
City of Toronto	Daniel Fleming - City of Toronto (Senior Policy Advisor - Ward 1 (Etobicoke North)) Mark Grimes - City of Toronto (Councillor, Etobicoke-Lakeshore) Mary Campbell - City of Toronto (Senior Policy Advisor, Planning - Councillor Grimes (Etobicoke-Lakeshore))	2022-06-20	Email	Hydro One emailed the City of Toronto Ward 3 Et of Commencement for the Etobicoke Greenway F
City of Toronto	Rose Milczyn - City of Toronto (Councillor, Etobicoke North)	2022-06-20	Email	Hydro One emailed the City of Toronto Ward 1 Et Commencement for the Etobicoke Greenway Pro
Legislative Assembly of Ontario	Christine Hogarth - Legislative Assembly of Ontario (MPP (Etobicoke—Lakeshore))	2022-06-23	Email	Hydro One emailed the Member of Provincial Par of Commencement for the Etobicoke Greenway
Legislative Assembly of Ontario	Kinga Surma - Legislative Assembly of Ontario (MPP (Etobicoke Centre)) Stacie Korjenevitch - Legislative Assembly of Ontario (Executive Assistant (Etobicoke Centre))	2022-06-23	Email	Hydro One emailed the Member of Provincial Par Commencement for the Etobicoke Greenway pro
City of Toronto	Stephen Holyday - City of Toronto (Councillor, Etobicoke Centre)	2022-06-29	Community Walk	Hydro One met in the corridor with the Councillo overview of the project, discuss forestry and constresidents.
Legislative Assembly of Ontario	Kinga Surma - Legislative Assembly of Ontario (MPP (Etobicoke Centre)) Stacie Korjenevitch - Legislative Assembly of Ontario (Executive Assistant (Etobicoke Centre))	2022-07-12	Meeting	Hydro One had a meeting with the Member of Pr discuss the Etobicoke Greenway Project. Hydro O after the Open Houses to establish next steps if th
City of Toronto Legislative Assembly of Ontario	Doug Ford - Legislative Assembly of Ontario (MPP (Etobicoke North)) Irene Jones John Tory - City of Toronto (Mayor) Mark Grimes - City of Toronto (Councillor, Etobicoke-Lakeshore) Stephen Holyday - City of Toronto (Councillor, Etobicoke Centre)	2022-08-02	Email	South Eatonville Residents Association emailed H the City of Toronto Council to provide a proposal their proposal be given consideration.
City of Toronto	Stephen Holyday - City of Toronto (Councillor, Etobicoke Centre)	2022-08-10	Email	Hydro One emailed City of Toronto Ward 2 Etobic July Open Houses and feedback heard to date, an Community Walks and Community Workshops.
City of Toronto	Rose Milczyn - City of Toronto (Councillor, Etobicoke North)	2022-08-10	Email	Hydro One emailed City of Toronto Ward 1 Etobic on the July Open Houses and feedback heard to c upcoming Community Walks and Community Wo
City of Toronto	Brian Klochko - City of Toronto (Administrative Assistant - Etobicoke North) Rose Milczyn Trent Jennett - City of Toronto (Policy and Communications Advisor, Councillor Milczyn (Etobicoke North))	2022-08-10	Email	The Constituency Assistant for the Councillor of V them for keeping their office updated on the curr Councillor currently in place, but they are set to h They stated that they can confirm with the interin regarding the project.
City of Toronto	Stephen Holyday - City of Toronto (Councillor, Etobicoke Centre)	2022-08-10	Email	The Office of the Councillor of Ward 2-Etobicoke availability for a phone call with the Councillor to
City of Toronto	Stephen Holyday - City of Toronto (Councillor, Etobicoke Centre)	2022-08-10	Email	Hydro One emailed the Office of the Councillor of for a meeting.
City of Toronto	Stephen Holyday - City of Toronto (Councillor, Etobicoke Centre)	2022-08-10	Email	The Office of the Councillor of Ward 2-Etobicoke method.

keshore Member of Provincial Parliament to schedule a roject in advance of issuing the Notice of o provide an update on the project, listen to feedback

3 Etobicoke Lakeshore Councillor to provide the Notice vay Project.

1 Etobicoke North Councillor to provide the Notice of Project.

Parliament for Etobicoke-Lakeshore to share the Notice ay project.

Parliament for Etobicoke Center to share the Notice of project.

cillor for Etobicoke Centre to provide them with an construction requirements, and visual impacts to

of Provincial Parliament (MPP) for Etobicoke Centre to ro One was instructed to reach out to the MPP office if their is public concern.

ed Hydro One, the Legislative Assembly of Ontario and osal. They proposed an off-leash dog area and asked that

cobicoke Centre Councillor to provide an update on the e, and shared an invitation to participate in the upcoming

obicoke North Interim Councillor to provide an update to date, and shared an invitation to participate in the Workshops.

of Ward 1-Etobicoke North emailed Hydro One to thank current status of the project. They noted that there is no to have an interim Councillor in place by August 15th. terim Councillor if they would be interested in a briefing

oke Centre emailed Hydro One to determine their r to discuss the upcoming Community Walk. or of Ward 2-Etobicoke Centre to to confirm availability

ke Centre emailed to determine briefing participating

Organisations	Stakeholders	Date	Type of communication	Summary
City of Toronto	Stephen Holyday - City of Toronto (Councillor, Etobicoke Centre)	2022-08-10	Email	Hydro One emailed the Office of the Councillor of
Legislative Assembly of Ontario	Christine Hogarth - Legislative Assembly of Ontario (MPP (Etobicoke—Lakeshore))	2022-08-10	Email	Hydro One emailed the Member of Provincial Pa update on the July Open Houses and feedback h the upcoming Community Walks and Community
City of Toronto	Stephen Holyday - City of Toronto (Councillor, Etobicoke Centre)	2022-08-15	Meeting	Hydro One had a meeting with City of Toronto W Councillor) regarding the upcoming corridor wal stated that they have heard concerns from the p and privacy for re-imagining the corridor.
City of Toronto	Brian Klochko - City of Toronto (Administrative Assistant - Etobicoke North) Rose Milczyn - City of Toronto (Councillor, Etobicoke North) Trent Jennett - City of Toronto (Policy and Communications Advisor, Councillor Milczyn (Etobicoke North))	2022-08-19	Email	Hydro One emailed the City of Toronto Ward 1 E update on the Community Walks and feedback h participate in the upcoming Community Worksh
City of Toronto	Stephen Holyday - City of Toronto (Councillor, Etobicoke Centre)	2022-08-19	Email	Hydro One emailed City of Toronto Ward 2 Etob Etobicoke Greenway Corridor Walks. Hydro One and feedback heard to date, and shared a remin Community Workshops.
City of Toronto	Stephen Holyday - City of Toronto (Councillor, Etobicoke Centre)	2022-08-22	Email	The Office of the Councillor of Ward 2-Etobicoke
City of Toronto	Stephen Holyday - City of Toronto (Councillor, Etobicoke Centre)	2022-08-22	Email	Hydro One emailed the Office of the Councillor of Councillor's availability for a meeting.
City of Toronto	Stephen Holyday - City of Toronto (Councillor, Etobicoke Centre)	2022-08-22	Email	The Office of the Councillor of Ward 2-Etobicoke phone call.
City of Toronto	Stephen Holyday - City of Toronto (Councillor, Etobicoke Centre)	2022-08-29	Email	Hydro One emailed the Office of the Councillor of people expected to attend the two upcoming work they are available.
City of Toronto	Stephen Holyday - City of Toronto (Councillor, Etobicoke Centre)	2022-08-31	Email	Hydro One emailed the Office of the Councillor of Councillor's availability for a meeting.
City of Toronto	Stephen Holyday - City of Toronto (Councillor, Etobicoke Centre)	2022-09-01	Email	City of Toronto Ward 2 Etobicoke Centre Counci call.
City of Toronto	Stephen Holyday - City of Toronto (Councillor, Etobicoke Centre)	2022-09-01	Email	Hydro One emailed the Office of the Councillor of their upcoming phone call.
City of Toronto	Stephen Holyday - City of Toronto (Councillor, Etobicoke Centre)	2022-09-02	Phone	Hydro One had a phone call with the City of Torc Councillor) to provide an update on the worksho next steps with regards to encroachments. The C more about Electromagnetic fields (EMF) and no locations, fence extensions, and encroachment.
City of Toronto	Stephen Holyday - City of Toronto (Councillor, Etobicoke Centre)	2022-09-02	Email	Hydro One thanked City of Toronto Ward 2 Etob had provided and that they have passed them or
City of Toronto	Rose Milczyn - City of Toronto (Councillor, Etobicoke North)	2022-09-09	Meeting	Hydro One had a meeting with the City of Toron overview of the Hydro One Islington Transforme Greenway Project. Purpose of the meeting was t engagement plan over the next several months,
Legislative Assembly of Ontario	Kinga Surma - Legislative Assembly of Ontario (MPP (Etobicoke Centre))	2022-09-14	Email	Hydro One emailed the Member of Provicnial Pa provided a letter that will be delivered to resider

r of Ward 2-Etobicoke Centre confirmed participation.

Parliament for Etobicoke-Lakeshore to provide an theard to date, and shared an invitation to participate in hity Workshops.

Ward 2 Etobicoke Centre Councillor (Ward 2 valks and community workshops. Ward 2 Councillor e public regarding Electric and Magnetic Fields (EMF)

1 Etobicoke North Interim Councillor to provide an k heard to date, and shared a reminder invitation to shops.

bbicoke Centre Councillor to thank them for joining the ne also provided an update on the Community Walks inder invitation to participate in the upcoming

ke Centre emailed Hydro One to request a phone call.

r of Ward 2-Etobicoke Centre to determine the

ke Centre emailed Hydro One to confirm availability for

r of Ward 2-Etobicoke Centre to note the number of workshops and welcomed the Councillor to join when

r of Ward 2-Etobicoke Centre to determine the

ncillor emailed Hydro One to arrange a time for a phone

r of Ward 2-Etobicoke Centre to confirm the timing for

bronto Ward 2 Etobicoke Lakeshore Councillor (The hops, the meeting with residents on August 24, and the e Councillor stated that they had interest in learning noted that they received comments about tower it.

obicoke Centre Councillor for additional resources they on to the team.

onto Ward 1 Etobicoke North Councillor to provide an ner Station and Line Project and the Etobicoke s to share project details, outreach approach and

s, listen to feedback and respond to questions.

Parliament (MPP) for Etobicoke Centre. Hydro One dents in their electorial district.

Organisations	Stakeholders	Date	Type of communication	Summary
Legislative Assembly of Ontario	Christine Hogarth - Legislative Assembly of Ontario (MPP (Etobicoke—Lakeshore))	2022-09-14	Email	Hydro One reached out to the Member of Provi One provided a letter that will be delivered to re noted that they provided the letter to continue
City of Toronto	Stephen Holyday - City of Toronto (Councillor, Etobicoke Centre)	2022-09-14	Email	Hydro One emailed the City of Toronto Ward 2 delivered to properties on Matthew Court in rel noted that no action is required and this notice
City of Toronto	Diane Di Iorio - City of Toronto (Constituency Relations - Etobicoke North) Rose Milczyn - City of Toronto (Councillor, Etobicoke North)	2022-09-14	Email	Hydro One emailed the City of Toronto's Ward 2 attending a meeting with the Hydro One team. residents. Hydro One noted that no action is red owners early in the project.
City of Toronto Toronto Transit Commission (TTC)	Diane Di Iorio - City of Toronto (Constituency Relations - Etobicoke North) Rose Milczyn - City of Toronto (Councillor, Etobicoke North)	2022-09-14	Email	The City of Toronto Ward 1 Etobicoke North Int providing a briefing and inquired about addition
City of Toronto South Eatonville Residents Association Toronto and Region Conservation Authority (TRCA)	Harri Somanlall - South Eatonville Residents Association (Chair) Irene Jones Mark Grimes - City of Toronto (Councillor, Etobicoke-Lakeshore) Mary Campbell - City of Toronto (Senior Policy Advisor, Planning - Councillor Grimes (Etobicoke-Lakeshore)) Paula Fletcher - City of Toronto (Councillor, Toronto-Danforth) Peter Morris Stephen Holyday - City of Toronto (Councillor, Etobicoke Centre) Toronto and Region Conservation Authority (TRCA)	2022-09-19	Email	A member of the South Eatonville Residents Ass Etobicoke Centre Councillor to thank them for consupportive of the community amenities propose and off-leash areas for dogs.
City of Toronto	Stephen Holyday - City of Toronto (Councillor, Etobicoke Centre)	2022-10-31	Email	Hydro One emailed the the Ward 2 Etobicoke C advance of the second round of Community Op preliminary concept of the shared vision for rein once the project has been completed, respond
City of Toronto	Vincent Crisanti - City of Toronto (Councillor, Etobicoke North)	2022-10-31	Email	Hydro One emailed the the Ward 1 Etobicoke N of the second round of Community Open House preliminary concept of the shared vision for reir once the project has been completed, respond
City of Toronto	Amber Morley - City of Toronto (Councillor, Etobicoke-Lakeshore)	2022-10-31	Email	Hydro One emailed the the Ward 3 Etobicoke-L advance of the second round of Community Op preliminary concept of the shared vision for rein once the project has been completed, respond
City of Toronto	Amber Morley - City of Toronto (Councillor, Etobicoke-Lakeshore)	2022-10-31	Email	A staff member of Ward 3 Etobicoke Lakeshore will be forwarded internally so they can arrange
City of Toronto	Stephen Holyday - City of Toronto (Councillor, Etobicoke Centre)	2022-11-01	Email	The Office of the Councillor of Ward 2-Etobicok
City of Toronto	Stephen Holyday - City of Toronto (Councillor, Etobicoke Centre)	2022-11-01	Email	Hydro One emailed staff of Ward 2 Etobicoke Co
City of Toronto	Stephen Holyday - City of Toronto (Councillor, Etobicoke Centre)	2022-11-01	Email	Hydro One emailed the Office of the Councillor briefing.

ovincial Parliament (MPP) for Etobicoke Lakeshore. Hydro o residents in other MPP electorial district. Hydro One ue transparent communication.

2 Etobicoke Centre Councillor with a notice that will be relation to the Etobicoke Greenway project. Hydro One ce is to engage with property owners early in the project.

d 1 Etobicoke North Councillor to thank them for n. Hydro One provided a notice that will be delivered to required and this notice is to engage with property

nterim Councillor emailed Hydro One to thank them for onal uses within the corridor.

Association (SERA) emailed Hydro One and Ward 2 r community consultation. SERA stated that they are osed which include pollinator gardens, pedestrian trails

e Centre Councillor to schedule a virtual briefing in Open Houses to share an update on the project, present a eimagining the corridor to be enjoyed by the community Ind to questions and listen to feedback.

e North Councillor to arrange a virtual briefing in advance uses to share an update on the project, present a eimagining the corridor to be enjoyed by the community and to questions and listen to feedback.

e-Lakeshore Councillor to arrange a virtual briefing in Open Houses to share an update on the project, present a eimagining the corridor to be enjoyed by the community Ind to questions and listen to feedback.

re Councillor emailed Hydro One to state that the details ge a meeting.

oke Centre emailed Hydro One to schedule a briefing.

Centre Councillor to confirm briefing. or of Ward 2-Etobicoke Centre to confirm availability for

Organisations	Stakeholders	Date	Type of communication	Summary
Legislative Assembly	Kinga Surma - Legislative Assembly of Ontario (MPP (Etobicoke Centre))	2022-11-08	Email	Hydro One emailed the Member of Provincial Pa
of Ontario				briefing in advance of the second round of Comr
				project, present a preliminary concept of the sha
				by the community once the project has been cor
Legislative Assembly	Christine Hogarth - Legislative Assembly of Ontario (MPP	2022-11-08	Email	Hydro One emailed the Member of Provincial Pa
of Ontario	(Etobicoke—Lakeshore))			virtual briefing in advance of the second round o
				project, present a preliminary concept of the sha
				by the community once the project has been co
City of Toronto	Stephen Holyday - City of Toronto (Councillor, Etobicoke Centre)	2022-11-08	Meeting	Hydro One held a briefing for the Office of Etobio
				Community Open Houses. Purpose of the briefin
				process, present the preliminary concept for reir
				respond to questions.
Legislative Assembly	Doug Ford - Legislative Assembly of Ontario (MPP (Etobicoke North))	2022-11-10	Email	The constituency office for the Member of Provi
of Ontario				One to confirm availability for briefing.
Legislative Assembly	Kinga Surma - Legislative Assembly of Ontario (MPP (Etobicoke Centre))	2022-11-14	Email	Hydro One emailed the Member of Provincial Pa
of Ontario				briefing.
City of Toronto	Amber Morley - City of Toronto (Councillor, Etobicoke-Lakeshore)	2022-11-15	Email	The Etobicoke-Lakeshore Councillor's office ema
	Matt Cook - City of Toronto (Director of Operations - Etobicoke-			and time.
	Lakeshore)			
City of Toronto	Amber Morley - City of Toronto (Councillor, Etobicoke-Lakeshore)	2022-11-16	Email	Hydro One emailed the Office of the Etobicoke-L
	Matt Cook - City of Toronto (Director of Operations - Etobicoke-			calendar invite.
	Lakeshore)			
City of Toronto	Vincent Crisanti - City of Toronto (Councillor, Etobicoke North)	2022-11-16	Email	Hydro One emailed the office of Ward 1, Etobico
<u></u>		2022 44 47		schedule a briefing regarding the Etobicoke Gree
City of Toronto	Amber Morley - City of Toronto (Councillor, Etobicoke-Lakeshore)	2022-11-17	Meeting	Hydro One had a briefing with Ward 3 Etobicoke
	Matt Cook - City of Toronto (Director of Operations - Etobicoke-			Greenway Project. Purpose of the briefing was to
	Lakeshore)			present the preliminary concept for reimaging th
City of Toronto	Vincent Crisanti - City of Toronto (Councillor, Etobicoke North)	2022-11-17	Email	questions. Hydro One emailed the office of Ward 1, Etobico
		2022-11-17	LIIIdii	regarding the Etobicoke Greenway project.
City of Toronto	Vincent Crisanti - City of Toronto (Councillor, Etobicoke North)	2022-11-17	Email	The office of Ward 1, Etobicoke-North Councillo
		2022-11-17	Lillall	a briefing.
City of Toronto	Vincent Crisanti - City of Toronto (Councillor, Etobicoke North)	2022-11-28	Email	The Office of Ward 1, Etobicoke-North Councillo
city of foronto		2022 11 20	Lindi	meeting.
City of Toronto	Vincent Crisanti - City of Toronto (Councillor, Etobicoke North)	2022-11-29	Email	Hydro One emailed the Office of the City Council
			2.11011	briefing.
City of Toronto	Vincent Crisanti - City of Toronto (Councillor, Etobicoke North)	2022-12-05	Email	Hydro One emailed the Office of the City Counci
				correct Notice of Commencement for the Islingt
				attached to the previous message.
City of Toronto	Stephen Holyday - City of Toronto (Councillor, Etobicoke Centre)	2022-12-05	Email	Hydro One emailed the Ward 2 Etobicoke Centre
,		••	-	Open Houses, share feedback heard to date, and

Parliament for Etobicoke Center to schedule a virtual mmunity Open Houses to share an update on the shared vision for reimagining the corridor to be enjoyed completed, respond to questions and listen to feedback.

Parliament for Etobicoke-Lakeshore to schedule a d of Community Open Houses to share an update on the shared vision for reimagining the corridor to be enjoyed completed, respond to questions and listen to feedback.

bicoke-Centre Councillor in advance of the November fing was to share an update about the project, Class EA eimaging the corridor, understand feedback, and

ovincial Parliament for Etobicoke North emailed Hydro

Parliament for Etobicoke Center to confirm interest for

nail Hydro One to confirm their scheduled briefing date

e-Lakeshore Councillor to confirm that they've shared a

icoke-North Councillor to follow up on their offer to reenway project.

ke-Lakeshore Councillor regarding the Etobicoke s to share an update about the project, Class EA process, the corridor, understand feedback, and respond to

icoke-North Councillor once again to offer a briefing

lor emailed Hydro One that they would like to schedule

llor emailed Hydro One to provide their availability for a

cillor for Ward 1, Etobicoke-North to confirm the

cillor for Ward 1, Etobicoke-North to provide the gton TS and Line Project as an incorrect notice was

tre Councillor to provide an update on the November nd provide details about the virtual open house.

Organisations	Stakeholders	Date	Type of communication	Summary
Legislative Assembly	Doug Ford - Legislative Assembly of Ontario (MPP (Etobicoke North))		Email	Hydro One emailed the constituency office for the
of Ontario	Michelle Telfeyan - Legislative Assembly of Ontario (Executive Assistant			North to provide an update on the November O
	(Etobicoke North))			provide details about the virtual open house.
Legislative Assembly	Christine Hogarth - Legislative Assembly of Ontario (MPP	2022-12-06	Email	Hydro One emailed the Member of Provincial Pa
of Ontario	(Etobicoke—Lakeshore))			on the November Open Houses, share feedback
				open house.
Legislative Assembly	Kinga Surma - Legislative Assembly of Ontario (MPP (Etobicoke Centre))	2022-12-06	Email	Hydro One emailed the Member of Provincial Pa
of Ontario				update on the November Open Houses, share fe
				virtual open house.

r the Member of Provincial Parliament for Etobicoke Open Houses, share feedback heard to date, and

Parliament for Etobicoke Center to provide an update ck heard to date, and provide details about the virtual

Parliament for Etobicoke-Lakeshore to provide an feedback heard to date, and provide details about the

Appendix C7 Interest Groups, Businesses, School Boards Record of Consultation



Categorization	Organisations	Stakeholders	Date	Type of communication	Summary
Business Provincial Ministry / Agency	Beth Kapusta Design Excellence Consulting Toronto and Region Conservation Authority (TRCA)	 Beth Kapusta - Beth Kapusta Design Excellence Consulting (Principal) Beth Williston - Toronto and Region Conservation Authority (TRCA) (Associate Director) Brad Stephens - Toronto and Region Conservation Authority (TRCA) (Senior Manager, Planning Ecology) Konain Sajid - Toronto and Region Conservation Authority (TRCA) Lisa Turnbull - Toronto and Region Conservation Authority (TRCA) (Associate Director, Professional Services) Ralph Toninger - Toronto and Region Conservation Authority (TRCA) (Associate Director, Restoration and Resource Management) Sharon Lingertat - Toronto and Region Conservation Authority (TRCA) (Senior Planner, Infrastructure Planning and Permits) 	2022-04-22	Meeting	Hydro One hosted a Meeting for the Toronto and overview of the Etobicoke Greenway Project. Hyd project planning. They intend to develop partner within regulated areas and for potential initiative
Business Provincial Ministry / Agency	Beth Kapusta Design Excellence Consulting Toronto and Region Conservation Authority (TRCA)	 Beth Kapusta - Beth Kapusta Design Excellence Consulting (Principal) Beth Williston - Toronto and Region Conservation Authority (TRCA) (Associate Director) Brad Stephens - Toronto and Region Conservation Authority (TRCA) (Senior Manager, Planning Ecology) Konain Sajid - Toronto and Region Conservation Authority (TRCA) Lisa Turnbull - Toronto and Region Conservation Authority (TRCA) (Associate Director, Professional Services) Ralph Toninger - Toronto and Region Conservation Authority (TRCA) (Associate Director, Restoration and Resource Management) Sharon Lingertat - Toronto and Region Conservation Authority (TRCA) (Senior Planner, Infrastructure Planning and Permits) 	2022-05-10	Email	Hydro One emailed the Toronto and Region Cons from the meeting on April 22.

and Region Conservation Authority (TRCA) to provide an Hydro One is seeking input from TRCA to better inform terships with relevant agencies on potential works ives within the corridor.

onservation Authority (TRCA) to provide meeting notes

Categorization	Organisations	Stakeholders	Date	Type of communication	Summary
Business Provincial Ministry / Agency	Beth Kapusta Design Excellence Consulting Toronto and Region Conservation Authority (TRCA)	 Beth Kapusta - Beth Kapusta Design Excellence Consulting (Principal) Beth Williston - Toronto and Region Conservation Authority (TRCA) (Associate Director) Brad Stephens - Toronto and Region Conservation Authority (TRCA) (Senior Manager, Planning Ecology) Konain Sajid - Toronto and Region Conservation Authority (TRCA) Lisa Turnbull - Toronto and Region Conservation Authority (TRCA) (Associate Director, Professional Services) Ralph Toninger - Toronto and Region Conservation Authority (TRCA) (Associate Director, Restoration and Resource Management) Sharon Lingertat - Toronto and Region Conservation Authority (TRCA) (Senior Planner, Infrastructure Planning and Permits) 	2022-05-18	Email	Hydro One emailed the Toronto and Region Cons minutes and shapefile for the Etobicoke Greenwa
Business Provincial Ministry / Agency	Beth Kapusta Design Excellence Consulting Toronto and Region Conservation Authority (TRCA)	Beth Kapusta - Beth Kapusta DesignExcellence Consulting (Principal)Beth Williston - Toronto and RegionConservation Authority (TRCA) (AssociateDirector)Brad Stephens - Toronto and RegionConservation Authority (TRCA) (SeniorManager, Planning Ecology)Konain Sajid - Toronto and RegionConservation Authority (TRCA)Lisa Turnbull - Toronto and RegionConservation Authority (TRCA)Lisa Turnbull - Toronto and RegionConservation Authority (TRCA) (AssociateDirector, Professional Services)Ralph Toninger - Toronto and RegionConservation Authority (TRCA) (AssociateDirector, Restoration and ResourceManagement)Sharon Lingertat - Toronto and RegionConservation Authority (TRCA) (SeniorPlanner, Infrastructure Planning andPermits)	2022-05-26	Email	The Toronto and Region Conversation Authority of Hydro One to participate in internal quarterly me

onservation Authority (TRCA) to provide the meeting nway Project.

ty emailed Hydro One to schedule a time and date for meetings.

Categorization	Organisations	Stakeholders	Date	Type of communication	Summary
Business Provincial Ministry / Agency	Beth Kapusta Design Excellence Consulting Toronto and Region Conservation Authority (TRCA)	Alexander Schuler - Toronto and RegionConservation Authority (TRCA) (AssociateDirector, Property, Assets and RiskManagement)Beth Kapusta - Beth Kapusta DesignExcellence Consulting (Principal)Beth Williston - Toronto and RegionConservation Authority (TRCA) (AssociateDirector)Brad Stephens - Toronto and RegionConservation Authority (TRCA) (SeniorManager, Planning Ecology)Konain Sajid - Toronto and RegionConservation Authority (TRCA)Lisa Turnbull - Toronto and RegionConservation Authority (TRCA)Lisa Turnbull - Toronto and RegionConservation Authority (TRCA) (AssociateDirector, Professional Services)Ralph Toninger - Toronto and RegionConservation Authority (TRCA) (AssociateDirector, Restoration and ResourceManagement)Sharon Lingertat - Toronto and RegionConservation Authority (TRCA) (SeniorPlanner, Infrastructure Planning andPermits)Victoria Kramkowski - Toronto and RegionConservation Authority (TRCA) (Governmentand Community Relations Specialist)	2022-06-16	Meeting	Hydro One hosted a meeting for the Toronto and recap of the Etobicoke Greenway Project.
Interest Groups	Islington Ratepayers & Residents Association	Islington Ratepayers & Residents Association	1 2022-06-23	Other, specify in the description	Hydro One invited the Islington Ratepayers & Re via the 'Contact Us' section on their webpage. Hy meeting for the week of July 4 to provide more i approach, and their engagement plan over the n
Interest Groups	Thorncrest Village	Thorncrest Village	2022-06-23	Other, specify in the description	Hydro One invited the Thorncrest Village to sche on their webpage. Hydro One noted that they we details, their community first approach, and thei
Interest Groups	Glen Agar Residents Association	George Chilakos - Glen Agar Residents Association (Association Spokesperson)	2022-06-23	Email	Hydro One emailed Glen Agar Residents Associat Etobicoke Greenway Project and offered to sche details, outreach approach and engagement plar respond to questions.

and Region Conservation Authority (TRCA) to provide a

Residents Association to schedule a briefing with them Hydro One noted that they would like to schedule a e information on the project, their community first e next several months.

hedule a briefing with them via the 'Contact Us' section would like to meet the week of July 4 to share project heir engagement plan over the next several months.

iation to provide the Notice of Commencement for the hedule a virtual briefing to share high level project lan over the next several months, listen to feedback and

Government Scho Interest Groups Mar District School Board Insti St. G Toro Scho	hool artingrove Collegiate stitute Gregory Catholic School ronto Catholic District hool Board (TCDSB) ronto District School oard (TDSB)	Board (TDSB) Angela Nardiaddesa - Toronto District School Board (TDSB) Dan MacLean - Toronto District School Board (TDSB) (School Board Trustee - Ward 2) Erin Altosaar - Toronto District School Board (TDSB) Harpreet Gill - Toronto District School Board (TDSB) (School Trustee Ward 1) Joe Pannozzo - St. Gregory Catholic School (Principal) John G. Althouse Middle School	2022-06-24	Email	Hydro One emailed the Toronto District School B provide the Notice of Commencement for the Et
		Markus De Domenico - Toronto Catholic District School Board (TCDSB) (School Trustee Ward 2) Martingrove Collegiate Institute - Martingrove Collegiate Institute Parkfield Junior School - Toronto District School Board (TDSB) Princess Margaret Junior School - Toronto District School Board (TDSB) (Princess Margaret Junior School) Sandra Figliomeni - Toronto Catholic District School Board (TCDSB) (Principle (Our Lady Peace Catholic School)) Wedgewood Junior School - Toronto District			
Chur	Gregory Catholic Church	Martin Grove Baptist Church General Mailbox - Martin Grove Baptist Church St. Gregory Catholic Church General Mailbox - St. Gregory Catholic Church	2022-06-24	Email	Hydro One emailed the St. Gregory Catholic Chu Etobicoke Greenway Project.
	ard (TDSB)	Tanya Hazelton - Toronto District School Board (TDSB) (Principal - Rosethorn Junior School)	2022-06-24	Email	Hydro One emailed Rosethorn Junior School the Greenway Project and offered to schedule a virtu outreach approach and engagement plan over the respond to questions.
•	ementary School	Annibale Iarossi - St. Sebastian Catholic Elementary School (Principal) St. Sebastian Catholic Elementary School	2022-06-24	Email	Hydro One emailed St. Sebastian Catholic School Etobicoke Greenway Project and offered to sche details, outreach approach and engagement plan respond to questions.
•	hool Board (TCDSB)	Dolores Rios - Toronto Catholic District School Board (TCDSB) Toronto Catholic District School Board (TCDSB)	2022-06-24	Email	Hydro One emailed Father Serra Catholic School Etobicoke Greenway Project and offered to sche details, outreach approach and engagement plan respond to questions.

l Board and Toronto District Catholic School Board to Etobicoke Greenway Project.

hurch to provide the Notice of Commencement for the

he Notice of Commencement for the Etobicoke irtual briefing to share high level project details, r the next several months, listen to feedback and

ool to provide the Notice of Commencement for the hedule a virtual briefing to share high level project lan over the next several months, listen to feedback and

ol to provide the Notice of Commencement for the hedule a virtual briefing to share high level project lan over the next several months, listen to feedback and

Categorization	Organisations	Stakeholders	Date	Type of communication	Summary
Interest Groups District School Board	Toronto Catholic District School Board (TCDSB)	Sandra Figliomeni - Toronto Catholic District School Board (TCDSB) (Principle (Our Lady Peace Catholic School))	2022-06-24	Email	Hydro One emailed Our Lady of Peace Catholic S the Etobicoke Greenway Project and offered to s details, outreach approach and engagement plar respond to questions.
Municipal Government District School Board	Toronto District School Board (TDSB)	Wedgewood Junior School - Toronto District School Board (TDSB)	2022-06-24	Email	Hydro One emailed Wedgewood Junior School to Etobicoke Greenway Project and offered to sche details, outreach approach and engagement plar respond to questions.
Interest Groups District School Board	Martingrove Collegiate Institute	Martingrove Collegiate Institute - Martingrove Collegiate Institute	2022-06-24	Email	Hydro One emailed Martin Grove Colligate Instit Etobicoke Greenway Project and offered to sche details, outreach approach and engagement plar respond to questions.
Municipal Government District School Board	Toronto District School Board (TDSB)	Princess Margaret Junior School - Toronto District School Board (TDSB) (Princess Margaret Junior School)	2022-06-24	Email	Hydro One emailed Princess Margaret Junior Sch Etobicoke Greenway Project, and offered to sche details, outreach approach and engagement plar respond to questions.
Municipal Government Business Tx Customer Provincial Ministry / Agency	Toronto and Region Conservation Authority (TRCA) Toronto Hydro-Electric System Ltd. (THESL)	Amee Patel - Toronto Hydro-Electric System Ltd. (THESL) (Sr. IT Project Manager) Patrick McDonnell - Toronto Hydro-Electric System Ltd. (THESL) Sharon Lingertat - Toronto and Region Conservation Authority (TRCA) (Senior Planner, Infrastructure Planning and Permits) TPUCC Circulation Toronto Hydro - Toronto Hydro-Electric System Ltd. (THESL)	2022-06-27	Email	Toronto Hydro-Electric System Ltd. emailed inte Authority (Utility Circulations) to provide the Nor chain.
Interest Groups District School Board	e ,	Frank Ferrante - Toronto Catholic District School Board (TCDSB) Joe Pannozzo - St. Gregory Catholic School (Principal) Joe Villanti - Toronto Catholic District School Board (TCDSB) Luigi Scelsi - Toronto Catholic District School Board (TCDSB) Marissa Ginocchi - Toronto Catholic District School Board (TCDSB) Michael Darbyshire - Toronto Catholic District School Board (TCDSB)	2022-06-27	Email	The Service Quality Officer at the Toronto Cathol an email that was received by the Administration understand the type of impact this project will he
Municipal Government Business Tx Customer	Toronto Hydro-Electric System Ltd. (THESL)	TPUCC Circulation Toronto Hydro - Toronto Hydro-Electric System Ltd. (THESL)	2022-06-27	Email	Dillon Consulting emailed Toronto Hydro-Electric an image and a PDF.

ic School to provide the Notice of Commencement for to schedule a virtual briefing to share high level project plan over the next several months, listen to feedback and

to provide the Notice of Commencement for the hedule a virtual briefing to share high level project lan over the next several months, listen to feedback and

stitute to provide the Notice of Commencement for the hedule a virtual briefing to share high level project plan over the next several months, listen to feedback and

School to provide the Notice of Commencement for the chedule a virtual briefing to share high level project lan over the next several months, listen to feedback and

nternal staff and the Toronto and Region Conservation Notice of Commencement. Hydro One was cc'd on email

holic District School Board emailed Hydro One to discuss ion staff at St. Gregory Catholic school. They wanted to I have on the school.

tric System to provide the Notice of Commencement as

Categorization	Organisations	Stakeholders	Date	Type of communication	Summary
Interest Groups District School Board	Toronto Catholic District School Board (TCDSB)	Frank Ferrante - Toronto Catholic District School Board (TCDSB) Joe Pannozzo Joe Villanti - Toronto Catholic District School Board (TCDSB) Luigi Scelsi - Toronto Catholic District School Board (TCDSB) Marissa Ginocchi - Toronto Catholic District School Board (TCDSB) Michael Darbyshire - Toronto Catholic District School Board (TCDSB) Toronto Catholic District School Board (TCDSB)	2022-06-27	Email	Hydro One emailed St. Gregory Elementary Scho impacted by the Project.
Business Provincial Ministry / Agency	Beth Kapusta Design Excellence Consulting Toronto and Region Conservation Authority (TRCA)	Alexander Schuler - Toronto and Region Conservation Authority (TRCA) (Associate Director, Property, Assets and Risk Management) Anil Wijesooriya - Toronto and Region Conservation Authority (TRCA) (Director - Restoration and Infrastructure) Beth Kapusta - Beth Kapusta Design Excellence Consulting (Principal) Beth Williston - Toronto and Region Conservation Authority (TRCA) (Associate Director) Brad Stephens - Toronto and Region Conservation Authority (TRCA) (Senior Manager, Planning Ecology) Konain Sajid - Toronto and Region Conservation Authority (TRCA) Laurie Nelson - Toronto and Region Conservation Authority (TRCA) Laurie Nelson - Toronto and Region Conservation Authority (TRCA) (Director - Policy Planning) Lisa Turnbull - Toronto and Region Conservation Authority (TRCA) (Associate Director, Professional Services) Nancy Gaffney - Toronto and Region Conservation Authority (TRCA) (Waterfront Specialist) Ralph Toninger - Toronto and Region Conservation Authority (TRCA) (Associate	2022-06-28	Email	Hydro One emailed the Toronto and Region Cons June 16. Hydro One provided notice of Commun Information Session on July 21.
Municipal Government Business	Beth Kapusta Design Excellence Consulting City of Toronto	Beth Kapusta - Beth Kapusta Design Excellence Consulting (Principal) Christina Iacovino - City of Toronto (Director Client and Business Services)	2022-06-30	Email	Hydro One emailed the City of Toronto to provid

nool to state that the school will not be directly
nservation Authority to provide meeting minutes from
unity Open Houses on July 6 and 14 and a Virtual
ide the Etobicoke Greenway Design Panels.

Categorization	Organisations	Stakeholders	Date	Type of communication	Summary
Municipal Government Business Tx Customer Provincial Ministry / Agency	Toronto and Region Conservation Authority (TRCA) Toronto Hydro-Electric System Ltd. (THESL)	Amee Patel - Toronto Hydro-Electric System Ltd. (THESL) (Sr. IT Project Manager) Madison Antonangeli - Toronto and Region Conservation Authority (TRCA) (Planner) Patrick McDonnell - Toronto Hydro-Electric System Ltd. (THESL) Sharon Lingertat - Toronto and Region Conservation Authority (TRCA) (Senior Planner, Infrastructure Planning and Permits)	2022-07-05	Email	Toronto Hydro emailed Dillon Consulting, Toront Hydro Utility Relocations to request Toronto Hyd
Municipal Government Business Tx Customer	Toronto Hydro-Electric System Ltd. (THESL)	Amee Patel - Toronto Hydro-Electric System Ltd. (THESL) (Sr. IT Project Manager)	2022-07-05	Email	Hydro One emailed the Toronto Hydro-Electric Souther Etobicoke Greenway Project.
Municipal Government Business Tx Customer	Toronto Hydro-Electric System Ltd. (THESL)	Amee Patel - Toronto Hydro-Electric System Ltd. (THESL) (Sr. IT Project Manager)	2022-07-06	Email	Hydro One emailed Toronto Hydro-Electric Syste Hydro team.
Business Provincial Ministry / Agency	Beth Kapusta Design Excellence Consulting Toronto and Region Conservation Authority (TRCA)	Beth Kapusta - Beth Kapusta Design Excellence Consulting (Principal) John Stille - Toronto and Region Conservation Authority (TRCA) (Manager) Karen McDonald - Toronto and Region Conservation Authority (TRCA) (Senior Manager, Ecosystem Management - Restoration and Resource Management) Madison Antonangeli - Toronto and Region Conservation Authority (TRCA) (Planner) Sharon Lingertat - Toronto and Region Conservation Authority (TRCA) (Senior Planner, Infrastructure Planning and Permits)	2022-07-15	Meeting	Hydro One hosted a sit visit for the Toronto and Etobicoke Greenway project site and further und maintenance and budgeting post-project and ma and north of Eglinton.

onto and Region Conseration Authority, and Toronto Hydro-Electric System Limited (THESL) input.

c System to ask if they require any information about

stems to state that they will follow up with the Toronto

nd Region Conservation Authority (TRCA) to view the inderstand the project. They discussed concerns for made environmental observations about Mimico Creek

Categorization	Organisations	Stakeholders	Date	Type of communication	Summary
Business	Beth Kapusta Design	Alexander Schuler - Toronto and Region	2022-07-22	Email	The Toronto and Region Conservation Authority
Provincial Ministry /	Excellence Consulting	Conservation Authority (TRCA) (Associate			minutes from their quarterly meeting that was h
Agency	Toronto and Region	Director, Property, Assets and Risk			One staff that had attended and noted that any a
	Conservation Authority	Management)			should be sent over to finalize the agenda.
	(TRCA)	Anil Wijesooriya - Toronto and Region			
		Conservation Authority (TRCA) (Director -			
		Restoration and Infrastructure)			
		Beth Kapusta - Beth Kapusta Design			
		Excellence Consulting (Principal)			
		Brad Stephens - Toronto and Region			
		Conservation Authority (TRCA) (Senior			
		Manager, Planning Ecology)			
		Konain Sajid - Toronto and Region			
		Conservation Authority (TRCA)			
		Laurie Nelson - Toronto and Region			
		Conservation Authority (TRCA) (Director -			
		Policy Planning)			
		Lisa Turnbull - Toronto and Region			
		Conservation Authority (TRCA) (Associate			
		Director, Professional Services)			
		Nancy Gaffney - Toronto and Region			
		Conservation Authority (TRCA) (Government			
		and Community Relations Specialist)			
		Ralph Toninger - Toronto and Region			
		Conservation Authority (TRCA) (Associate			
		Director, Restoration and Resource			
		Management)			
		Sameer Dhalla - Toronto and Region			

ty emailed Hydro One to provide them with the meeting s held on June 16th. They asked for the title of Hydro ny agenda items prior to the next meeting (August 17)

Categorization	Organisations	Stakeholders	Date	Type of communication	Summary
Municipal Government Business Provincial Ministry / Agency	Beth Kapusta Design Excellence Consulting City of Toronto Toronto and Region Conservation Authority (TRCA)	 Beth Kapusta - Beth Kapusta Design Excellence Consulting (Principal) Bill Snodgrass - City of Toronto John Stille - Toronto and Region Conservation Authority (TRCA) (Manager) Katie Turnbull - Toronto and Region Conservation Authority (TRCA) (Senior Project Manager, Ecosystem Management) Madison Antonangeli - Toronto and Region Conservation Authority (TRCA) (Planner) Nancy Gaffney - Toronto and Region Conservation Authority (TRCA) (Waterfront Specialist) Sharon Lingertat - Toronto and Region Conservation Authority (TRCA) (Senior Planner, Infrastructure Planning and Permits) Zack Carlan - Toronto and Region Conservation Authority (TRCA) 	2022-07-28	Email	The Toronto Region and Conservation Authority (response to the Notice of Commencement. The T interest, recommendations, and assessment of ro
Municipal Government Business Provincial Ministry / Agency	Beth Kapusta Design Excellence Consulting City of Toronto Toronto and Region Conservation Authority (TRCA)	 Beth Kapusta - Beth Kapusta Design Excellence Consulting (Principal) John Stille - Toronto and Region Conservation Authority (TRCA) (Manager) Katie Turnbull - Toronto and Region Conservation Authority (TRCA) (Senior Project Manager, Ecosystem Management) Madison Antonangeli - Toronto and Region Conservation Authority (TRCA) (Planner) Nancy Gaffney - Toronto and Region Conservation Authority (TRCA) (Government and Community Relations Specialist) Sharon Lingertat - Toronto and Region Conservation Authority (TRCA) (Senior Planner, Infrastructure Planning and Permits) Zack Carlan - Toronto and Region Conservation Authority (TRCA) 	2022-07-28	Email	The Toronto and Region Conservation Authority (to the Notice of Commencement for the Etobicok 'The Living City Policies and noted that they have of this project's Environmental Assessment. The T Program and Policy Areas (Natural System, Sustai additional detail provided regarding assessment of submission requirements and review fees.

y (TRCA) emailed Hydro One to provide a letter in e TRCA provided details regarding their areas of route alternatives.

ty (TRCA) emailed Hydro One to provide their response coke Greenway Project. The TRCA identified their 2014 ve numerous commenting roles relative to the review the TRCA identified areas of interest including: TRCA stainability) and Provincial Program Areas. There was not of alternatives, recommended contact points,

Categorization	Organisations	Stakeholders	Date	Type of communication	Summary
Municipal	City of Toronto	Christine Arezes - City of Toronto (Councillo	or 2022-08-04	Email	Hydro One emailed an invitation to members of t
Government	South Eatonville Residents	Assistant - Ward 2 (Etobicoke Centre))			of Toronto for upcoming community walks and w
Interest Groups	Association	Irene Jones - South Eatonville Residents			
Indigenous					
Organization					
Interest Groups	Islington Ratepayers & Residents Association	Islington Ratepayers & Residents Associatio	on 2022-08-08	Other, specify in the description	Hydro One shared an invite to the Islington Rater section on their webpage. They provided an invite Hydro One will share information about the proje questions. They also provided an invite to the Con One will be to continue to provide an understand corridor.
Interest Groups	Thorncrest Village	Thorncrest Village	2022-08-08	Other, specify in the description	Hydro One shared an invite to Thorncrest Village provided an invite to Community Walks on Augus about the project, listen to community feedback, to the Community Workshops on August 29th, w understanding of community priorities for reimag
Business	Islington Golf Club	Dave Fox - Islington Golf Club (General Manager)	2022-08-10	Email	Islington Golf Club emailed Hydro One an automa August 15.

of the public, South Eaton Residents Groups and the City d workshops.

tepayers & Residents Association via the 'Contact Us' vite to Community Walks on August 15 and 17, where roject, listen to community feedback, and answer Community Workshops on August 29th, where Hydro anding of community priorities for reimagining the

ge via the 'Contact Us' section on their webpage. They gust 15 and 17, where Hydro One will share information ck, and answer questions. They also provided an invite where Hydro One will be to continue to provide an nagining the corridor.

matic reply stating that they are unavailable until

Categorization	Organisations	Stakeholders	Date	Type of communication	Summary
Business Provincial Ministry / Agency	Beth Kapusta Design Excellence Consulting Toronto and Region Conservation Authority (TRCA)	 Alexander Schuler - Toronto and Region Conservation Authority (TRCA) (Associate Director, Property, Assets and Risk Management) Anil Wijesooriya - Toronto and Region Conservation Authority (TRCA) (Director - Restoration and Infrastructure) Beth Kapusta - Beth Kapusta Design Excellence Consulting (Principal) Beth Williston - Toronto and Region Conservation Authority (TRCA) (Associate Director) Brad Stephens - Toronto and Region Conservation Authority (TRCA) (Senior Manager, Planning Ecology) John Stille - Toronto and Region Conservation Authority (TRCA) (Manager) Konain Sajid - Toronto and Region Conservation Authority (TRCA) (Director - Policy Planning) Lisa Turnbull - Toronto and Region Conservation Authority (TRCA) (Associate Director, Professional Services) Madison Antonangeli - Toronto and Region Conservation Authority (TRCA) (Planner) Nancy Gaffney - Toronto and Region 	2022-08-10	Email	The Toronto and Region Conservation Authority drafted agenda for their upcoming quarterly me meeting minutes from their Meeting in June 202
Interest Groups	Glen Agar Residents Association	George Chilakos - Glen Agar Residents Association (Association Spokesperson)	2022-08-10	Email	Hydro One emailed Glen Agar Resident Associati shared an invitation to participate in the upcomi Email included details about the project, Class EA materials shared to date.

ty (TRCA) emailed Hydro One to provide them with the neeting on Wednesday, August 17 at 11:00 AM. The 022 were included in the email.

ation to provide an update on the July Open Houses and ming Community Walks and Community Workshops. EA process, opportunity to re-imagine the corridor, and

Categorization	Organisations	Stakeholders	Date	Type of communication	Summary
Business Provincial Ministry / Agency	Beth Kapusta Design Excellence Consulting Toronto and Region Conservation Authority (TRCA)	 Beth Kapusta - Beth Kapusta Design Excellence Consulting (Principal) Brad Stephens - Toronto and Region Conservation Authority (TRCA) (Senior Manager, Planning Ecology) John Stille - Toronto and Region Conservation Authority (TRCA) (Manager) Konain Sajid - Toronto and Region Conservation Authority (TRCA) Lisa Turnbull - Toronto and Region Conservation Authority (TRCA) Lisa Turnbull - Toronto and Region Conservation Authority (TRCA) (Associate Director, Professional Services) Madison Antonangeli - Toronto and Region Conservation Authority (TRCA) (Planner) Nancy Gaffney - Toronto and Region Conservation Authority (TRCA) (Waterfront Specialist) Ralph Toninger - Toronto and Region Conservation Authority (TRCA) (Associate Director, Restoration and Resource Management) Sameer Dhalla - Toronto and Region Conservation Authority (TRCA) (Director - Development and Engineering Services) Sharon Lingertat - Toronto and Region Conservation Authority (TRCA) (Senior Planner, Infrastructure Planning and Permits) 	2022-08-17	Meeting	Hydro One hosted a meeting for the Toronto and discussions on possible partnerships, permitting a Greenway Project.
Interest Groups	Etobicoke Climate Action	Brian MacLean - Etobicoke Climate Action	2022-08-17	Email	Etobicoke Climate Action emailed Hydro One to t about the projected timeline for construction and the August 29 Workshop.
Interest Groups	Etobicoke Climate Action	Brian MacLean - Etobicoke Climate Action	2022-08-22	Email	Hydro One responded via email to a member of t community walk and for sharing their feedback. project team and design lead, and noted that the
Business Provincial Ministry / Agency	Beth Kapusta Design Excellence Consulting Toronto and Region Conservation Authority (TRCA)	Beth Kapusta - Beth Kapusta Design Excellence Consulting (Principal) Madison Antonangeli - Toronto and Region Conservation Authority (TRCA) (Planner) Sharon Lingertat - Toronto and Region Conservation Authority (TRCA) (Senior Planner, Infrastructure Planning and Permits) Zack Carlan - Toronto and Region Conservation Authority (TRCA)	2022-08-25	Email	The Toronto and Region Conservation Authority had received their invitation to upcoming commu had attended a site walk on July 15 and a future s attending upcoming walks or workshops. They no materials from the community workshops.

nd Region Conservation Authority (TRCA) to continue ng & other issues of mutual interest for the Etobicoke

to thank them for hosting a community walk. They asked and completion and expressed interest in registering for

of the public thanking them for participating in their k. They shared the member's feedback with their the member will participate in a workshop.

ty (TRCA) emailed Hydro One to inform them that they munity walks and workshops. The TRCA noted that they re site walk is scheduled. As such, TRCA staff will not be noted that they would like to receive presentation

Categorization	Organisations	Stakeholders	Date	Type of communication	Summary
Interest Groups	Etobicoke Climate Action	Brian MacLean - Etobicoke Climate Action	2022-08-25	Email	Hydro One sent a reminder email invitation to a
Indigenous	South Eatonville Residents	Irene Jones - South Eatonville Residents			workshops.
Organization	Association	Association			
	<u> </u>		2022 02 42		
Municipal	City of Toronto	Harri Somanlall - South Eatonville Residents	2022-09-19	Email	A member of the South Eatonville Residents Asso
Government	South Eatonville Residents	Association (Chair)			Etobicoke Centre Councillor to thank them for co
Interest Groups	Association	Irene Jones			supportive of the community amenities propose
Provincial Ministry /	Toronto and Region	Mark Grimes - City of Toronto (Councillor,			and off-leash areas for dogs.
Agency	Conservation Authority	Etobicoke-Lakeshore)			
	(TRCA)	Mary Campbell - City of Toronto (Senior			
		Policy Advisor, Planning - Councillor Grimes			
		(Etobicoke-Lakeshore))			
		Paula Fletcher - City of Toronto (Councillor,			
		Toronto-Danforth)			
		Peter Morris			
		Stephen Holyday - City of Toronto			
		(Councillor, Etobicoke Centre)			
		Toronto and Region Conservation Authority			
		(TRCA)			
Interest Groups	South Eatonville Residents	Harri Somanlall - South Eatonville Residents	2022-09-20	Email	Hydro One emailed South Eatonville Residents A
	Association	Association (Chair)			noted that the feedback will be shared with the o

a member of the public for upcoming community

ssociation (SERA) emailed Hydro One and Ward 2 community consultation. SERA stated that they are sed which include pollinator gardens, pedestrian trails

Association to thank them for providing feedback and ne design and project team.

Categorization	Organisations	Stakeholders	Date	Type of communication	Summary
Business Provincial Ministry / Agency	Beth Kapusta Design Excellence Consulting Toronto and Region Conservation Authority (TRCA)	 Alexander Schuler - Toronto and Region Conservation Authority (TRCA) (Associate Director, Property, Assets and Risk Management) Anil Wijesooriya - Toronto and Region Conservation Authority (TRCA) (Director - Restoration and Infrastructure) Beth Kapusta - Beth Kapusta Design Excellence Consulting (Principal) Beth Williston - Toronto and Region Conservation Authority (TRCA) (Associate Director) Brad Stephens - Toronto and Region Conservation Authority (TRCA) (Senior Manager, Planning Ecology) Johanna Kyte - Toronto and Region Conservation Authority (TRCA) (Senior Manager, Government & Community Relations) John Stille - Toronto and Region Conservation Authority (TRCA) (Manager) Katie Turnbull - Toronto and Region Conservation Authority (TRCA) (Senior Manager, Ecosystem Management) Konain Sajid - Toronto and Region Conservation Authority (TRCA) Laurie Nelson - Toronto and Region Conservation Authority (TRCA) 	2022-10-27	Email	The Toronto and Region Conservation Authority from their meeting on August 17, 2022, and the November 2, 2022.
Interest Groups	Islington Ratepayers & Residents Association	Islington Ratepayers & Residents Association	2022-11-02	Other, specify in the description	Hydro One shared an invite to the Islington Rate section on their webpage. Hydro One noted that Open Houses on November 16 & 17 to share an concept of the shared vision for reimagining the project has been completed.
Interest Groups	Thorncrest Village	Thorncrest Village	2022-11-02	Other, specify in the description	Hydro One shared an invite to Thorncrest Village One noted that they will be hosting a second rou 17 to share an update on the project and to pres reimagining the corridor.

ity (TRCA) emailed Hydro One with the Meeting Minutes he Meeting Agenda for their upcoming meeting on

tepayers & Residents Association via the 'Contact Us' nat they will be hosting a second round of Community an update on the project and to present a preliminary ne corridor to be enjoyed by the community once the

age via the 'Contact Us' section on their webpage. Hydro round of Community Open Houses on November 16 & resent a preliminary concept of the shared vision for

Categorization	Organisations	Stakeholders	Date	Type of communication	Summary
Business Provincial Ministry / Agency	Beth Kapusta Design Excellence Consulting Toronto and Region Conservation Authority (TRCA)	 Beth Kapusta - Beth Kapusta Design Excellence Consulting (Principal) Beth Williston - Toronto and Region Conservation Authority (TRCA) (Associate Director) Brad Stephens - Toronto and Region Conservation Authority (TRCA) (Senior Manager, Planning Ecology) Lisa Turnbull - Toronto and Region Conservation Authority (TRCA) (Associate Director, Professional Services) Madison Antonangeli - Toronto and Region Conservation Authority (TRCA) (Planner) Nancy Gaffney - Toronto and Region Conservation Authority (TRCA) (Waterfront Specialist) Ralph Toninger - Toronto and Region Conservation Authority (TRCA) (Associate Director, Restoration and Region Conservation Authority (TRCA) (Director - Development and Engineering Services) Shardha Jayaraman - Toronto and Region Conservation Authority (TRCA) (Administrative Planning Technician) Sharon Lingertat - Toronto and Region Conservation Authority (TRCA) (Senior 	2022-11-02	Meeting	Hydro One hosted a meeting for the Toronto and discussions about the Etobicoke Greenway Proje opportunities.
Interest Groups	Etobicoke Climate Action South Eatonville Residents Association	Brian MacLean - Etobicoke Climate Action Harri Somanlall - South Eatonville Residents Association (Chair)	2022-11-02	Email	Hydro One emailed an invitation to members of Open Houses (November 16 and 17). Invitation i opportunity to re-imagine the corridor and mate
Interest Groups	Glen Agar Residents Association	George Chilakos - Glen Agar Residents Association (Association Spokesperson)	2022-11-02	Email	Hydro One emailed an invitation to the Glen Aga Community Open Houses (November 16 and 17) included details about the project, Class EA proc materials shared to date.
Municipal Government District School Board	Toronto District School Board (TDSB)	Princess Margaret Junior School - Toronto District School Board (TDSB) (Princess Margaret Junior School)	2022-11-04	Email	Hydro One emailed an invitation to Princess Mar Community Open Houses (November 16 and 17) details about the project, Class EA process, prelin materials shared to date.
Municipal Government Interest Groups District School Board	Martingrove Collegiate Institute Toronto District School Board (TDSB)	Martingrove Collegiate Institute Martingrove Collegiate Institute - Toronto District School Board (TDSB)	2022-11-04	Email	Hydro One emailed the Principal of Martingrove Community Open Houses (November 16 and 17) details about the project, Class EA process, prelin materials shared to date.

and Region Conservation Authority (TRCA) to continue oject, permitting, and potential partnership

of the public for the upcoming November Community in included details about the project, Class EA process, aterials shared to date.

gar Residents Association for the upcoming November I7) and offered to schedule a virtual briefing. Invitation ocess, opportunity to re-imagine the corridor and

Aargaret Junior School for the upcoming two in-person 17) and offered a virtual briefing. Invitation included eliminary concept for reimaging the corridor, and

ve Collegiate Institute for the upcoming two in-person L7) and offered a virtual briefing. Invitation included eliminary concept for reimaging the corridor, and

Categorization	Organisations	Stakeholders	Date	Type of communication	Summary
•	Toronto District School Board (TDSB)	Wedgewood Junior School - Toronto District School Board (TDSB)	2022-11-04	Email	Hydro One emailed an invitation to Wedgewood Community Open Houses (November 16 and 17) details about the project, Class EA process, prelim materials shared to date.
Interest Groups District School Board	St. Gregory Catholic School	Joe Pannozzo - St. Gregory Catholic School (Principal)	2022-11-04	Email	Hydro One emailed an invitation to the principal in-person Community Open Houses (November included details about the project, Class EA proc and materials shared to date.
•	Toronto Catholic District School Board (TCDSB)	Jose Couto - Toronto Catholic District School Board (TCDSB) Sandra Figliomeni - Toronto Catholic District School Board (TCDSB) (Principle (Our Lady Peace Catholic School))	2022-11-04	Email	Hydro One emailed an invitation to the principal two in-person Community Open Houses (Novem Invitation included details about the project, Cla corridor, and materials shared to date.
Interest Groups District School Board	John G. Althouse Middle School	John G. Althouse Middle School	2022-11-04	Email	Hydro One emailed an invitation to John G. Altho Community Open Houses (November 16 and 17) included details about the project, Class EA proc materials shared to date.
•	Toronto District School Board (TDSB)	Parkfield Junior School - Toronto District School Board (TDSB)	2022-11-04	Email	Hydro One emailed an invitation to Parkfield Jun Community Open Houses (November 16 and 17) details about the project, Class EA process, prelin materials shared to date.
•	Toronto Catholic District School Board (TCDSB)	Jose Couto - Toronto Catholic District School Board (TCDSB) Sandra Figliomeni - Toronto Catholic District School Board (TCDSB) (Principle (Our Lady Peace Catholic School))	2022-11-09	Email	Hydro One emailed the Our Lady Peace Catholic
Interest Groups District School Board	Olivet School	Laura Braam - Olivet School (Principal)	2022-11-10	Email	Hydro One emailed an invitation to Olivet Schoo Houses (November 16 and 17) and offered to sch about the project, Class EA process, opportunity date.
•	Toronto Catholic District School Board (TCDSB)	Jose Couto - Toronto Catholic District School Board (TCDSB) Sandra Figliomeni - Toronto Catholic District School Board (TCDSB) (Principle (Our Lady Peace Catholic School))	2022-11-10	Email	Hydro One emailed the Our Lady Peace Catholic
Interest Groups District School Board	Olivet School	Laura Braam - Olivet School (Principal)	2022-11-10	Email	Hydro One emailed the Principal of Olivet Schoo
Interest Groups District School Board	Olivet School	Laura Braam - Olivet School (Principal)	2022-11-11	Email	Hydro One emailed the Principal of Olivet Schoo
Government Interest Groups	Martingrove Collegiate Institute Toronto District School Board (TDSB)	Martingrove Collegiate Institute Martingrove Collegiate Institute - Toronto District School Board (TDSB)	2022-11-14	Email	Hydro One emailed the Principal of Martingrove provide a briefing on the Etobicoke Greenway pr
•	Toronto District School Board (TDSB)	Princess Margaret Junior School - Toronto District School Board (TDSB) (Princess Margaret Junior School)	2022-11-14	Email	Hydro One emailed the Principal of Princess Mar provide a briefing on the Etobicoke Greenway pr

od Junior School for the upcoming two in-person 17) and offered a virtual briefing. Invitation included eliminary concept for reimaging the corridor, and

bal of St. Gregory Catholic School for the upcoming two er 16 and 17) and offered a virtual briefing. Invitation ocess, preliminary concept for reimaging the corridor,

pal of Our Lady Peace Catholic School for the upcoming ember 16 and 17) and offered a virtual briefing. Class EA process, preliminary concept for reimaging the

thouse School Council for the upcoming November .7) and offered to schedule a virtual briefing. Invitation pcess, opportunity to re-imagine the corridor and

unior School for the upcoming two in-person 17) and offered a virtual briefing. Invitation included eliminary concept for reimaging the corridor, and

lic School to confirm availability for briefing.

ool for the upcoming November Community Open schedule a virtual briefing. Invitation included details ity to re-imagine the corridor and materials shared to

lic School to confirm availability for briefing.

ool to schedule a virtual briefing on November 28.

ool to schedule a virtual briefing on November 28.

ve Collegiate Institute to follow-up on a request to project.

argaret Junior School to follow-up on a request to project.

Categorization	Organisations	Stakeholders	Date	Type of communication	Summary
Interest Groups	John G. Althouse Middle	John G. Althouse Middle School	2022-11-14	Email	Hydro One emailed the Principal of John G. Altho
District School Board	School				briefing on the Etobicoke Greenway project.
Interest Groups	South Eatonville Residents Association	Irene Jones - South Eatonville Residents Association	2022-11-17	Comment Form	A member of the public provided Hydro One the November 17.
Municipal	City of Toronto	Al Rezoski - City of Toronto (Manager -	2022-11-17	Event (hosted)	Hydro One conducted a Community Open House
Government	South Eatonville Residents	Community Planning - North York District			community open houses to provide an update o
Interest Groups	Association	(West Section; Wards 6, 8, 15))			proposed line design, construction activities, pot
		Desiree Liu - City of Toronto (Planner -			
		Community Planning, Etobicoke-York)			
		Irene Jones - South Eatonville Residents			
	T . D :	Association	2022 44 22		
Municipal	Toronto District School	Alison Vicente - Toronto District School	2022-11-23	Email	Hydro One emailed Toronto District School Board
Government	Board (TDSB)	Board (TDSB)			week of November 28 to share more details abo
District School Board					included details about the project, Class EA proce corridor.
Municipal	Toronto District School	Erin Altosaar - Toronto District School Board	2022-11-23	Email	Hydro One emailed Toronto District School Board
Government	Board (TDSB)	(TDSB)			week of November 28 to share more details abo
District School Board					included details about the project, Class EA proce
N.A 1.1			2022 44 22	F	corridor.
Municipal	Toronto District School	Alison Gaymes San Vicente - Toronto District	2022-11-23	Email	Hydro One emailed Toronto District School Board
Government District School Board	Board (TDSB)	School Board (TDSB) (Superintendent)			week of November 28 to share more details abo
					included details about the project, Class EA proce corridor.
Municipal	Toronto District School	Patrick Nunziata - Toronto District School	2022-11-25	Email	Hydro One emailed Toronto District School Board
Government	Board (TDSB)	Board (TDSB) (School Board Trustee - Ward			week of November 28 to share more details abo
District School Board		3)			included details about the project, Class EA proce
					corridor.
Municipal	Toronto District School	Dan MacLean - Toronto District School	2022-11-25	Email	Hydro One emailed Toronto District School Board
Government	Board (TDSB)	Board (TDSB) (School Board Trustee - Ward			week of November 28 to share more details abo
District School Board		2)			included details about the project, Class EA proce
					corridor.
Municipal	Toronto District School	Dennis Hastings - Toronto District School	2022-11-25	Email	Hydro One emailed Toronto District School Board
Government	Board (TDSB)	Board (TDSB) (School Board Trustee - Ward			week of November 28 to share more details abo
District School Board		1)			included details about the project, Class EA proce
NAunisiaal	Tauauta District Cabaal	Dennie Hestinge - Tenente District Coloral	2022 44 26	Euro II	corridor.
Municipal	Toronto District School	Dennis Hastings - Toronto District School	2022-11-26	Email	Toronto District School Board Ward 1 Trustee en schedule a briefing.
Government District School Board	Board (TDSB)	Board (TDSB) (School Board Trustee - Ward 1)			
Municipal	Toronto District School	Mary Kokinakis - Toronto District School	2022-11-28	Email	Staff from the Toronto District School Board ema
Government	Board (TDSB)	Board (TDSB) (Administrative Assistant -	2022 11 20	Lindii	
District School Board		Sustainability, Facility Services and Planning)			

house School to follow-up on a request to provide a

neir comment form for the Community Open House on

se on November 17, 2022. This was the second of two e on the project including the Class EA process, otential project impacts and proposed mitigations.

ard Superintendent to schedule a virtual briefing the bout the project and understand feedback. Invitation bcess, and preliminary concept for reimaging the

ard Superintendent to schedule a virtual briefing the bout the project and understand feedback. Invitation bcess, and the preliminary concept for reimaging the

ard Superintendent to schedule a virtual briefing the bout the project and understand feedback. Invitation bcess, and the preliminary concept for reimaging the

ard Ward 3 Trustee to schedule a virtual briefing the bout the project and understand feedback. Invitation bcess, and the preliminary concept for reimaging the

ard Ward 2 Trustee to schedule a virtual briefing the bout the project and understand feedback. Invitation bcess, and the preliminary concept for reimaging the

ard Ward 1 Trustee to schedule a virtual briefing the bout the project and understand feedback. Invitation bcess, and the preliminary concept for reimaging the

emailed Hydro One that they will be in touch to

mailed Hydro One to schedule a meeting.

Categorization	Organisations	Stakeholders	Date	Type of communication	Summary
Interest Groups District School Board	Toronto Catholic District School Board (TCDSB)	Jose Couto - Toronto Catholic District School Board (TCDSB) Sandra Figliomeni - Toronto Catholic District School Board (TCDSB) (Principle (Our Lady Peace Catholic School))	2022-11-29	Meeting	Hydro One held a briefing with staff from Our La project. Purpose of the briefing was to share an u the preliminary concept for reimagining the corr
Interest Groups District School Board	Olivet School	Laura Braam - Olivet School (Principal)	2022-11-29	Email	Hydro One emailed the Principal of Olivet School
Municipal Government District School Board	Toronto District School Board (TDSB)	Mary Kokinakis - Toronto District School Board (TDSB) (Administrative Assistant - Sustainability, Facility Services and Planning)	2022-11-29	Email	Hydro One emailed Staff from the Toronto Distri
Interest Groups District School Board	Olivet School	Laura Braam - Olivet School (Principal)	2022-11-29	Email	The Principal of Olivet School emailed Hydro One
Municipal Government District School Board	Toronto District School Board (TDSB)	Mary Kokinakis - Toronto District School Board (TDSB) (Administrative Assistant - Sustainability, Facility Services and Planning)	2022-11-30	Email	Staff from the Toronto District School Board ema meeting link for December 8.
Interest Groups District School Board	Olivet School	Laura Braam - Olivet School (Principal)	2022-11-30	Email	The Principal of Olivet School emailed Hydro One
Interest Groups District School Board	Olivet School	Laura Braam - Olivet School (Principal)	2022-12-01	Email	Hydro One emailed the Principal of Olivet School
Municipal Government District School Board	Toronto District School Board (TDSB)	Dan MacLean - Toronto District School Board (TDSB) (School Board Trustee - Ward 2) Kristen Evers - Toronto District School Board (TDSB) (Green Projects Team Leader) Richard Christie - Toronto District School Board (TDSB) (Senior Manager, Sustainability)	2022-12-08	Meeting	Hydro One held a briefing with the Toronto Distr purpose of the briefing was to share an update a (EA) process, present the preliminary concept for respond to questions.
Interest Groups	Etobicoke Horticultural Society	Paula Bond - Etobicoke Horticultural Society	2023-02-16	Phone	A member of the Etobicoke Horticultural Society corridor.
Interest Groups	Etobicoke Horticultural Society	Paula Bond - Etobicoke Horticultural Society	2023-02-21	Phone	Hydro One called a member of the Etobicoke Ho for the Etobicoke Greenway Project. Hydro One the member requested for Hydro One to present details and follow-up by email.
Interest Groups	Etobicoke Horticultural Society	Paula Bond - Etobicoke Horticultural Society	2023-02-22	Email	Hydro One emailed the Etobicoke Horticultural S Greenway Project and requested a schedule to c
Interest Groups	Etobicoke Horticultural Society	Paula Bond - Etobicoke Horticultural Society	2023-02-22	Email	Etobicoke Horticultural Society emailed Hydro O every month excluding July and August.

Lady Peace Catholic School on the Etobicoke Greenway n update about the project, Class EA process, present prridor, understand feedback, and respond to questions.

ool to follow-up regarding their scheduled briefing.

trict School Board to share a Zoom meeting link.

ne to confirm their scheduled meeting time.

mailed Hydro One confirming that they had sent a

ne to thank them for their accomodations.

ool to schedule an in-person meeting or a call.

strict School Board and Ward 2 School Trustee. The e about the project, Class Environmental Assessment for reimagining the corridor, understand feedback, and

ty called Hydro One regarding re-imagining the

Horticultural Society regarding re-imagining the corridor e provided more information regarding re-imagining ent at a meeting. Hydro One committed to share more

I Society to provide details about the Etobicoke coordinate presenting at their upcoming meeting.

One to note that they meet the first Wednesday of

Appendix C8 General Public Record of Consultation



Date	Type of communication	Summary
2022-06-15	Flyer/ Unaddressed Notice	Hydro One mailed notices to members of the public inviting them to 2 Comm
		Open House. The invite contained details about the Etobicoke Greenway proje
		further stakeholder involvement.
2022-06-24	Phone	A member of the public called Hydro One to receive an explanation of what re
2022-06-24	Phone	A member of the public called Hydro One to register for the Community Open
2022-06-24	Email	Hydro One emailed a member of the public to provide project details and the
		Greenway Project.
2022-06-24	Email	Hydro One emailed a member of the public to provide project details and the Greenway Project.
2022-06-24	Email	A member of the public emailed Hydro One to express their interest in attend
2022-06-24	Email	Hydro One emailed a member of the public to thank them for confirming thei
		#1 on July 6, 2022.
2022-06-27	Phone	Hydro One returned a phone call to a member of the public to provide further
		Project.
2022-06-27	Phone	Hydro One returned a phone call to a member of the public to provide further
		Project.
2022-06-28	Email	Hydro One thanked a member of the public for confirming their registration for
2022-06-28	Email	Hydro One thanked a member of the public for confirming their registration for
2022-06-29	Phone	A member of the public called Hydro One to request further clarification rega
		Greenway Project.
2022-07-01	Email	A member of the public emailed Hydro One to register for the Community Op
2022-07-01	Email	A member of the public emailed Hydro One to register for the Community Op
2022-07-01	Email	A member of the public emailed Hydro One to register for the Community Op
2022-07-01	Email	A member of the public emailed Hydro One to register for the Community Op
2022-07-01	Email	A member of the public emailed Hydro One to register for Community Walk #
		requested the date and time of the event.
2022-07-01	Email	A member of the public emailed Hydro One to register for the Community Op
2022-07-01	Email	A member of the public emailed Hydro One to register for the Community Op
2022-07-01	Email	A member of the public emailed Hydro One to state that they will attend Com
		Road, if they are available on the confirmed date.
2022-07-01	Email	A member of the public emailed Hydro One to register for the Community Op
2022-07-01	Email	A member of the public emailed Hydro One to express interest in participating
		North Heights Road.
2022-07-01	Email	A member of the public emailed Hydro One to sign up for Community Walk #
2022-07-02	Email	A member of the public emailed Hydro One to register for the Community ope
2022-07-04	Email	A member of the public emailed Hydro One to register for the Community Op
2022-07-04	Email	A member of the public emailed Hydro One to register for the Community ope
2022-07-04	Email	A member of the public emailed Hydro One to register for the Community Op
2022-07-05	Email	Hydro One emailed a member of the public to share project details, confirmed
		House, and responded to questions about project details. Hydro One also share
		Etobicoke Greenway Project.

munity Open Houses and 1 Virtual Community oject and provided contact information for

reimagining the corridor meant. en House and Hydro One confirmed registration.

ne Notice of Commencement for the Etobicoke

e Notice of Commencement for the Etobicoke

nding the Open house on July 6, 2022. eir attendance for the Community Open House

ner information regarding the Etobicoke Greenway

ner information regarding the Etobicoke Greenway

for the Community Open House #2 on July 14.

for the Community Open House #1 on July 6.

garding the work involved with the Etobicoke

pen House #1 on July 6.

pen House #2 on July 14.

pen House #1 on July 6.

pen House #2 on July 14.

#3 Echo Valley Park to North Heights Road and

)pen House #2 on July 14.

pen House #1 on July 6.

ommunity Walk #4 North Heights Road to Eglinton

Dpen House #1 on July 6. ing in Community Walk #3 Echo Valley Park to

3 Echo Valley Park to North Heights Road.

open House #2 on July 14.

pen House #1 on July 6.

open House #2 on July 14.

pen House on July 6.

ned attendance to upcoming Community Open hared the Notice of Commencement for the

Date	Type of communication	Summary
2022-07-05	Email	Hydro One emailed a member of the public confirming their attendance to the
		of Commencement for the Etobicoke Greenway Project.
2022-07-05	Email	Hydro One emailed a member of the public confirming their attendance to the
		of Commencement for the Etobicoke Greenway Project.
2022-07-05	Email	Hydro One emailed a member of the public confirming their attendance to the
		of Commencement for the Etobicoke Greenway Project.
2022-07-05	Email	Hydro One emailed a member of the public confirming their attendance to the
		of Commencement for the Etobicoke Greenway Project.
2022-07-05	Email	Hydro One emailed a member of the public confirming their attendance to the
		of Commencement for the Etobicoke Greenway Project.
2022-07-05	Email	Hydro One emailed a member of the public confirming their attendance to the
		of Commencement for the Etobicoke Greenway Project.
2022-07-05	Email	Hydro One emailed a member of the public confirming their attendance to the
		of Commencement for the Etobicoke Greenway Project.
2022-07-05	Email	Hydro One emailed a member of the public confirming their attendance to the
		of Commencement for the Etobicoke Greenway Project.
2022-07-05	Email	Hydro One emailed a member of the public confirming their attendance to the
		of Commencement for the Etobicoke Greenway Project.
2022-07-05	Email	Hydro One emailed a member of the public confirming their attendance to the
		of Commencement for the Etobicoke Greenway Project.
2022-07-05	Email	A member of the public emailed Hydro One to request the date and time of C
		Valley Park.
2022-07-05	Email	A member of the public emailed Hydro One to register for Community Works
2022-07-06	Event (hosted)	An in-person Community Open House was held on July, 6, 2022. This was the
		virtual meeting), with the intent of providing stakeholders with an opportunit
		feedback and respond to questions. During the meeting, Hydro One shared de
		process, reimagining the corridor, the rebuilding and energizing the line (inclu
2022-07-06	Email	A member of the public emailed Hydro One to thank them for Community Op
		found the session informative and provided suggestions to include housing in
2022-07-07	Email	A member of the public emailed Hydro One to ask for the dates of the commu
2022-07-07	Email	A member of the public emailed Hydro One requesting further information or
2022-07-09	Email	A member of the public emailed Hydro One to ask if they would be providing
		Houses on their website.
2022-07-10	Email	A member of the public emailed Hydro One to ask for the date of Community
2022-07-10	Email	A member of the public emailed Hydro One to ask the date of Community Wa
2022 07 10	Email	A member of the public empiled lively One to request the data and time of (
2022-07-10	Email	A member of the public emailed Hydro One to request the date and time of C
2022-07-11	Phone	A member of the public called Hydro One to inquire about registering for the
		they will participate in the Community Open House on July 14. Hydro One pro
2022 07 44		Community Open Houses and Virtual Information Sessions.
2022-07-11	Email	A member of the public emailed Hydro One to register for Community Walk #
2022-07-11	Email	A member of the public emailed Hydro One to register for Community Open H

the upcoming open house and shared the Notice the upcoming open house and shared the Notice

the upcoming open house and shared the Notice

the upcoming open house and shared the Notice

Community Walk #2 Mattice Avenue to Echo

kshop #1.

ne first of three meetings (two in-person and one nity to learn more about the project, listen to details about the Project need, the Class EA cluding vegetation requirements), and next steps.

Open House #1 on July 6. They stated that they in the hydro corridor.

munity walks.

on the 'no trespassing' signs in the hydro corridor.

ng the presentations and feedback from the Open

ity Walk #2 Mattice Avenue to Echo Valley Park.

Nalk #3 Echo Valley Park to North Heights Road.

f Community Workshop #1.

e virtual information sessions and stated that provided details on how to register for the

x #1 Dundas Street to Mattice Avenue.
n House #2 on July 14.

2022-07-11 Email Hydro One emailed a member of the public confirming their attend of Commencement for the Etobicoke Greenway Project. 2022-07-11 Email A member of the public emailed Hydro one to ask if they could protted the public suggested transforming the play area at Our Lady of Pearties Eto Valley multi-use trail. 2022-07-11 Email Hydro One emailed a member of the public to provide the project of the Etobicoke Greenway Project, and inquired to have a call. The notice Houses and Virtual Information Sessions. 2022-07-12 Email Hydro One emailed a member of the public to request a phone call questions about the Project. 2022-07-12 Email Hydro One emailed a member of the public to request a phone call questions about the Project. 2022-07-12 Email Hydro One emailed a member of the public to request additional in with 'no trespassing' signs in order to respond to questions. 2022-07-12 Email A member of the public emailed Hydro One to provide the location removed so members of the public continue to use the corrido removed so members of the public continue to use the corrido removed so members of the public emailed Hydro One to suggest the incorpor planes. 2022-07-12 Email A member of the public emailed Hydro One to suggest the incorpor planes. 2022-07-12 Email A member of the public emailed Hydro One to suggest the incorpor planes. 2022-07-12 Email A member of the public emailed Hydro One
2022-07-11EmailA member of the public emailed Hydro one to ask if they could pro the public suggested transforming the play area at Our Lady of Pea the Echo Valley multi-use trail.2022-07-11EmailHydro One emailed a member of the public to provide the project on Etobicoke Greenway Project, and inquired to have a call. The notice Houses and Virtual Information Sessions.2022-07-12EmailHydro One emailed a member of the public to request a phone call questions about the Project.2022-07-12EmailHydro One emailed a member of the public to request additional in with 'no trespassing' signs in order to respond to questions.2022-07-12EmailA member of the public can continue to use the corridor removed so members of the public can continue to use the corridor resolution to the situation.2022-07-12EmailA member of the public emailed Hydro One to suggest the incorpo planes.2022-07-12EmailA member of the public can continue to use the corridor removed so members of the public can continue to use the corridor resolution to the situation.2022-07-12EmailA member of the public emailed Hydro One to suggest the incorpo planes.2022-07-12EmailA member of the public emailed Hydro One to suggest the incorpo planes.2022-07-12EmailA member of the public emailed Hydro One to suggest the incorpo planes.
the public suggested transforming the play area at Our Lady of Pear the Echo Valley multi-use trail. 2022-07-11 Email Hydro One emailed a member of the public to provide the project. Etobicoke Greenway Project, and inquired to have a call. The notice Houses and Virtual Information Sessions. 2022-07-12 Email Hydro One emailed a member of the public to request a phone call questions about the Project. 2022-07-12 Email Hydro One emailed a member of the public to request a diltional in with 'no trespassing' signs in order to respond to questions. 2022-07-12 Email A member of the public can continue to use the corrido removed so members of the public can continue to use the corrido resolution to the situation. 2022-07-12 Email A member of the public emailed Hydro One to suggest the incorpo planes. 2022-07-12 Email A member of the public emailed Hydro One to suggest the incorpo planes.
the Echo Valley multi-use trail. 2022-07-11 Email Hydro One emailed a member of the public to provide the project Etobicoke Greenway Project, and inquired to have a call. The notic Houses and Virtual Information Sessions. 2022-07-12 Email Hydro One emailed a member of the public to request a phone call questions about the Project. 2022-07-12 Email Hydro One emailed a member of the public to request a dditional in with 'no trespassing' signs in order to respond to questions. 2022-07-12 Email A member of the public continue to use the corridor removed so members of the public continue to use the corridor removed so members of the public continue to use the corridor resolution to the situation. 2022-07-12 Email A member of the public emailed Hydro One to suggest the incorpo planes. 2022-07-12 Email A member of the public emailed Hydro One to thank them for the sublation.
2022-07-11EmailHydro One emailed a member of the public to provide the project Etobicoke Greenway Project, and inquired to have a call. The notic Houses and Virtual Information Sessions.2022-07-12EmailHydro One emailed a member of the public to request a phone cal questions about the Project.2022-07-12EmailHydro One emailed a member of the public to request a phone cal questions about the Project.2022-07-12EmailHydro One emailed a member of the public to request additional in with 'no trespassing' signs in order to respond to questions.2022-07-12EmailA member of the public emailed Hydro One to provide the location removed so members of the public can continue to use the corrido resolution to the situation.2022-07-12EmailA member of the public emailed Hydro One to express concerns wi resolution to the situation.2022-07-12EmailA member of the public emailed Hydro One to suggest the incorpo planes.2022-07-12EmailA member of the public emailed Hydro One to suggest the incorpo planes.2022-07-12EmailA member of the public emailed Hydro One to suggest the incorpo planes.
Etobicoke Greenway Project, and inquired to have a call. The notice Houses and Virtual Information Sessions.2022-07-12EmailHydro One emailed a member of the public to request a phone call questions about the Project.2022-07-12EmailHydro One emailed a member of the public to request additional in with 'no trespassing' signs in order to respond to questions.2022-07-12EmailA member of the public emailed Hydro One to provide the location removed so members of the public can continue to use the corrido2022-07-12EmailA member of the public emailed Hydro One to express concerns wi resolution to the situation.2022-07-12EmailA member of the public emailed Hydro One to suggest the incorpo planes.2022-07-12EmailA member of the public emailed Hydro One to suggest the incorpo planes.2022-07-12EmailA member of the public emailed Hydro One to suggest the incorpo planes.
Houses and Virtual Information Sessions.2022-07-12Email <t< td=""></t<>
2022-07-12EmailHydro One emailed a member of the public to request a phone call questions about the Project.2022-07-12EmailHydro One emailed a member of the public to request additional ir with 'no trespassing' signs in order to respond to questions.2022-07-12EmailA member of the public emailed Hydro One to provide the location removed so members of the public can continue to use the corrido2022-07-12EmailA member of the public emailed Hydro One to express concerns wi resolution to the situation.2022-07-12EmailA member of the public emailed Hydro One to suggest the incorpo planes.2022-07-12EmailA member of the public emailed Hydro One to suggest the incorpo planes.2022-07-12EmailA member of the public emailed Hydro One to thank them for the situation.
questions about the Project.2022-07-12EmailHydro One emailed a member of the public to request additional in with 'no trespassing' signs in order to respond to questions.2022-07-12EmailA member of the public emailed Hydro One to provide the location removed so members of the public can continue to use the corrido2022-07-12EmailA member of the public emailed Hydro One to express concerns with resolution to the situation.2022-07-12EmailA member of the public emailed Hydro One to suggest the incorpo planes.2022-07-12EmailA member of the public emailed Hydro One to suggest the incorpo planes.2022-07-12EmailA member of the public emailed Hydro One to suggest the incorpo planes.
2022-07-12EmailHydro One emailed a member of the public to request additional in with 'no trespassing' signs in order to respond to questions.2022-07-12EmailA member of the public emailed Hydro One to provide the location removed so members of the public can continue to use the corridor 2022-07-122022-07-12EmailA member of the public emailed Hydro One to express concerns with resolution to the situation.2022-07-12EmailA member of the public emailed Hydro One to suggest the incorpo planes.2022-07-12EmailA member of the public emailed Hydro One to suggest the incorpo planes.2022-07-12EmailA member of the public emailed Hydro One to suggest the incorpo planes.
with 'no trespassing' signs in order to respond to questions. 2022-07-12 Email A member of the public emailed Hydro One to provide the location removed so members of the public can continue to use the corridor removed so members of the public emailed Hydro One to express concerns with 'no the situation. 2022-07-12 Email A member of the public emailed Hydro One to express concerns with 'no the situation. 2022-07-12 Email A member of the public emailed Hydro One to suggest the incorport oplanes. 2022-07-12 Email A member of the public emailed Hydro One to suggest the incorport oplanes. 2022-07-12 Email A member of the public emailed Hydro One to thank them for the public emailed Hydro One to thank them for the public emailed Hydro One to thank them for the public emailed Hydro One to thank them for the public emailed Hydro One to thank them for the public emailed Hydro One to thank them for the public emailed Hydro One to thank them for the public emailed Hydro One to thank them for the public emailed Hydro One to thank them for the public emailed Hydro One to thank them for the public emailed Hydro One to thank them for the public emailed Hydro One to thank them for the public emailed Hydro One to thank them for the public emailed Hydro One to thank them for the public emailed Hydro One to thank them for the public emailed Hydro One to thank them for the public emailed Hydro One to thank them for the public emailed Hydro One to thank them for the public emailed Hydro One to thank them for the public emailed Hydro One to the public emailed Hyd
2022-07-12EmailA member of the public emailed Hydro One to provide the location removed so members of the public can continue to use the corridor2022-07-12EmailA member of the public emailed Hydro One to express concerns with resolution to the situation.2022-07-12EmailA member of the public emailed Hydro One to suggest the incorpor planes.2022-07-12EmailA member of the public emailed Hydro One to suggest the incorpor planes.2022-07-12EmailA member of the public emailed Hydro One to suggest the incorpor planes.2022-07-12EmailA member of the public emailed Hydro One to thank them for the station.
removed so members of the public can continue to use the corridor2022-07-12EmailA member of the public emailed Hydro One to express concerns with resolution to the situation.2022-07-12EmailA member of the public emailed Hydro One to suggest the incorpor planes.2022-07-12EmailA member of the public emailed Hydro One to suggest the incorpor planes.2022-07-12EmailA member of the public emailed Hydro One to suggest the incorpor planes.
2022-07-12EmailA member of the public emailed Hydro One to express concerns with resolution to the situation.2022-07-12EmailA member of the public emailed Hydro One to suggest the incorpor planes.2022-07-12EmailA member of the public emailed Hydro One to suggest the incorpor planes.2022-07-12EmailA member of the public emailed Hydro One to thank them for the public emailed Hydro One to the public emailed Hydro One to the public emailed Hydro One to the public emailed Hydro One
resolution to the situation.2022-07-12EmailA member of the public emailed Hydro One to suggest the incorpo planes.2022-07-12EmailA member of the public emailed Hydro One to thank them for the public emai
2022-07-12EmailA member of the public emailed Hydro One to suggest the incorpo planes.2022-07-12EmailA member of the public emailed Hydro One to thank them for the public emailed Hydro O
planes.2022-07-12EmailA member of the public emailed Hydro One to thank them for the public emailed Hydro One to t
2022-07-12 Email A member of the public emailed Hydro One to thank them for the
regarding tower locations and health implications.
2022-07-13PhoneHydro One called a member of the public to schedule a site visit to
2022-07-13 Email A member of the public emailed Hydro to request information abo
2022-07-13 Email Hydro One emailed a member of the public confirming their attended
of Commencement for the Etobicoke Greenway Project.
2022-07-13 Email A member of the public emailed Hydro One to register for the Com
2022-07-14PhoneA member of the public called Hydro One and left a voicemail, requ
Greenway Project.
2022-07-14 Email A member of the public emailed Hydro One to register for Commu
2022-07-14EmailA member of the public emailed Hydro One to register for the Com
2022-07-14Event (hosted)An in-person Community Open House was held on July, 14, 2022. T
virtual meeting), with the intent of providing stakeholders with an
feedback and respond to questions. During the meeting, Hydro On
process, reimagining the corridor, the rebuilding and energizing the
2022-07-18PhoneHydro One called a member of the public to share additional inform
2022-07-18 Email A member of the public emailed Hydro One to list the date and time
2022-07-19MeetingHydro One had a meeting with a member of the public to provide r
project need, anticipated work required, and vegetation requireme
member of the public had concerns with Electric and Magnetic Fiel
additional details by email and connect the resident with Hydro On
2022-07-19 Email Hydro One emailed a member of the public to thank them for attem
that their comments have been shared with Hydro One's internal t
2022-07-21 Phone Hydro One called a member of the public to share more details abo
2022-07-21PhoneHydro One called a member of the public to share details of the for
how the public can participate in the virtual session.

the upcoming open house and shared the Notice

s or resources to similar projects. The member of I and to implement a cycle path in the corridor to

ncluding Notice of Commencement for the ed logistical details for the Community Open

er understand comments and respond to

on regarding the location of the hydro corridor

'no trespassing' signs and requested they be alking trail.

ng on their property and requested a successful

vegetable gardens to buffer noise from cars and

n House and provided questions to Hydro One

understand the concerns presented.

nunity Open House #2 on July 14.

the upcoming open house and shared the Notice

Open House #2 on July 14.

o speak with someone about the Etobicoke

n House #2 on July 14.

Open House # 2 on July 14.

the first of three meetings (two in-person and one nity to learn more about the project, listen to details about the Project need, the Class EA cluding vegetation requirements), and next steps.

egarding the Etobicoke Greenway Project. re available to meet.

ormation about the proposed project including, bond to questions and listen to feedback. The lydro One stated that they would provide th specialist.

e Community Open House #2 on July 14 and stated address their concerns.

tobicoke Greenway Project.

the Virtual Information Session on July 21 and

Date	Type of communication	Summary
2022-07-21	Phone	Hydro One called a member of the public to share details of the format for the
		how the public can participate in the virtual session.
2022-07-21	Phone	Hydro One called a member of the public and left a voice message with detail
		Information Session on July 21.
2022-07-21	Phone	Hydro One called a member of the public and left a voice message with detail
		Information Session on July 21.
2022-07-21	Email	Hydro One emailed a member of the public confirming their attendance to the
		of Commencement for the Etobicoke Greenway Project.
2022-07-21	Email	Hydro One emailed a member of the public to thank them for their feedback
		confirmed their participation to upcoming Community Open Houses. Hydro O
		considered as the project moves forward to further planning stages.
2022-07-21	Email	A member of the public emailed Hydro One to state that the electronic phone
		entire message can not be heard.
2022-07-21	Email	A member of the public emailed Hydro One to request more information for (
		Heights Road.
2022-07-21	Email	A member of the public emailed Hydro One to register for Community Walk #
2022-07-21	Email	A member of the public emailed Hydro One to register for Community Walk #
2022-07-21	Email	A member of the public emailed Hydro One to thank them for the Virtual Info
		community walk and requested more information on tree removal near their
2022-07-21	Email	A member of the public emailed Hydro One to ask a question that was not ad
		The member of the public expressed concerns with Electric and Magnetic Field
2022-07-21	Email	A member of the public emailed Hydro One to thank them for the Virtual Info
		include in the hydro corridor. The member of the public expressed interest in
2022-07-22	Phone	Hydro One returned a phone call to a member of the public to provide details
	i none	participate in the virtual information session on July 21st.
2022-07-22	Email	A member of the public emailed Hydro One to request to be notified of the ne
2022-07-22	Lindi	Greenway project once it's scheduled.
2022-07-22	Email	A member of the public emailed Hydro One to ask about the cost of maintaini
2022-07-22	Lilidii	and who would pay for the amenities.
2022-07-23	Email	A member of the public emailed Hydro One to ask where they can obtain mor
2022-07-23	Ellian	
2022-07-23	Email	project. A member of the public emailed Hydro One to register for Community Walk #
2022-07-23	Email	A member of the public emailed Hydro One to register for Community Wark#
2022-07-23	Email	A member of the public emailed Hydro One to register for Community Worksh
2022-07-25	Phone	Hydro One called a member of the public to provide more information on eng
2022-07-25	Phone	One shared the approach to vegetation work and provided more details about
		member of the public stated that trees are very important. Hydro One stated
2022_07_25	Email	upcoming walks and schedule a meeting with the member of the public in the
2022-07-25	Email	A member of the public emailed Hydro One to apologize for not attending the run area in hydro corridor.
2022-07-25	Email	A member of the public emailed Hydro One to ask if the if the wires could be l
2022-07-23	Phone	Hydro One called a member of the public to follow up to their inquiry about v
		21. Hydro One left a voicemail.

the Virtual Information Session on July 21 and

ails around how to participate in the Virtual

ails around how to participate in the Virtual

the upcoming open house and shared the Notice

k regarding reimagining the corridor, and One noted that the feedback received will be

ne calls from Hydro One do work properly and the

r Community Walk #3 Echo Valley Park to North

#3 Echo Valley Park to North Heights Road.

k #2 Mattice Avenue to Echo Valley Park. Iformation Session, and registered for the Pir property.

addressed during the Virtual Information Session. ields (EMF).

nformation Session and provide suggestions to in the registerng for a community walk.

ils about the project as they were unable to

next workshop for the south end of the Etobicoke

ining community amenities in the hydro corridor

nore information about the Etobicoke Greenway

K#4 North Heights Road to Eglinton Road.

kshop #1.

kshop #2.

ingagement plans for the summer and fall. Hydro out the Environmental Study Report (ESR). The ed that they will provide more information for the coming months.

he meetings and suggested the addition of a dog

e buried in certain areas.

vegetation work at the virtual meeting on July

Date	Type of communication	Summary
2022-07-27	Phone	Hydro One had a phone call with a member of the public to discuss their conc
		member of the public requested more information on tower locations and Hy
		house. Hydro One committed to investigating the maintenance of the berm.
2022-07-27	Phone	Member of the public reached out to Hydro One to understand more details a
2022-07-27	Email	Hydro One emailed a member of the public to thank them for participating in
		phone call with the member of the public to go over their concerns with flood Commencement.
2022-07-27	Email	Hydro One emailed a member of the public to respond to a question they had
		regarding the project location and assessment process. Hydro One provided t
2022-07-27	Email	A member of the public emailed Hydro One to request more information on t
2022-07-27	Email	A member of the public emailed Hydro One to state that they are available fo information.
2022-07-28	Email	Hydro One emailed a member of the public to thank them for their feedback
2022 07 28	Email	noted that the feedback received will be considered as the project moves for
2022-07-28	Ellidii	Hydro One emailed a member of the public to thank them for their feedback that the feedback received will be considered as the project moves forward to
2022-07-28	Email	Hydro One emailed a member of the public to thank them for their feedback
		feedback received will be considered as the project moves forward to further
2022-07-28	Email	A member of the public emailed Hydro One to thank them.
2022-07-31	Email	A member of the public emailed Hydro One to register for Community Works
2022-07-31	Email	A member of the public emailed Hydro One to register for a Community Walk
2022-07-31	Email	A member of the public emailed Hydro One to register for Community Walk #
2022-08-01	Email	A member of the public emailed Hydro One to recommend partnering with th (TRCA) and the Meadoway Project for pollinator restoration in the hydro corr
2022-08-02	Email	South Eatonville Residents Association emailed Hydro One, the Legislative Ass
		Council to provide a proposal. They proposed an off-leash dog area and asked
2022-08-02	Email	A member of the public emailed Hydro One to recommend a meadow garden
2022-08-03	Flyer/ Unaddressed Notice	Hydro One mailed notices to members of the public inviting them to Commur 2022.
2022-08-03	Email	A member of the public emailed Hydro One to register for Community Walk #
2022-08-03	Email	Hydro One emailed a member of the public to thank them for attending the C
		information regarding Electric and Magnetic Fields (EMF) and stated that they
		addressing any health concerns individuals may have.
2022-08-03	Email	Hydro One emailed a member of the public to thank them for attending the C
		information regarding Electric and Magnetic Fields (EMF) and stated that the
		addressing any health concerns individuals may have.
2022-08-03	Email	Hydro One emailed a member of the public to thank them for attending the C
		information regarding Electric and Magnetic Fields (EMF) and stated that they
		addressing any health concerns individuals may have.
2022-08-03	Email	Hydro One emailed a member of the public to thank them for their feedback
		noted that all feedback will be considered in the design process for creating a
		be used once the project has been completed.
2022-08-03	Email	Hydro One emailed a member of the public to thank them for reaching out. H
		the virtual meeting are provided on their website. Hydro One provided the lin

ncerns regarding flooding on their property. The Hydro One provided mapping from the open

s about the project and markings in the corridor.

in the virtual meeting. Hydro One requested a oding. Hydro One provide the Notice of

ad. Hydro One provided additional details the Notice of Commencement.

n the Norseman corridor.

for a phone call and provided their contact

ck regarding community gardens. Hydro One orward to further planning stages.

k regarding future amenities. Hydro One noted to further planning stages.

ck regarding dog parks. Hydro One noted that the er planning stages.

kshop #2.

alk #3.

#4 North Heights Road to Eglinton Road.

the Toronto and Region Conservation Authority prridor.

Assembly of Ontario and the City of Toronto ed that their proposal be given consideration.

en as a restoration method.

unity walks and workshops on August 15, 17, 29,

#1 Dundas Street to Mattice Avenue.

e Open Houses. Hydro One provided additional ney are committed to understanding and

e Open Houses. Hydro One provided additional ney are committed to understanding and

e Open Houses. Hydro One provided additional ey are committed to understanding and

k regarding re-imagining the corridor. Hydro One a shared vision of how the hydro corridor could

Hydro One noted that panels and recordings of link to the project website.

Date	Type of communication	Summary
2022-08-03	Email	Hydro One emailed a member of the public to provide the project website lin
		the virtual meeting are available on their website.
2022-08-03	Email	Hydro One emailed a member of the public to provide general project details.
2022-08-03	Email	A member of the public emailed Hydro One stating their appreciation for Hyd
		to attend a community workshop.
2022-08-04	Email	Hydro One emailed a member of the public to provide more information rega
		trespassing signs'.
2022-08-04	Email	Hydro One emailed an invitation to members of the public for the upcoming fi
		two Community Workshops (August 29). Invitation included details about the
2022 08 04	Fmail	corridor, and materials shared to date.
2022-08-04	Email	Hydro One emailed an invitation to members of the public, South Eaton Resid upcoming community walks and workshops.
2022-08-04	Email	Hydro One emailed an invitation to members of the public for the upcoming fi
2022-08-04	Lindi	two Community Workshops (August 29). Invitation included details about the
		to date.
2022-08-04	Email	Hydro One emailed an invitation to members of the public for the upcoming fi
		two Community Workshops (August 29). Invitation included details about the
		to date.
2022-08-04	Email	A member of the public emailed Hydro One to register for Community Walk #
2022-08-04	Email	Hydro One emailed an invitation to members of the public for the upcoming fi
		two Community Workshops (August 29). Invitation included details about the
		to date.
2022-08-04	Email	Hydro One emailed an invitation to members of the public for the upcoming f
		two Community Workshops (August 29). Invitation included details about the
		to date.
2022-08-04	Email	Hydro One emailed an invitation to members of the public for the upcoming fi
		two Community Workshops (August 29). Invitation included details about the
2022.00.04	F	to date.
2022-08-04	Email	Hydro One emailed an invitation to members of the public for the upcoming fi
		two Community Workshops (August 29). Invitation included details about the to date.
2022-08-04	Email	Hydro One emailed an invitation to members of the public for the upcoming fi
	Linan	two Community Workshops (August 29). Invitation included details about the
		to date.
2022-08-04	Email	Hydro One emailed an invitation to members of the public for the upcoming fi
		two Community Workshops (August 29). Invitation included details about the
		to date.
2022-08-04	Email	Hydro One emailed an invitation to members of the public for the upcoming fi
		two Community Workshops (August 29). Invitation included details about the
		to date.
2022-08-04	Email	Hydro One emailed an invitation to members of the public for the upcoming fi
		two Community Workshops (August 29). Invitation included details about the
		to date.
2022-08-04	Email	Hydro One emailed an invitation to members of the public for the upcoming fi
		two Community Workshops (August 29). Invitation included details about the
		to date.

ink and stated that panels and recordings from

s.

dro One's response and to state their intention

garding Hydro One's approach to using 'no

; five Community Walks (August 15 and 17) and e project, Class EA process, re-imagining the

idents Groups and the City of Toronto for

; five Community Walks (August 15 and 17) and e project, Class EA process, and materials shared

g five Community Walks (August 15 and 17) and ne project, Class EA process, and materials shared

#5 Eglinton Road to Highway 401.

g five Community Walks (August 15 and 17) and ne project, Class EA process, and materials shared

g five Community Walks (August 15 and 17) and ne project, Class EA process, and materials shared

g five Community Walks (August 15 and 17) and ne project, Class EA process, and materials shared

; five Community Walks (August 15 and 17) and e project, Class EA process, and materials shared

g five Community Walks (August 15 and 17) and ne project, Class EA process, and materials shared

; five Community Walks (August 15 and 17) and e project, Class EA process, and materials shared

g five Community Walks (August 15 and 17) and ne project, Class EA process, and materials shared

; five Community Walks (August 15 and 17) and e project, Class EA process, and materials shared

g five Community Walks (August 15 and 17) and ne project, Class EA process, and materials shared

Date	Type of communication	Summary
2022-08-04	Email	Hydro One emailed an invitation to members of the public for the upcoming f
		two Community Workshops (August 29). Invitation included details about the
		to date.
2022-08-04	Email	Hydro One emailed an invitation to members of the public for the upcoming f
		two Community Workshops (August 29). Invitation included details about the
		to date.
2022-08-04	Email	Hydro One emailed an invitation to members of the public for the upcoming f
		two Community Workshops (August 29). Invitation included details about the
		to date.
2022-08-04	Email	Hydro One emailed an invitation to members of the public for the upcoming f
		two Community Workshops (August 29). Invitation included details about the
		to date.
2022-08-04	Email	Hydro One emailed an invitation to members of the public for the upcoming f
		two Community Workshops (August 29). Invitation included details about the
		to date.
2022-08-04	Email	Hydro One emailed an invitation to members of the public for the upcoming f
		two Community Workshops (August 29). Invitation included details about the
		to date.
2022-08-04	Email	Hydro One emailed an invitation to members of the public for the upcoming f
		two Community Workshops (August 29). Invitation included details about the
		to date.
2022-08-04	Email	Hydro One emailed an invitation to members of the public for the upcoming f
		two Community Workshops (August 29). Invitation included details about the
		to date.
2022-08-04	Email	Hydro One emailed an invitation to members of the public for the upcoming f
		two Community Workshops (August 29). Invitation included details about the
		to date.
2022-08-04	Email	Hydro One emailed an invitation to members of the public for the upcoming f
		two Community Workshops (August 29). Invitation included details about the
		to date.
2022-08-04	Email	Hydro One emailed an invitation to members of the public for the upcoming f
		two Community Workshops (August 29). Invitation included details about the
		to date.
2022-08-04	Email	Hydro One emailed an invitation to members of the public for the upcoming f
2022 00 04	Lindi	two Community Workshops (August 29). Invitation included details about the
		to date.
2022-08-04	Email	Hydro One emailed an invitation to members of the public for the upcoming f
2022-08-04	Lindi	two Community Workshops (August 29). Invitation included details about the
		to date.
2022-08-04	Email	Hydro One emailed an invitation to members of the public for the upcoming f
2022 00-04	Lindii	two Community Workshops (August 29). Invitation included details about the
		to date.
2022 08 04	Email	
2022-08-04	Email	Hydro One emailed an invitation to members of the public for the upcoming fi
		two Community Workshops (August 29). Invitation included details about the
		to date.

g five Community Walks (August 15 and 17) and ne project, Class EA process, and materials shared

g five Community Walks (August 15 and 17) and he project, Class EA process, and materials shared

g five Community Walks (August 15 and 17) and ne project, Class EA process, and materials shared

g five Community Walks (August 15 and 17) and ne project, Class EA process, and materials shared

; five Community Walks (August 15 and 17) and e project, Class EA process, and materials shared

g five Community Walks (August 15 and 17) and ne project, Class EA process, and materials shared

g five Community Walks (August 15 and 17) and ne project, Class EA process, and materials shared

g five Community Walks (August 15 and 17) and ne project, Class EA process, and materials shared

g five Community Walks (August 15 and 17) and ne project, Class EA process, and materials shared

g five Community Walks (August 15 and 17) and ne project, Class EA process, and materials shared

g five Community Walks (August 15 and 17) and ne project, Class EA process, and materials shared

g five Community Walks (August 15 and 17) and ne project, Class EA process, and materials shared

g five Community Walks (August 15 and 17) and ne project, Class EA process, and materials shared

g five Community Walks (August 15 and 17) and ne project, Class EA process, and materials shared

g five Community Walks (August 15 and 17) and ne project, Class EA process, and materials shared

Date	Type of communication	Summary
2022-08-04	Email	Hydro One emailed an invitation to members of the public for the upcoming fi
		two Community Workshops (August 29). Invitation included details about the
		to date.
2022-08-04	Email	Hydro One emailed an invitation to members of the public for the upcoming f
		two Community Workshops (August 29). Invitation included details about the
		to date.
2022-08-04	Email	Hydro One emailed an invitation to members of the public for the upcoming fi
		two Community Workshops (August 29). Invitation included details about the
		to date.
2022-08-04	Email	Hydro One emailed an invitation to members of the public for the upcoming fi
		two Community Workshops (August 29). Invitation included details about the
		to date.
2022-08-04	Email	Hydro One emailed an invitation to members of the public for the upcoming fi
		two Community Workshops (August 29). Invitation included details about the
		to date.
2022-08-04	Email	Hydro One emailed an invitation to members of the public for the upcoming fi
		two Community Workshops (August 29). Invitation included details about the
		to date.
2022-08-04	Email	A member of the public emailed Hydro One to register for Community Walk #
		August 17.
2022-08-04	Email	A member of the public emailed Hydro One to register for Community Walk #
2022-08-04	Email	A member of the public emailed Hydro One to state that they are unable to pa
		recommended that bike lanes and walking paths be situated in the middle of t
		housing fence line.
2022-08-04	Email	A member of the public emailed Hydro One to register for Community Walk #
2022-08-04	Email	A member of the public emailed Hydro One to register for Corridor Walk #4 or
2022-08-04	Email	A member of the public emailed Hydro One to thank them for their detailed re
		access in the hydro corridor.
2022-08-05	Phone	A member of the public called Hydro One to inquiry about markings on private
		stated that the gas line was marked by contractors as part of the geo-teching
2022-08-05	Email	Hydro One emailed a member of the public to thank them for their feedback r
		noted that all feedback will be considered in the design process for creating a
		be used once the project has been completed.
2022-08-05	Email	A member of the public emailed Hydro One to register for Corridor Walk #2 or
2022-08-05	Email	Hydro One emailed a member of the public to thank them for attending the V
		responded to questions shared during the meeting.
2022-08-05	Email	Hydro One emailed a member of the public to thank them for their feedback r
		provided an invitation for the upcoming five Community Walks (August 15 and
		29). Invitation included details about the project, Class EA process, and materi
2022-08-06	Email	A member of the public emailed Hydro One to register for Community Walk #
2022-08-08	Phone	Hydro One called a member of the public to better understand their comment
		activities in the corridor. Hydro One left a voicemail.
2022-08-08	Email	A member of the public emailed Hydro One to register for Corridor Walk #1 or
2022-08-08	Email	Hydro One emailed a member of the public that was having difficulties signing
2022 00 00	Enian	infaite entance a member of the public that has having announce signing

g five Community Walks (August 15 and 17) and he project, Class EA process, and materials shared

g five Community Walks (August 15 and 17) and ne project, Class EA process, and materials shared

g five Community Walks (August 15 and 17) and ne project, Class EA process, and materials shared

; five Community Walks (August 15 and 17) and e project, Class EA process, and materials shared

g five Community Walks (August 15 and 17) and ne project, Class EA process, and materials shared

; five Community Walks (August 15 and 17) and e project, Class EA process, and materials shared

#3 Echo Valley Park to North Heights Road on

#3 Echo Valley Park to North Heights Road.

participate in the community walk and of the hydro corridor to avoid traffic along the

#2 Mattice Avenue to Echo Valley Park. on August 17.

response to their inquiry about pedestrian

ate property near their gas lines. Hydro One ng studies.

k regarding re-imagining the corridor. Hydro One a shared vision of how the hydro corridor could

on August 15.

Virtual Information Session on July 21, and

k regarding re-imagining the corridor and and 17) and two Community Workshops (August erials shared to date.

#5 Eglinton Road to Highway 401.

ent regarding how the community can help with

on August 15.

ing up for a community walk. Hydro One noted

2022 08-88 Email A member of the public emailed hydro One to register for Community Wark ADDDDDDDDDDDDDDDDDDDDDDDDDDDDDDDDDDDD	Date	Type of communication	Summary
2022.08-09 Phone A member of the public called Hydra One to register for Community Wark H4 2022.08-09 Email Hydra One to register for Community Wark H4 2022.08-09 Email Hydra One to the sponse for Community Wark H4 2022.08-09 Email Hydra One to the sponse for Community Wark H4 2022.08-09 Email Member of the public on the sponse for Community Wark H4 2022.08-10 Phone Hydra One to the public to answer questions from the virtua on the public to answer questions from the virtua on the public to follow up to a new for the public to follow up to a new for the public to follow up to a new for the public to follow up to a new for the public to follow up to a new for the public to follow up to a new for the public to follow up to a new for the public to follow up to a new follow the public to follow up to a new follow the public to follow up to a new follow the public to follow up to a new follow the public to follow up to a new follow the public to follow up to a new follow the public to follow up to a new follow the public to follow up to a new follow the public to follow up to a new follow the public to follow up to a new follow the to attransmission with readiation with new follow public work at the public to follow up to a new follow the public to follow up to a new follow to the public to follow up to a new follow the public to follow up to a new follow the public to follow up to a new follow the public to follow up to a new follow the public to follow up to a new follow the public to follow up to a new follow the public to follow up to a new follow the public to follow up to a new follow the public work work to the public to follow up to a	2022-08-08	Email	A member of the public emailed Hydro One to register for Community Walk #
Cammany Workshop #2. 2022-08-09 Email Hydro One emailed a member of the public to thank them for their feedback provided and testals about the project. Class EA process, and matter property. 2022-08-09 Email Member of the public comailed Hydro One requesting to be consulted when it property. 2022-08-10 Phone Hydro One called a member of the public to answer questions from the virtua commantity outleach, and health implications from living close to transmission 2002-208-10 2022-08-10 Phone Hydro One called a member of the public to answer questions from the virtua commantity outleach, and health implications from living close to transmission 2002-208-10 2022-08-10 Phone Hydro One called a member of the public to flow up to an email to confirm interactions with residents regarding vegatation work on private property. 2022-08-10 Email Hydro One emailed an invitation to member of the public to the upcoming to date. 2022-08-10 Email An automatic email response was received from a member of the public work on private property. 2022-08-10 Email An automatic email terponse was received from a member of the public confirming upon house and one was the validation and the date. 2022-08-10 Email A member of the public emailed Hydro One to register for Community Walk for august 17. 2022-08-10 Email A member of the	2022-08-08	Email	A member of the public emailed Hydro One to suggest an fenced in off-leash c
2022-08-09 Email Hydro One emailed a member of the public to bank them for their feedback, provided an invitation for the grounding five Community Walks (Agust 15 an 29). Invitation included details about the project, Class EA process, and mater a property. 2022-08-09 Email Members of the public on alled Hydro One requesting to be consulted when the project, Class EA process, and mater a property. 2022-08-10 Phone Hydro One called a member of the public to answer questions from the virtua community outreads. and health imged called a member of the public to answer and to confirm the virtua community outreads. and health imged called a property. 2022-08-10 Email Hydro One emailed an invitation to members of the public for answer and the upperty. 2022-08-10 Email Hydro One emailed an invitation to members of the public for the upcoming function for the upcoming functin for the upcoming functin for the upcoming f	2022-08-09	Phone	A member of the public called Hydro One to register for Community Walk #4 N
2022-08-09 Email Member of the public enailed Hydro Dne requesting to be consulted when trappetting to the public to answer questions from the virtue community outreach, and health implications from inorg close to transmission with residents regarding vegetation work on private property. 2022-08-10 Email Hydro One enailed a member of the public to answer questions from the virtue commonity workshops (August 29). Invitation included details about the property. 2022-08-10 Email An automatic email response was received from a member of public who was to biolock or eensway project community workshops (August 29). Invitation included details about the trappetting on the public enailed Hydro One to register for Community Walk for August 19 2022-08-10 Email A member of the public emailed Hydro One to register for Community Walk for August 19 2022-08-10 Email A member of the public emailed Hydro One to register for Community Walk for August 19 2022-08-10 Email A member of the public emailed Hydro One to as tor more information regarding vegetation was for the public emailed Hydro One to as tor more information regarding vegetation and was for the public emailed Hydro One to as tor more information regarding vegetation and was for the public emailed Hydro One to as tor more information regarding vegetation and was for the public emailed Hydro One to as the			Community Workshop #2.
222-08-09 Email Member of the public emailed Hydro One requesting to be consulted when tr 2022-08-10 Phone Hydro One called a member of the public to answer questions from the virtua community outreach, and health implications from living close to transmission 2022-08-10 Phone Hydro One called a member of the public to answer questions from the virtua community outreach, and health implications from living close to transmission 2022-08-10 Email Hydro One called a member of the public to follow up to an email to confirm in interactons with residents regarding vegetation work on private property. 2022-08-10 Email Hydro One emailed an invitation to members of the public for the upcoming for the community workhops (August 29). Invitation included details about the to date. 2022-08-10 Email An automatic email response was received from a member of public who was the to a store or public who was the public emailed Hydro One to register for Community Walk 4 2022-08-10 Email A member of the public emailed Hydro One to ask for more information regar Walk 43 and Community Walk 45. 2022-08-10 Email A member of the public emailed Hydro One to register for Community Walk 42. 2022-08-10 Email A member of the public emailed Hydro One to register for Community Walk 43. 2022-08-10 Email A member of the public emailed Hydro One to register for Community Walk 43. 2022-08-	2022-08-09	Email	Hydro One emailed a member of the public to thank them for their feedback r
2022-08-09 Email Member of the public emailed Hydro One requesting to be consulted when tr property. 2022-08-10 Phone Hydro One called a member of the public to answer questions from the virtua community outraach, and health implications from living close to transmission 2022-08-10 Phone Hydro One called a member of the public to be public to the public to confirm in the property. 2022-08-10 Email Hydro One called a member of the public to answer questions in the to community workshops (August 29). Invitation included details about the to date. 2022-08-10 Email An automatic email response was received from a member of public who was to take or one project community outen to register for Community Walk 4 2022-08-10 Email A member of the public emailed Hydro One to register for Community Walk 4 2022-08-10 Email A member of the public emailed Hydro One to ask for more information register for Community Walk 45. 2022-08-10 Email A member of the public canalled Hydro One to ask for more information register for Community Walk 45. 2022-08-10 Email A member of the public canalled Hydro One to ask for more information register for Community Walk 45. 2022-08-10 Email A member of the public canalled Hydro One to ask for more information register for Community W			provided an invitation for the upcoming five Community Walks (August 15 and
Constraint Constraint <thconstraint< th=""> Constraint Constrai</thconstraint<>			29). Invitation included details about the project, Class EA process, and materi
2022-08-10 Phone Hydro One called a member of the public to answer questions from the virtua community outreach, and health implications from hydro go to transmission. 2022-08-10 Phone Hydro One called a member of the public to answer questions from the virtua community workshops (August 29). Invitation included details about the to date. 2022-08-10 Email Hydro One called an invituation to members of the public to the upcoming from to community workshops (August 29). Invitation included details about the to date. 2022-08-10 Email A nutomatic email response was received from a member of public who was Erboicoxe Greenway project community open houses and walks. 2022-08-10 Email A member of the public emailed Hydro One to register for Community Walk # 2022-08-10 Email A member of the public emailed Hydro One to register for Community Walk # 2022-08-10 Email A member of the public emailed Hydro One to register for Community Walk # 2022-08-10 Email A member of the public emailed Hydro One to register for Community Walk # 2022-08-10 Email Hydro One emailed a member of the public emailed Hydro One to register for Community Walk # 2022-08-10 Email Hydro One provided an email response to a member of the public confirming providing a community Walk # Soc 2022-08-10 Email Hydro One emailed a member of the public to rovi	2022-08-09	Email	Member of the public emailed Hydro One requesting to be consulted when tre
2022-08-10 Phone Hydro One called a member of the public to follow up to an email to confirm 1 interactions with residents regarding vegetation work on private property. 2022-08-10 Email Hydro One emailed an invitation to members of the public for the upcoming f two Community Workshops (August 29). Invitation included details about the to date. 2022-08-10 Email An automatic email regions was received from a member of public work on private property. 2022-08-10 Email A member of the public emailed Hydro One to register for Community Walk for August 21). 2022-08-10 Email A member of the public emailed Hydro One to register for Community Walk for August 21. 2022-08-10 Email A member of the public emailed Hydro One to register for Community Walk for August 21. 2022-08-10 Email A member of the public emailed Hydro One to as for more information regar Walk for American member of the public emailed Hydro One to as for more information regar Walk for and Community Walk for American American August 1. 2022-08-10 Email A member of the public emailed Hydro One to inquire about the starting locat August 1. 2022-08-10 Email Amember of the public emailed Hydro One to inquire about the starting locat August 1. 2022-08-10 Email Apdro One emailed a member of the public emailed Hydro One to inquire about the starting locat August 1. 2022-08-10 Email			property.
2022-08-10 Phone Hydro One called a member of the public to follow up to an email to confirm interactions with residents regarding vegetation work on private property. 2022-08-10 Email Hydro One emailed an invitation to members of the public for the upcoming f 2022-08-10 Email Hydro One emailed an invitation to members of the public work on private property. 2022-08-10 Email An automatic email response was received from a member of public who was tectived from a member of public who was tectived from a member of public work on prister for Community Walk 4 2022-08-10 Email A member of the public emailed Hydro One to register for Community Walk 4 2022-08-10 Email A member of the public emailed Hydro One to register for Community Walk 4 2022-08-10 Email A member of the public emailed Hydro One to register for Community Walk 4 2022-08-10 Email Member of the public emailed Hydro One to register for Community Walk 45. 2022-08-10 Email Hydro One emailed a member of the public confirming providing a community notice with details about the confirming value 45. 2022-08-10 Email Hydro One emailed a member of the public to thank them for participating in Hydro One emailed a member of the public to thank them for participating in community Walk 45. 2022-08-10 Email Hydro One emailed a member of the public to answer questions raised duri	2022-08-10	Phone	Hydro One called a member of the public to answer questions from the virtual
2022-08-10 Email Hydro One emailed an invitation to members of the public for the upcoming for to observe the upcoming of the upcoming for the upcome			community outreach, and health implications from living close to transmissior
2022-08-10 Email Hydro One emailed an invitation to members of the public for the upcoming for the upcoming for date. 2022-08-10 Email An automatic email response was received from a member of public who was received from a member of the public emailed Hydro One to register for Community Walk # August 17. 2022-08-10 Email A member of the public emailed Hydro One to register for Community Walk # 2022-08-10 2022-08-10 Email A member of the public emailed Hydro One to register for Community Walk # 3 and Community Walk # 3 and Community Walk # 3 and Community Walk # 3. 2022-08-10 Email Hydro One provided a member of the public remailed Hydro One to inquire about the starting locat to participate in both Community Walk # 3. 2022-08-10 Email Hydro One emailed a member of the public remained Walk for One emailed a member of the public remained Walk for One emailed a member of the public remained Walk # 3 and Community Walk # 3. 2022-08-10 Email Hydro One emailed a member of the public remained Walk # 3 and Community Walk # 3. 2022-08-10 Email Hydro One emailed a member of the public remained Walk # 3 and Community Walk # 3. 2022-08-10 Email Hydro One emailed a member of the	2022-08-10	Phone	Hydro One called a member of the public to follow up to an email to confirm t
1 two Community Workshops (August 29). Invitation included details about the to date. 2022-08-10 Email An automatic email response was received from a member of public who was tobicke Greenway project community open houses and walks. 2022-08-10 Email A member of the public emailed Hydro One to register for Community Walk # August 17. 2022-08-10 Email A member of the public emailed Hydro One to register for Community Walk # August 17. 2022-08-10 Email A member of the public emailed Hydro One to a sk for more information regare Walk # 3 and Community Walk # August 17. 2022-08-10 Email Hydro One provided a member of the public to provide more information regare was received the data is about upcoming walks and workshop 2022-08-10 Email Hydro One emailed amember of the public to provide more information regare walk # 3 and Community Walk # 3 and Community Walk # 5. 2022-08-10 Email Hydro One mailed a member of the public to provide more information or to to participate in both Community Walk # 3 and Community Walk # 5. 2022-08-10 Email Hydro One mailed a member of the public to answer questions raised during invitation for the upcoming five Community Walk # 5. 2022-08-10 Email Hydro One emailed a member of the public to answer questions raised during invitation for the upcoming five Community Walk # 5. 2022-08-10 Email Hydro One emailed a mem			interactions with residents regarding vegetation work on private property.
2022-08-10 Email An automatic email response was received from a member of public who was Ecoived from a member of public who was Ecoived community open houses and walks. 2022-08-10 Email A member of the public emailed Hydro One to register for Community Walk # August 17. 2022-08-10 Email A member of the public emailed Hydro One to register for Community Walk # 2022-08-10 2022-08-10 Email A member of the public emailed Hydro One to register for Community Walk # 2022-08-10 2022-08-10 Email A member of the public emailed Hydro One to ask for more information regar Walk #3 and Community Walk #5. 2022-08-10 Email Hydro One emailed a member of the public to provide more information or to to participate in both Community Walk #5. 2022-08-10 Email Hydro One emailed a member of the public to provide more information or to to participate in both Community Walk #5. 2022-08-10 Email Hydro One emailed a member of the public to provide more information or to to participate in both Community Walk #5. 2022-08-10 Email Hydro One emailed a member of the public to answer questions raised during include more information or to to participate in both Community Walk #6. 2022-08-10 Email Hydro One emailed a member of the public to answer questions raised during include details about the project, Class EA process, and materials shared to conclude the project, Class EA process, and materials shared to conclude	2022-08-10	Email	Hydro One emailed an invitation to members of the public for the upcoming fi
2022-08-10 Email An automatic email response was received from a member of public who was Etobicoke Greenway project community open houses and walks. 2022-08-10 Email A member of the public emailed Hydro One to register for Community Walk # August 17. 2022-08-10 Email A member of the public emailed Hydro One to register for Community Walk # 3 and Community Walk # 5. 2022-08-10 Email Hydro One ernailed a member of the public to provide more information on to participate in both Community Walk # 3 and Community Walk # 5. 2022-08-10 Email Hydro One enailed a member of the public to the starting locat to participate in both Community Walk # 3 and Community Walk # 5. 2022-08-10 Email A member of the public mailed Hydro One to inquire about the starting locat to participate in both Community Walk # 3 and Community Walk # 5. 2022-08-10 Email A member of the public consister for Community Walk # 5. 2022-08-10 Email Hydro One enailed a member of the public to starticipating in the corridor po thydro One to inquire about the starting locat the starting locat the starting locat the public mailed Hydro One to inquire about the starticipating in thouse to the upub			two Community Workshops (August 29). Invitation included details about the
2022-08-10 Email A member of the public emailed Hydro One to register for Community Walk # 2022-08-10 Email A member of the public emailed Hydro One to register for Community Walk # 2022-08-10 Email A member of the public emailed Hydro One to register for Community Walk # 2022-08-10 Email A member of the public emailed Hydro One to ask for more information regar 2022-08-10 Email A member of the public emailed hydro One to ask for more information on the provided an email response to a member of the public confirming providing a community Nalk #5. 2022-08-10 Email Hydro One provided an email response to a member of the public to provide more information on the participate in both Community Walk #5. 2022-08-10 Email Hydro One noted that GH3 Inc. was hired for the re-imagining the corridor po Hydro One noted that GH3 Inc. was hired for the re-imagining the corridor po Hydro One noted that GH3 Inc. was hired for the re-imagining the corridor po invitation for the upositic of the show requestions raised during invitation for the upositic for thank them for participating in invitation for the upositic for the public to answer questions raised during invitation for the upositic for the public to answer questions raised during invitation for the upositic for the upositic stand to constrained and member of the public to answer questions raised during invitation for the upositing five Community Walk \$2. 2022-08-10 Email Hydro One emailed a member of the public to answer questions raised during invitation for the upositing			to date.
2022-08-10 Email A member of the public emailed Hydro One to register for Community Walk # August 17. 2022-08-10 Email A member of the public emailed Hydro One to register for Community Walk # 5. 2022-08-10 Email A member of the public emailed Hydro One to ask for more information regar Walk #3 and Community Walk #5. 2022-08-10 Email Hydro One provided an email response to a member of the public confirming providing a community notice with details about upcoming walks and worksh 2022-08-10 Email Hydro One emailed a member of the public to provide more information on to participate in both Community Walk #5. 2022-08-10 Email A member of the public emailed Hydro One to inquire about the starting local to participate in both Community Walk #3 and Community Walk #5. 2022-08-10 Email Hydro One emailed a member of the public to answer questions raised during invitation for the upcoming five Community Walk #3 and Community Walk #5. 2022-08-10 Email Hydro One emailed a member of the public to answer questions raised during invitation for the upcoming five Community Walk #3 and Community Walk #3 and Community Walk #3. 2022-08-10 Email Hydro One emailed a member of the public to answer questions raised during invitation for the upcoming five Community Walks (August 15 and 17) and tw included details about the project, Class EA process, and materials shared to co munity Walks (August 15 and 17) and tw included details about the project, Class EA process, and m	2022-08-10	Email	An automatic email response was received from a member of public who was
August 17. August 17. 2022-08-10 Email A member of the public emailed Hydro One to register for Community Walk #2 2022-08-10 Email Member of the public emailed Hydro One to ask for more information regare Walk #3 and Community Walk #5. 2022-08-10 Email Hydro One provided an email response to a member of the public confirming providing a community notice with details about upcoming walks and workshow to participate in both Community Walk #3. 2022-08-10 Email Hydro One emailed a member of the public to provide more information on the to participate in both Community Walk #3 and Community Walk #5. 2022-08-10 Email A member of the public confirming providing a community walk #3 and Community Walk #3. 2022-08-10 Email Hydro One emailed a member of the public to thank them for participating in the corridor polyce on the public to thank them for participating in Hydro One emailed a member of the public to thank them for participating in invitation for the upcoming five Community Walk #3 and Community Walk #3. 2022-08-10 Email Hydro One mailed a member of the public to thank them for participating in invitation for the upcoming five Community Walk #3 and Community Walk #3. 2022-08-10 Email Hydro One emailed a member of the public to answer questions raised during invitation for the upcoming five Community Walk #3. 2022-08-10 Email Hydro One emailed a member of the public to answer questions raised during invi			Etobicoke Greenway project community open houses and walks.
2022-08-10 Email A member of the public emailed Hydro One to register for Community Walk 4 2022-08-10 Email A member of the public emailed Hydro One to ask for more information regar 2022-08-10 Email Hydro One provided an email response to a member of the public confirming providing a community Walk 45. 2022-08-10 Email Hydro One emailed a member of the public to provide more information or to participate in both Community Walk 45. 2022-08-10 Email A member of the public emailed Hydro One to inquire about the starting locat to participate in both Community Walk 43 and Community Walk 45. 2022-08-10 Email A member of the public emailed Hydro One to inquire about the starting locat to participate in both Community Walk 45. 2022-08-10 Email Hydro One emailed a member of the public to thank them for participating in Hydro One emailed a member of the public to answer questions raised during invitation for the upcoming five Community Walk 45. 2022-08-10 Email Hydro One emailed a member of the public to answer questions raised during invitation for the upcoming five Community Walk 45. 2022-08-10 Email Hydro One emailed a member of the public to answer questions raised during invitation for the upcoming five Community Walk 45. 2022-08-10 Email Hydro One emailed a member of the public to answer questions raised during invitation for the upcoming five Community Walks (August 15 and 17) and tw incl	2022-08-10	Email	A member of the public emailed Hydro One to register for Community Walk #4
2022-08-10 Email A member of the public emailed Hydro One to ask for more information regar Walk #3 and Community Walk #5. 2022-08-10 Email Hydro One provided an email response to a member of the public confirming providing a community notice with details about upcoming walks and worksh 2022-08-10 Email Hydro One emailed a member of the public to provide more information on ti to participate in both Community Walk #3. 2022-08-10 Email A member of the public emailed Hydro One to inquire about the starting locat to participate in both Community Walk #3. 2022-08-10 Email Hydro One emailed a member of the public to thank them for participating in Hydro One emailed a member of the public to answer questions raised during invitation for the upcoming five Community Walk #3. 2022-08-10 Email Hydro One emailed a member of the public to answer questions raised during invitation for the upcoming five Community Walks (August 15 and 17) and tw included details about the project, Class EA process, and materials shared to c 2022-08-10 Email Hydro One emailed a member of the public to answer questions raised during invitation for the upcoming five Community Walks (August 15 and 17) and tw included details about the project, Class EA process, and materials shared to c 2022-08-10 Email Hydro One emailed a member of the public to answer questions raised during invitation for the upcoming five Community Walks (August 15 and 17) and tw included details about the project, Class EA proce			August 17.
2022-08-10 Email Hydro One provided an email response to a member of the public confirming providing a community notice with details about upcoming walks and workshe 2022-08-10 Email Hydro One emailed a member of the public to provide more information on ti 2022-08-10 Email Hydro One emailed a member of the public to provide more information on ti 2022-08-10 Email Hydro One emailed a member of the public to inquire about the starting locat 2022-08-10 Email Hydro One emailed a member of the public to answer questions raised during invitation for the upcoming five Community Walks (August 15 and 17) and two included details about the project, Class EA process, and materials shared to conclusion of the upcoming five Community Walks (August 15 and 17) and two included details about the project, Class EA process, and materials shared to conclusion of the upcoming five Community Walks (August 15 and 17) and two included details about the project, Class EA process, and materials shared to conclusion of the upcoming five Community Walks (August 15 and 17) and two included details about the project, Class EA process, and materials shared to conclusion of the upcoming five Community Walks (August 15 and 17) and two included details about the project, Class EA process, and materials shared to conclusion of the upcoming five Community Walks (August 15 and 17) and two included details about the project, Class EA process, and materials shared to conclusion of the upcoming five Community Walks (August 15 and 17) and two included details about the project, Class EA process, and materials shared to conclusion of the upcoming five Community Walks (August 15 and 17) and two included details about the project, Class EA p	2022-08-10	Email	A member of the public emailed Hydro One to register for Community Walk #
2022-08-10 Email Hydro One provided an email response to a member of the public confirming providing a community notice with details about upcoming walks and worksh 2022-08-10 Email Hydro One emailed a member of the public to provide more information on the to participate in both Community Walk #3 and Community Walk #3 and Community Walk #3 and Community Walk #3 and Community Walk #45. 2022-08-10 Email A member of the public emailed Hydro One to inquire about the starting locat to participate in both Community Walk #3. 2022-08-10 Email Hydro One emailed a member of the public to thank them for participating in Hydro One emailed a member of the public to thank them for participating in invitation for the upcoming five Community Walks (August 15 and 17) and twe included details about the project, Class EA process, and materials shared to compare the subscience and the subscince and the subscience and the subscince and the subs	2022-08-10	Email	A member of the public emailed Hydro One to ask for more information regar
2022-08-10 Email Hydro One emailed a member of the public to provide more information on the to participate in both Community Walk #3 and Community Walk #5. 2022-08-10 Email A member of the public to provide more information on the to participate in both Community Walk #3 and Community Walk #5. 2022-08-10 Email A member of the public to thank them for participating in Hydro One one analled a member of the public to thank them for participating in Hydro One noted that GH3 Inc. was hired for the re-imagining the corridor por invitation for the upcoming five Community Walk (August 15 and 17) and two included details about the project, Class EA process, and materials shared to or control of the upcoming five Community Walks (August 15 and 17) and two included details about the project, Class EA process, and materials shared to or control or por the upcoming five Community Walks (August 15 and 17) and two included details about the project, Class EA process, and materials shared to or prove the upcoming five Community Walks (August 15 and 17) and two included details about the project, Class EA process, and materials shared to or prove the upcoming five Community Walks (August 15 and 17) and two included details about the project, Class EA process, and materials shared to or prove the upcoming five Community Walks (August 15 and 17) and two included details about the project, Class EA process, and materials shared to or prove the upcoming five Community Walks (August 15 and 17) and two included details about the project, Class EA process, and materials shared to or prove the upcoming five Community Walks (August 15 and 17) and two included details about the project, Class EA process, and materials shared to or invitation for the upcoming five Community Walks (August 15 and 17) and two included details about the project, Class EA p			Walk #3 and Community Walk #5.
2022-08-10 Email Hydro One emailed a member of the public to provide more information on the to participate in both Community Walk #3 and Community Walk #5. 2022-08-10 Email A member of the public emailed Hydro One to inquire about the starting local Hydro One emailed a member of the public to thank them for participating in Hydro One emailed a member of the public to thank them for participating in Hydro One emailed a member of the public to answer questions raised during invitation for the upcoming five Community Walks (August 15 and 17) and two included details about the project, Class EA process, and materials shared to the upcoming five Community Walks (August 15 and 17) and two included details about the project, Class EA process, and materials shared to the upcoming five Community Walks (August 15 and 17) and two included details about the project, Class EA process, and materials shared to the upcoming five Community Walks (August 15 and 17) and two included details about the project, Class EA process, and materials shared to the upcoming five Community Walks (August 15 and 17) and two included details about the project, Class EA process, and materials shared to the upcoming five Community Walks (August 15 and 17) and two included details about the project, Class EA process, and materials shared to the upcoming five Community Walks (August 15 and 17) and two included details about the project, Class EA process, and materials shared to the upcoming five Community Walks (August 15 and 17) and two included details about the project, Class EA process, and materials shared to the upcoming five Community Walks (August 15 and 17) and two included details about the project, Class EA process, and materials shared to the upcoming five Community Walks (August 15 and 17) and two included details about the project, Class EA process, and materials shared to the upcoming five Community Walks (Aug	2022-08-10	Email	Hydro One provided an email response to a member of the public confirming
icoparticipate in both Community Walk #3 and Community Walk #5. 2022-08-10 Email A member of the public emailed Hydro One to inquire about the starting locat 2022-08-10 Email Hydro One emailed a member of the public to thank them for participating in Hydro One emailed a member of the public to thank them for participating in Hydro One emailed a member of the public to answer questions raised during invitation for the upcoming five Community Walk (August 15 and 17) and two included details about the project, Class EA process, and materials shared to or invitation for the upcoming five Community Walks (August 15 and 17) and two included details about the project, Class EA process, and materials shared to or invitation for the upcoming five Community Walks (August 15 and 17) and two included details about the project, Class EA process, and materials shared to or invitation for the upcoming five Community Walks (August 15 and 17) and two included details about the project, Class EA process, and materials shared to or invitation for the upcoming five Community Walks (August 15 and 17) and two included details about the project, Class EA process, and materials shared to or invitation for the upcoming five Community Walks (August 15 and 17) and two included details about the project, Class EA process, and materials shared to or included details about the project, Class EA process, and materials shared to or included details about the project, Class EA process, and materials shared to or included details about the project, Class EA process, and materials shared to or included details about the project, Class EA process, and materials shared to or included details about the project, Class EA process, and materials shared tor or included details about the project, Class EA process, and			
2022-08-10 Email A member of the public emailed Hydro One to inquire about the starting local 2022-08-10 Email Hydro One emailed a member of the public to thank them for participating in 2022-08-10 Email Hydro One noted that GH3 Inc. was hired for the re-imagining the corridor po 2022-08-10 Email Hydro One emailed a member of the public to answer questions raised during invitation for the upcoming five Community Walks (August 15 and 17) and two included details about the project, Class EA process, and materials shared to or included details about the project, Class EA process, and materials shared to or included details about the project, Class EA process, and materials shared to or included details about the project, Class EA process, and materials shared to or included details about the project, Class EA process, and materials shared to or included details about the project, Class EA process, and materials shared to or included details about the project, Class EA process, and materials shared to or included details about the project, Class EA process, and materials shared to or included details about the project, Class EA process, and materials shared to or included details about the project, Class EA process, and materials shared to or included details about the project, Class EA process, and materials shared to or included details about the project, Class EA process, and materials shared to or included details about the project, Class EA process, and materials shared to or included details about the project, Class EA process, and materials shared to or included details about the project, Class EA process, and materials shared to or included details about the project, Class EA process, and materials shared to or included details about the project, Class EA pro	2022-08-10	Email	, , , , , , , , , , , , , , , , , , , ,
2022-08-10 Email Hydro One emailed a member of the public to thank them for participating in Hydro One noted that GH3 Inc. was hired for the re-imagining the corridor po 2022-08-10 Email Hydro One emailed a member of the public to answer questions raised during invitation for the upcoming five Community Walks (August 15 and 17) and two included details about the project, Class EA process, and materials shared to or invitation for the upcoming five Community Walks (August 15 and 17) and two included details about the project, Class EA process, and materials shared to or invitation for the upcoming five Community Walks (August 15 and 17) and two included details about the project, Class EA process, and materials shared to or invitation for the upcoming five Community Walks (August 15 and 17) and two included details about the project, Class EA process, and materials shared to or invitation for the upcoming five Community Walks (August 15 and 17) and two included details about the project, Class EA process, and materials shared to or invitation for the upcoming five Community Walks (August 15 and 17) and two included details about the project, Class EA process, and materials shared to or invitation for the upcoming five Community Walks (August 15 and 17) and two included details about the project, Class EA process, and materials shared to or invitation for the upcoming five Community Walks (August 15 and 17) and two included details about the project, Class EA process, and materials shared to or invitation for the upcoming five Community Walks (August 15 and 17) and two included details about the project, Class EA process, and materials shared to or invitation for the upcoming five Community Walks (August 15 and 17) and two invitation for the upcoming five Community Walks (August 15 and 17) and two invita			
Hydro One noted that GH3 Inc. was hired for the re-imagining the corridor point of the public to answer questions raised during invitation for the upcoming five Community Walks (August 15 and 17) and two included details about the project, Class EA process, and materials shared to community walks (August 15 and 17) and two included details about the project, Class EA process, and materials shared to community walks (August 15 and 17) and two included details about the project, Class EA process, and materials shared to community walks (August 15 and 17) and two included details about the project, Class EA process, and materials shared to community walks (August 15 and 17) and two included details about the project, Class EA process, and materials shared to community walks (August 15 and 17) and two included details about the project, Class EA process, and materials shared to community walks (August 15 and 17) and two included details about the project, Class EA process, and materials shared to community walks (August 15 and 17) and two included details about the project, Class EA process, and materials shared to community walks (August 15 and 17) and two included details about the project, Class EA process, and materials shared to community walks (August 15 and 17) and two included details about the project, Class EA process, and materials shared to community walks (August 15 and 17) and two included details about the project, Class EA process, and materials shared to community walks (August 15 and 17) and two included details about the project, Class EA process, and materials shared to community walks (August 15 and 17) and two included details about the project, Class EA process, and materials shared to community walks (August 15 and 17) and two included details about the project, Class EA process, and materials shared to community walks (August 15 and 17) and two included details about the project, Class EA process, and materials shared to community walks (August 15 and 17) and		Email	
2022-08-10EmailHydro One emailed a member of the public to answer questions raised during invitation for the upcoming five Community Walks (August 15 and 17) and two included details about the project, Class EA process, and materials shared to or 2022-08-102022-08-10EmailHydro One emailed a member of the public to answer questions raised during invitation for the upcoming five Community Walks (August 15 and 17) and two included details about the project, Class EA process, and materials shared to or invitation for the upcoming five Community Walks (August 15 and 17) and two included details about the project, Class EA process, and materials shared to or invitation for the upcoming five Community Walks (August 15 and 17) and two included details about the project, Class EA process, and materials shared to or invitation for the upcoming five Community Walks (August 15 and 17) and two included details about the project, Class EA process, and materials shared to or invitation for the upcoming five Community Walks (August 15 and 17) and two included details about the project, Class EA process, and materials shared to or invitation for the upcoming five Community Walks (August 15 and 17) and two included details about the project, Class EA process, and materials shared to or 2022-08-102022-08-10EmailHydro One emailed a member of the public to answer questions raised during invitation for the upcoming five Community Walks (August 15 and 17) and two included details about the project, Class EA process, and materials shared to or uncluded details about the project, Class EA process, and materials shared to or uncluded details about the project, Class EA process, and materials shared to or uncluded details about the project, Class EA process, and materials shared to or uncluded details about the project, Class EA process, and mater	2022-08-10	Email	
invitation for the upcoming five Community Walks (August 15 and 17) and two included details about the project, Class EA process, and materials shared to or 2022-08-10 Email Hydro One emailed a member of the public to answer questions raised during invitation for the upcoming five Community Walks (August 15 and 17) and two included details about the project, Class EA process, and materials shared to or 2022-08-10 Email Hydro One emailed a member of the public to answer questions raised during invitation for the upcoming five Community Walks (August 15 and 17) and two included details about the project, Class EA process, and materials shared to or 2022-08-10 Email Hydro One emailed a member of the public to answer questions raised during invitation for the upcoming five Community Walks (August 15 and 17) and two included details about the project, Class EA process, and materials shared to or 2022-08-10 Email Hydro One emailed a member of the public to answer questions raised during invitation for the upcoming five Community Walks (August 15 and 17) and two included details about the project, Class EA process, and materials shared to or 2022-08-10 Email Hydro One emailed a member of the public to answer questions raised during invitation for the upcoming five Community Walks (August 15 and 17) and two included details about the project, Class EA process, and materials shared to or 2022-08-10 Email Hydro One emailed a member of the public to answer questions raised during invitation for the upcoming five Community Walks (August 15 and 17) and two included details about the project, Class EA process, and materials shared to or invitation for the upcoming five Community Walks (August 15 and 17) and two invitation for the upcoming five Community Walks (August 15 and 17) and two invitation for the upcoming five Community Walks (August 15 and 17) and two invitation for the upcoming five Community Walks (August 15 and 17) and two invitation for the upcoming five Community Walks (August 15 and 17) and two			
included details about the project, Class EA process, and materials shared to or 2022-08-10 Email Hydro One emailed a member of the public to answer questions raised during invitation for the upcoming five Community Walks (August 15 and 17) and two included details about the project, Class EA process, and materials shared to or 2022-08-10 Email Hydro One emailed a member of the public to answer questions raised during invitation for the upcoming five Community Walks (August 15 and 17) and two included details about the project, Class EA process, and materials shared to or 2022-08-10 Email Hydro One emailed a member of the public to answer questions raised during invitation for the upcoming five Community Walks (August 15 and 17) and two included details about the project, Class EA process, and materials shared to or 2022-08-10 Email Hydro One emailed a member of the public to answer questions raised during invitation for the upcoming five Community Walks (August 15 and 17) and two included details about the project, Class EA process, and materials shared to or 2022-08-10 Email Hydro One emailed a member of the public to answer questions raised during invitation for the upcoming five Community Walks (August 15 and 17) and two included details about the project, Class EA process, and materials shared to or 2022-08-10 Email Hydro One emailed a member of the public to answer questions raised during invitation for the upcoming five Community Walks (August 15 and 17) and two included details about the project, Class EA process, and materials shared to or 2022-08-10 Email Hydro One emailed a member of the public to answer questions raised during invitation for the upcoming five Community Walks (August 15 and 17) and two invitation for the upcoming five Community Walks (August 15 and 17) and two invitation for the upcoming five Community Walks (August 15 and 17) and two invitation for the upcoming five Community Walks (August 15 and 17) and two invitation for the upcoming five Community Walks (August 15 and 17) and two	2022-08-10	Email	, , , , , , ,
2022-08-10EmailHydro One emailed a member of the public to answer questions raised during invitation for the upcoming five Community Walks (August 15 and 17) and two included details about the project, Class EA process, and materials shared to or 2022-08-102022-08-10EmailHydro One emailed a member of the public to answer questions raised during invitation for the upcoming five Community Walks (August 15 and 17) and two included details about the project, Class EA process, and materials shared to or included details about the project, Class EA process, and materials shared to or included details about the project, Class EA process, and materials shared to or included details about the project, Class EA process, and materials shared to or 2022-08-102022-08-10Email </td <td></td> <td></td> <td></td>			
invitation for the upcoming five Community Walks (August 15 and 17) and two included details about the project, Class EA process, and materials shared to or 2022-08-10 Email Hydro One emailed a member of the public to answer questions raised during invitation for the upcoming five Community Walks (August 15 and 17) and two included details about the project, Class EA process, and materials shared to or 2022-08-10 Email Hydro One emailed a member of the public to answer questions raised during invitation for the upcoming five Community Walks (August 15 and 17) and two included details about the project, Class EA process, and materials shared to or 2022-08-10 Email Hydro One emailed a member of the public to answer questions raised during invitation for the upcoming five Community Walks (August 15 and 17) and two included details about the project, Class EA process, and materials shared to or 2022-08-10 Email Hydro One emailed a member of the public to answer questions raised during invitation for the upcoming five Community Walks (August 15 and 17) and two included details about the project, Class EA process, and materials shared to or 2022-08-10 Email Hydro One emailed a member of the public to answer questions raised during invitation for the upcoming five Community Walks (August 15 and 17) and two included details about the project, Class EA process, and materials shared to or 2022-08-10 Email Hydro One emailed a member of the public to answer questions raised during invitation for the upcoming five Community Walks (August 15 and 17) and two invitation for the upcoming five Community Walks (August 15 and 17) and two invitation for the upcoming five Community Walks (August 15 and 17) and two invitation for the upcoming five Community Walks (August 15 and 17) and two invitation for the upcoming five Community Walks (August 15 and 17) and two invitation for the upcoming five Community Walks (August 15 and 17) and two invitation for the upcoming five Community Walks (August 15 and 17) and two			
included details about the project, Class EA process, and materials shared to details about the project, Class EA process, and materials shared to details about the project, Class EA process, and materials and 17) and two included details about the project, Class EA process, and materials shared to details about the project, Class EA process, and materials shared to details about the project, Class EA process, and materials shared to details about the project, Class EA process, and materials shared to details about the project, Class EA process, and materials shared to details about the project, Class EA process, and materials shared to details about the project, Class EA process, and materials shared to details about the project, Class EA process, and materials shared to details about the project, Class EA process, and materials shared to details about the project, Class EA process, and materials shared to details about the project, Class EA process, and materials shared to details about the project, Class EA process, and materials shared to details about the project, Class EA process, and materials shared to details about the project, Class EA process, and materials shared to details about the project, Class EA process, and materials shared to details about the project, Class EA process, and materials shared to details about the project, Class EA process, and materials shared to details about the project, Class EA process, and materials shared to details about the project, Class EA process, and materials shared to details about the project, Class EA process, and materials shared to details about the project, Class EA process, and materials shared to details about the project, Class EA process, and materials shared to details about the project, Class EA process, and materials shared to details about the project, Class EA process, and materials shared to details about the project, Class EA process, and materials shared to details about the project, Class EA process, and materials shared to details about the pro	2022-08-10	Email	
2022-08-10EmailHydro One emailed a member of the public to answer questions raised during invitation for the upcoming five Community Walks (August 15 and 17) and two included details about the project, Class EA process, and materials shared to or 2022-08-102022-08-10EmailHydro One emailed a member of the public to answer questions raised during invitation for the upcoming five Community Walks (August 15 and 17) and two included details about the project, Class EA process, and materials shared to or included details about the project, Class EA process, and materials shared to or included details about the project, Class EA process, and materials shared to or included details about the project, Class EA process, and materials shared to or included details about the project, Class EA process, and materials shared to or included details about the project, Class EA process, and materials shared to or included details about the project, Class EA process, and materials shared to or included details about the project, Class EA process, and materials shared to or included details about the project, Class EA process, and materials shared to or included details about the project, Class EA process, and materials shared to or included details about the project, Class EA process, and materials shared to or included details about the project, Class EA process, and materials shared to or included details about the project, Class EA process, and materials shared to or included details about the project, Class EA process, and materials shared to or included details about the project, Class EA process, and materials shared to or included details about the project, Class EA process, and materials shared to or included details about the project, Class EA process, and materials about the included details about the project, Class EA process, and materials about the included			
invitation for the upcoming five Community Walks (August 15 and 17) and two included details about the project, Class EA process, and materials shared to of 2022-08-10 Email Hydro One emailed a member of the public to answer questions raised during invitation for the upcoming five Community Walks (August 15 and 17) and two included details about the project, Class EA process, and materials shared to of 2022-08-10 Email Hydro One emailed a member of the public to answer questions raised during invitation for the upcoming five Community Walks (August 15 and 17) and two included details about the project, Class EA process, and materials shared to of 2022-08-10 Email Hydro One emailed a member of the public to answer questions raised during invitation for the upcoming five Community Walks (August 15 and 17) and two			
included details about the project, Class EA process, and materials shared to details about the project, Class EA process, and materials shared to details about the project, Class EA process, and materials shared to details about the project, Class EA process, and materials shared to details about the project, Class EA process, and materials shared to details about the project, Class EA process, and materials shared to details about the project, Class EA process, and materials shared to details about the project, Class EA process, and materials shared to details about the project, Class EA process, and materials shared to details about the project, Class EA process, and materials shared to details about the project, Class EA process, and materials shared to details about the project, Class EA process, and materials shared to details about the project, Class EA process, and materials shared to details about the project, Class EA process, and materials shared to details about the project, Class EA process, and materials shared to details about the project, Class EA process, and materials shared to details about the project, Class EA process, and materials shared to details about the project, Class EA process, and materials shared to details about the project, Class EA process, and materials shared to details about the project, Class EA process, and materials shared to details about the project, Class EA process, and materials shared to details about the project, Class EA process, and materials shared to details about the project, Class EA process, and materials shared to details about the project, Class EA process, and materials shared to details about the project, Class EA process, and materials shared to details about the project, Class EA process, and materials shared to details about the project, Class EA process, and materials about the project, Class EA pro	2022-08-10	Email	
2022-08-10EmailHydro One emailed a member of the public to answer questions raised during invitation for the upcoming five Community Walks (August 15 and 17) and two included details about the project, Class EA process, and materials shared to d 2022-08-102022-08-10EmailHydro One emailed a member of the public to answer questions raised during invitation for the upcoming five Community Walks (August 15 and 17) and two invitation for the upcoming five Community Walks (August 15 and 17) and two			
2022-08-10 Email			included details about the project, Class EA process, and materials shared to d
included details about the project, Class EA process, and materials shared to details about the project, Class EA process, and materials shared to details about the project, Class EA process, and materials shared to details about the project, Class EA process, and materials shared to details about the project, Class EA process, and materials shared to details about the project, Class EA process, and materials shared to details about the project, Class EA process, and materials shared to details about the project, Class EA process, and materials shared to details about the project, Class EA process, and materials shared to details about the project, Class EA process, and materials shared to details about the project, Class EA process, and materials shared to details about the project, Class EA process, and materials shared to details about the project, Class EA process, and materials shared to details about the project, Class EA process, and materials shared to details about the project, Class EA process, and materials shared to details about the project, Class EA process, and materials shared to details about the project, Class EA process, and materials shared to details about the project, Class EA process, and materials shared to details about the project, Class EA process, and materials shared to details about the project, Class EA process, and materials shared to details about the project, Class EA process, and materials shared to details about the project, Class EA process, and materials shared to details about the project, Class EA process, and materials about the project, class expected about the project, Class EA process, and materials about the project, class expected about the project,	2022-08-10	Email	Hydro One emailed a member of the public to answer questions raised during
2022-08-10 Email Hydro One emailed a member of the public to answer questions raised during invitation for the upcoming five Community Walks (August 15 and 17) and two			invitation for the upcoming five Community Walks (August 15 and 17) and two
invitation for the upcoming five Community Walks (August 15 and 17) and two			included details about the project, Class EA process, and materials shared to d
	2022-08-10	Email	Hydro One emailed a member of the public to answer questions raised during
included details about the project, Class EA process, and materials shared to d			invitation for the upcoming five Community Walks (August 15 and 17) and two
			included details about the project, Class EA process, and materials shared to d

	-
шn	
$\pi \prec$	

dog park in the corridor.

4 North Heights Road to Eglinton Road and

k regarding re-imagining the corridor and nd 17) and two Community Workshops (August erials shared to date.

trees are trimmed in the corridor that backs their

ual meeting regarding burying power lines, on lines.

that Hydro One will be completing one-on-one

g five Community Walks (August 15 and 17) and ne project, Class EA process, and materials shared

as sent an invitation to participate in the

#4 North Heights Road to Eglinton Road on

K #4 North Heights Road to Eglinton Road.
arding start time and locations for Community

g their participation in a community walk and hops.

the Community Walks and asked if they wanted

ation for Community Walk #3.

in the Virtual Information Session on July 21. portion of the Project.

ng the virtual information session and provided an wo Community Workshops (August 29). Invitation date.

ng the virtual information session and provided an wo Community Workshops (August 29). Invitation o date.

ng the virtual information session and provided an wo Community Workshops (August 29). Invitation date.

ng the virtual information session and provided an wo Community Workshops (August 29). Invitation date.

ng the virtual information session and provided an wo Community Workshops (August 29). Invitation date.

Date	Type of communication	Summary
2022-08-10	Email	Hydro One emailed a member of the public to answer questions raised during
		burying the line.
2022-08-10	Email	Hydro One emailed a member of the public to answer questions raised during
		burying the line.
2022-08-10	Email	Hydro One emailed a member of the public to answer questions raised during
		burying the line.
2022-08-10	Email	A member of the public emailed Hydro One to thank them for the information
		Community Workshops. The member of the public provided their address and
2022-08-10	Email	Hydro One emailed a member of the public to answer questions raised during
		invitation for the upcoming five Community Walks (August 15 and 17) and two
		included details about the project, Class EA process, and materials shared to d
2022-08-10	Email	Hydro One emailed a member of the public to thank them for registering for C
2022-08-10	Email	A member of the public expressed interest in attending a community walk for
2022-08-10	Email	A member of the public emailed Hydro One to suggest postponing community
2022-08-10	Email	A member of the public emailed Hydro One to register for Community Walk #
2022-08-10	Email	A member of the public emailed Hydro One to register for Community Walk #
2022-08-10	Email	A member of the public emailed Hydro One to register for Community Walk #
2022-08-10	Email	A member of the public emailed Hydro One to register for Community Walk #4
2022-08-10	Email	A member of the public emailed Hydro One to register for Community Walk #
2022-08-10	Email	A member of the public emailed Hydro One to share their opinion on the cost
		mismatched resistance.
2022-08-11	Phone	A member of the public called Hydro One and left a voicemail regarding regist
		Workshops.
2022-08-11	Email	Hydro One emailed a member of the public to confirm their registration for Co
2022-08-11	Email	A member of the public emailed Hydro One to thank them for providing a resp
		The member of the public noted that they would like to see the corridor as a k
		inclusion of a trail.
2022-08-11	Email	Hydro One emailed a member of the public to thank them for their feedback r
		provided an invitation for the upcoming five Community Walks (August 15 and
		29). Invitation included details about the project, Class EA process, and materi
2022-08-11	Email	A member of the public emailed Hydro one to register for Community Walk #1
2022-08-11	Email	Hydro One emailed a member of the public to register for Community Walk #5
2022-08-11	Email	Hydro One emailed a member of the public to confirm their registration for Co
		Eglinton Road.
2022-08-11	Email	A member of the public emailed Hydro One to register for Community Walk #
2022-08-11	Email	A member of the public emailed Hydro One to register for Community Worksh
2022-08-12	Phone	A member of the public called Hydro One to state that the notice map was cor
		were not clear. Hydro One provided more information on the locations of Con
2022-08-12	Phone	Hydro One called a member of the public to answer a question from the meet
2022-08-12	Phone	Hydro One emailed called a member of the public to address a question they h
		maintenance.
2022-08-12	Email	Hydro One emailed a member of the public to answer questions raised during
		invitation for the upcoming five Community Walks (August 15 and 17) and two
		included details about the project, Class EA process, and materials shared to d

ng the virtual information session regarding

ng the virtual information session regarding

ng the virtual information session regarding

on regarding the Community Walks and nd addresses of family members.

ng the in-person open houses and provided an wo Community Workshops (August 29). Invitation o date.

Community Walk #4.

or the Etobicoke Greenway project.

ity meetings until the fall.

#1 Dundas Street to Mattice Avenue.

#2 Mattice Avenue to Echo Valley Park.

#3 Echo Valley Park to North Heights Road.

#4 North Heights Road to Eglinton Road.

#2 Mattice Avenue to Echo Valley Park.

st of burying the lines underground and

istration for Community Walk #1 and Community

Community Walk #2.

esponse to their inquiry about 'burying the lines'. a beneficial addition to the community with the

k regarding re-imagining the corridor and nd 17) and two Community Workshops (August erials shared to date.

#1.

#5 Eglinton Road to Highway 401.

Community Walk #4 North Heights Road to

#3 Echo Valley Park to North Heights Road.

shop #1.

confusing and the Community Walk locations ommunity Walks.

eting regarding construction.

y had at the virtual meeting regrading corridor

ng the virtual information session and provided an wo Community Workshops (August 29). Invitation date.

Date	Type of communication	Summary
2022-08-12	Email	Hydro One emailed a member of the public to answer a question from the vir
		line was de-energized as system needs have changed.
2022-08-12	Phone	Hydro One called a member of the public to answer their question form the vi
2022-08-12	Email	A member of the public emailed Hydro One to register for Community Walk #
2022-08-12	Email	A member of the public emailed Hydro One to register for Community Walk #
2022-08-12	Email	A member of the public emailed Hydro One to register for Community Walk #
2022-08-12	Email	A member of the public emailed Hydro One to register for Community Walk #
2022-08-12	Email	A member of the public emailed Hydro One to register for Community Walk #
2022-08-12	Email	A member of the public emailed Hydro One to register for Community Walk #
2022-08-12	Email	A member of the public emailed Hydro One to register for Community Walk #
2022-08-12	Email	Hydro One emailed a member of the public to confirm their registration for C
		Avenue and provided the community notice with logistical details for upcomir
2022-08-12	Email	Hydro One emailed a member of the public to confirm their registration in Co
		Avenue and provided the community notice with logistical details for upcomir
2022-08-12	Email	Hydro One emailed a member of the public to confirm their registration for Co
		Avenue and provided the community notice with logistical details for upcomir
2022-08-12	Email	Hydro One emailed a member of the public to confirm their registration in Co Avenue and provided a map of the walk location.
2022-08-12	Email	Hydro One provided emailed a member of the public confirm their registration
2022-00-12	Linan	Mattice Avenue and provided a community notice with logistical details for up
		Workshops.
2022-08-12	Email	Hydro One provided emailed a member of the public to confirm their registrat
2022 00 12	Lindi	Mattice Avenue and provided a community notice with logistical details for up
		Workshops.
2022-08-12	Email	Hydro One provided emailed a member of the public confirm their registration
		Mattice Avenue and provided a community notice with logistical details for up
		workshops.
2022-08-12	Email	Hydro One emailed a member of the public to thank them for registering for 0
		Valley Park. Hydro One provided a community notice with logistical details for
		Workshops.
2022-08-12	Email	Hydro One emailed a member of the public to confirm their registration for Co
		Valley Park and provided a community notice with logistical details for upcom
		Workshops.
2022-08-12	Email	Hydro One emailed a member of the public to confirm their registration for Co
		Valley Park and provided a community notice with logistical details for upcom
		Workshops.
2022-08-12	Email	Hydro One emailed a member of the public to confirm their registration for Co
	-	Park and provided a community notice with logistical details for upcoming Co
2022-08-12	Email	Hydro One emailed a member of the public to confirm their registration for Co
		Valley Park and provided a community notice with logistical details for upcom
		Workshops.

virtual meeting. Hydro One stated that the original

virtual meeting regarding the cost of the project.

k #3 Echo Valley Park to North Heights Road.

#4 North Heights Road to Eglinton Road.

#1 Dundas Street to Mattice Avenue.

#1 Dundas Street to Mattice Avenue.

#2 Mattice Avenue to Echo Valley Park.

#1 Dundas Street to Mattice Avenue.

#2 Mattice Avenue to Echo Valley Park.

r Community Walk #1 Dundas Street to Mattice ning walks and workshops.

Community Walk #1 Dundas Street to Mattice ning walks and workshops.

Community Walk #1 Dundas Street to Mattice ning walks and workshops.

Community Walk #1 Dundas Street to Mattice

ion for Community Walk #1 Dundas Street to upcoming Community Walks and Community

ration for Community Walk #1 Dundas Street to upcoming Community Walks and Community

ion for Community Walk #1 Dundas Street to upcoming Community Walks and Community

r Community Walk #2 Mattice Avenue to Echo for upcoming Community Walks and Community

Community Walk #2 Mattice Avenue to Echo oming Community Walks and Community

Community Walk #2 Mattice Avenue to Echo oming Community Walk and Community

Community Walk #2 Mattice Ave to Echo Valley Community Walks and Community Workshops.

Community Walk #2 Mattice Avenue to Echo oming Community Walks and Community

Date	Type of communication	Summary
2022-08-12	Email	Hydro One emailed a member of the public confirm their registration for Community Walk #2 Mattice Avenue to Echo Valley
		Park and provided a community notice with logistical details for upcoming Community Walks and Community Workshops.
2022-08-12	Email	Hydro One emailed a member of the public to confirm their registration for Community Walk #1 Dundas Street to Mattice
		Avenue and provided the community notice with logistical details for upcoming walks and workshops.
2022-08-12	Email	A member of the public emailed Hydro One to register for Community Walk #5 Eglinton Road to Highway 401.
2022-08-12	Email	A member of the public emailed Hydro One to register for Community Walk #2 Mattice Avenue to Echo Valley Park.
2022-08-12	Email	A member of the public emailed Hydro One to register for Community Walk #1 Dundas Street to Mattice Avenue.
2022-08-12	Email	A member of the public emailed Hydro One to register for Community Walk #2 Mattice Avenue to Echo Valley Park.
2022-08-13	Email	A member of the public emailed Hydro One to register for Community Walk #1 Dundas Street to Mattice Avenue.
2022-08-14	Email	A member of the public emailed Hydro One to register for Community Walk #2 Mattice Avenue to Echo Valley Park.
2022-08-14	Email	A member of the public emailed Hydro One to register for Community Walk #1 Dundas Street to Mattice Avenue, Community
		Walk #2 Mattice Avenue to Echo Valley Park, and Community Walk #3 Echo Valley Park to North Heights Road.
2022-08-14	Email	A member of the public emailed Hydro One to register for Community Walk #3 Echo Valley Park to North Heights Road.
2022-08-15	Comment Form	A member of the public provided Hydro One a comment response form for Corrdior Walk #1.
2022-08-15	Comment Form	A member of the public provided Hydro One a comment response form for Corridor Walk #1.
2022-08-15	Comment Form	A member of the public provided Hydro One a comment response form for Corridor Walk #1.
2022-08-15	Comment Form	A member of the public provided Hydro One a comment response form for Corridor Walk #1.
2022-08-15	Comment Form	A member of the public provided Hydro One a comment response form for Corridor Walk #1.
2022-08-15	Comment Form	A member of the public provided Hydro One a comment response form for Corridor Walk #1.
2022-08-15	Comment Form	A member of the public provided Hydro One a comment response form for Corridor Walk #1.
2022-08-15	Comment Form	A member of the public provided Hydro One a comment response form for Corridor Walk #1.
2022-08-15	Comment Form	A member of the public provided Hydro One a comment response form for Corridor Walk #1.
2022-08-15	Comment Form	A member of the public provided Hydro One a comment response form for Corridor Walk #1.
2022-08-15	Comment Form	A member of the public submitted a comment form after attending Community Walk #1.
2022-08-15	Comment Form	A member of the public provided Hydro One a comment response form for Corridor Walk #1.
2022-08-15	Comment Form	A member of the public provided Hydro One a comment response form for Corridor Walk #1.
2022-08-15	Comment Form	A member of the public provided Hydro One a comment response form for Corrdior Walk #1.
2022-08-15	Comment Form	A member of the public submitted a comment form after attending Community Walk #1.
2022-08-15	Comment Form	A member of the public provided Hydro One a comment response form for Corridor Walk #2.
2022-08-15	Comment Form	A member of the public provided Hydro One a comment response form for Corridor Walk #2.
2022-08-15	Comment Form	A member of the public provided Hydro One a comment response form for Corridor Walk #2.
2022-08-15	Comment Form	A member of the public provided Hydro One a comment response form for Corridor Walk #2.
2022-08-15	Comment Form	A member of the public provided Hydro One a comment response form for Corridor Walk #2.
2022-08-15	Comment Form	A member of the public provided Hydro One a comment response form for Corridor Walk #2.
2022-08-15	Email	A member of the public of the public emailed Hydro One to register for Community Walk #2 Mattice Avenue to Echo Valley
		Park.
2022-08-15	Email	A member of the public emailed Hydro One to register for Community Walk #1 Dundas Street to Mattice Avenue.
2022-08-15	Email	A member of the public emailed Hydro One to register for Community Walk #2 Mattice Avenue to Echo Valley Park.
2022-08-15	Email	Hydro One emailed a member of the public to confirm their registration for Community Walk #1 Dundas Street to Mattice
		Avenue and provided the community notice with logistical details for upcoming Community Walks and Community
		Workshops.

Date	Type of communication	Summary
2022-08-15	Email	Hydro One emailed a member of the public to confirm their registration for C Avenue and provided the community notice with logistical details for upcomin
2022-08-15	Email	Workshops. Hydro One emailed a member of the public to confirm their registration for C Avenue and provided the community notice with logistical details for upcomin Workshops.
2022-08-15	Email	Hydro One emailed a member of the public to confirm registration for Comm Park and provided a community notice with logistical details for upcoming Co
2022-08-15	Email	Hydro One emailed a member of the public to confirm registration for Comm Park and provided a community notice with logistical details for upcoming Co
2022-08-15	Email	Hydro One emailed a member of the public to confirm registration for Comm Park and provided a community notice with logistical details for upcoming Co
2022-08-15	Email	Hydro One emailed a member of the public to confirm registration for Comm Park and provided a community notice with logistical details for upcoming Co
2022-08-15	Email	A member of the public emailed Hydro One to register for Community Walk # Walk #2 Mattice Avenue to Echo Valley Park, and Community Walk #3 Echo V provided a community notice for upcoming Community Walks and Communit
2022-08-15	Email	Hydro One emailed a member of the public to confirm their registration for C Avenue and provided the community notice with logistical details for upcomin Workshops.
2022-08-15	Email	A member of the public emailed Hydro One to register for Community Walk #
2022-08-15	Email	A member of the public emailed Hydro One to register for Community Walk #
2022-08-15	Email	A member of the public emailed Hydro One to register for Community Walk #
2022-08-15	Email	Hydro One provided emailed a member of the public to confirm their registra Echo Valley Park and provided a notice with logistical details for upcoming Co
2022-08-15	Community Walk	Hydro One conducted Community Walk #1 on August 15, 2022. This was the f providing high level project details, respond to questions, and understand cor for the Etobicoke Greenway project.
2022-08-15	Community Walk	Hydro One conducted Community Walk #2 on August 15, 2022. This was the sof providing high level project details, respond to questions, and understand corridor for the Etobicoke Greenway project.
2022-08-15	Email	A member of the public emailed Hydro One to register for Community Works
2022-08-15	Email	Hydro One emailed a member of the public to confirm their registration for C Avenue and provided a community notice with logistical details for upcoming
2022-08-16	Email	A member of the public emailed Hydro One to register for Community Walk #
2022-08-16	Email	A member of the public emailed Hydro One to register for Community Walk #
2022-08-16	Email	A member of the public emailed Hydro One to register for Community Walk #

Community Walk #1 Dundas Street to Mattice ning Community Walks and Community

Community Walk #1 Dundas Street to Mattice ning Community Walks and Community

munity Walk #2 Mattice Avenue to Echo Valley Community Walks and Community Workshops.

munity Walk #2 Mattice Avenue to Echo Valley Community Walks and Community Workshops.

munity Walk #2 Mattice Avenue to Echo Valley Community Walks and Community Workshops.

munity Walk #2 Mattice Avenue to Echo Valley Community Walks and Community Workshops.

K #1 Dundas Street to Mattice Avenue, Community Valley Park to North Heights Road. Hydro One nity Workshops.

Community Walk #1 Dundas Street to Mattice ning Community Walks and Community

#3 Echo Valley Park to North Heights Road.

#2 Mattice Avenue to Echo Valley Park.#3 Echo Valley Park to North Heights Road.

ration for Community Walk #2 Mattice Avenue to Communtiy Walks.

e first of five Community Walks, with the intent of ommunity priorities for reimagining the corridor

e second of five Community Walks, with the intent d community priorities for reimagining the

kshop #2.

Community Walk #1 Dundas Street to Mattice ng Community Walks and Community Workshops.

#5 Eglinton Road to Highway 401.#3 Echo Valley Park to North Heights Road.

#3 Echo Valley Park to North Heights Road.

Date	Type of communication	Summary
2022-08-16	Email	A member of the public emailed Hydro One to register for Community Walk #
2022-08-16	Email	A member of the public emaled Hydro One to register for Community Worksh
2022-08-16	Email	A member of the public emailed Hydro One to register for community Works
2022-08-16	Email	Hydro One emailed a member of the public to follow-up after the virtual mee
		question regarding maintenance of hydro corridors and future recreational ar
2022-08-16	Email	Hydro One emailed a member of the public to thank them for attending the v
		their question regarding maintenance of hydro corridors and future recreatio
2022-08-16	Email	Hydro One emailed a member of the public to thank them for participating in
		question regarding 'burrying the power lines and tower'.
2022-08-16	Email	Hydro One emailed a member of the public to thank them for attending the t
		to their question regarding the distance between towers and property lines.
2022-08-16	Email	A member of the public emailed Hydro One to register for Community Walk #
2022-08-16	Email	A member of the public emailed Hydro One to register for Community Walk #
2022-08-17	Comment Form	A member of the public provided Hydro One their comment form for Commu
2022-08-17	Comment Form	A member of the public provided Hydro One their comment form for Commu
2022-08-17	Comment Form	A member of the public provided Hydro One their comment form for Commu
2022-08-17	Comment Form	A member of the public provided Hydro One their comment form from Comm Heights Road.
2022-08-17	Comment Form	A member of the public provided Hydro One their comment form for Commu Road.
2022-08-17	Comment Form	A member of the public provided Hydro One their comment form for Commu Road.
2022-08-17	Comment Form	A member of the public provided Hydro One their comment form for Commu Road.
2022-08-17	Comment Form	A member of the public provided Hydro One their comment form for Commu Road.
2022-08-17	Comment Form	A member of the public provided Hydro One their comment form for Commu Road.
2022-08-17	Comment Form	A member of the public provided Hydro One their comment form for Commu Road.
2022-08-17	Comment Form	A member of the public provided Hydro One their comment form for Commu Road.
2022-08-17	Comment Form	A member of the public provided Hydro One their comment form for Commu Road.
2022-08-17	Comment Form	A member of the public provided Hydro One their comment form for Commu Road.
2022-08-17	Comment Form	Member of the public provided Hydro One their comment form for Commun Road.
2022-08-17	Comment Form	A member of the public provided Hydro One their comment form for Commu Road.

#3 Echo Valley Park to North Heights Road.

kshop #4.

kshop #1.

eeting on July 21. Hydro One addressed their amenities.

e virtual meeting on July 21 and to follow-up to ional amenities.

in the virtual meeting and to follow-up to their

the virtual meeting on July 21 and to follow-up

#3 Echo Valley Park to North Heights Road.

#3 Echo Valley Park to North Heights Road.

nunity Walk #5 Eglinton Road to Highway 401.

nunity Walk #5 Eglinton Road to Highway 401.

nunity Walk #5 Eglinton Road to Highway 401.

nmunity Walk #3 Echo Valley Park to North

nunity Walk #3 Echo Valley Park to North Heights

munity Walk #3 Echo Valley Park to North Heights

munity Walk #3 Echo Valley Park to North Heights

munity Walk #3 Echo Valley Park to North Heights

munity Walk #3 Echo Valley Park to North Heights

munity Walk #3 Echo Valley Park to North Heights

nunity Walk #3 Echo Valley Park to North Heights

nunity Walk #3 Echo Valley Park to North Heights

nunity Walk #3 Echo Valley Park to North Heights

unity Walk #3 Echo Valley Park to North Heights

munity Walk #3 Echo Valley Park to North Heights

Date	Type of communication	Summary
2022-08-17	Comment Form	A member of the public provided Hydro One their comment form for Commun Road.
2022-08-17	Comment Form	A member of the public provided Hydro One their comment form for Commun Road.
2022-08-17	Comment Form	A member of the public provided Hydro One their comment form for Commu Road.
2022-08-17	Comment Form	A member of the public provided Hydro One their comment form for Commun Road.
2022-08-17	Comment Form	A member of the public provided Hydro One their comment form for Commu Road.
2022-08-17	Comment Form	A member of the public provided Hydro One their comment form for Commu Road.
2022-08-17	Comment Form	A member of the public provided Hydro One their comment form for Commu Road.
2022-08-17	Email	A member of the public emailed Hydro One to request the earlier time for the
2022-08-17	Email	Hydro One emailed a member of the public to confirm their registration for Co
		401 and provided a community notice with logisitcal details for upcoming Con
2022-08-17	Email	Hydro One emailed a member of the public to confirm their registration for Co Heights Road and provided a community notice with logistical details for upco Workshops.
2022-08-17	Email	Hydro One emailed a member of the public to confirm their registration for Co 401 and provided a community notice with logistical details for upcoming Con
2022-08-17	Email	Hydro One emailed a member of the public to confirm their registration for Co Eglinton Road. Hydro One provided the Community Notice with logistical deta Workshops.
2022-08-17	Email	Hydro One emailed a member of the public to to confirm their registration for Eglinton Ave and provided a community notice with logisitcal details for upcor Workshops.
2022-08-17	Email	Hydro One emailed a member of the public to to confirm their registration for Eglinton Ave and provided a community notice with logisitcal details for upcor Workshops.
2022-08-17	Email	Hydro One emailed a member of the public to to confirm their registration for Eglinton Ave and provided a community notice with logisitcal details for upcor Workshops.
2022-08-17	Email	Hydro One emailed a member of the public to to confirm their registration for Eglinton Ave and provided a community notice with logisitcal details for upcor Workshops.
2022-08-17	Email	Hydro One emailed a member of the public to to confirm their registration for Eglinton Ave and provided a community notice with logisitcal details for upcor Workshops.
2022-08-17	Email	Hydro One emailed a member of the public to to confirm their registration for Eglinton Ave and provided a community notice with logisitcal details for upcor Workshops.

nunity Walk #4 North Heights Road to Eglinton

unity Walk #4 North Heights Road to Eglinton

nunity Walk #4 North Heights Road to Eglinton

unity Walk #4 North Heights Road to Eglinton

unity Walk #4 North Heights Road to Eglinton

unity Walk #4 North Heights Road to Eglinton

nunity Walk #4 North Heights Road to Eglinton

ne community walk.

Community Walk #5 Eglinton Road to Highway ommunity Walks and Community Workshops.

Community Walk #3 Echo Valley Park to North coming Community Walks and Community

Community Walk #5 Eglinton Road to Highway ommunity Walks and Community Workshops.

Community Walk #4 North Heights Road to tails for Community Walks and Community

for Commmunity Walk #4 North Heights Road to coming Communty Walks and Community

or Commmunity Walk #4 North Heights Road to coming Communty Walks and Community

for Commmunity Walk #4 North Heights Road to coming Communty Walks and Community

for Commmunity Walk #4 North Heights Road to coming Communty Walks and Community

for Commmunity Walk #4 North Heights Road to coming Communty Walks and Community

or Commmunity Walk #4 North Heights Road to oming Communty Walks and Community

Date	Type of communication	Summary
2022-08-17	Email	Hydro One emailed a member of the public to to confirm their registration for
		Eglinton Ave and provided a community notice with logisitcal details for upco
		Workshops.
2022-08-17	Email	A member of the public emailed Hydro One to register for Community Walk #
		August 17.
2022-08-17	Email	Hydro One emailed a member of the public to thank them for registering for O
		Heights Road and provided a community notice with logistical details for upco
		Workshops.
2022-08-17	Email	Hydro One emailed a member of the public to thank them for registering for O
		Heights Road and provided a community notice with logistical details for upco
		Workshops.
2022-08-17	Email	Hydro One emailed a member of the public to thank them for registering for O
		Heights Road and provided a community notice with logistical details for upco
		Workshops.
2022-08-17	Email	Hydro One emailed a member of the public to thank them for registering for C
		Heights Road and provided a community notice with logistical details for upco
		Workshops.
2022-08-17	Email	Hydro One emailed a member of the public to thank them for registering for (
		Heights Road and provided a community notice with logistical details for upco
		Workshops.
2022-08-17	Email	Hydro One emailed a member of the public to thank them for registering for (
		Heights Road and provided a community notice with logistical details for upco
		Workshops.
2022-08-17	Email	Hydro One emailed a member of the public to thank them for registering for (
		Heights Road and provided a community notice with logistical details for upco
		Workshops.
2022-08-17	Email	Hydro One emailed a member of the public to thank them for registering for O
		Heights Road and provided a community notice with logistical details for upco
		Workshops.
2022-08-17	Email	Hydro One emailed a member of the public to thank them for registering for (
		Heights Road and provided a community notice with logistical details for upco
		Workshops.
2022-08-17	Email	Hydro One emailed a member of the public to confirm registration for Commu
		Road. Hydro One provided a community notice with logistical details for Com
2022-08-17	Email	Hydro One emailed a member of the public to thank them for registering for (
		Heights Road and provided a community notice with logistical details for upco
		Workshops.
2022-08-17	Email	Hydro One emailed a member of the public to thank them for registering for O
		Heights Road and provided a community notice with logistical details for upco
		Workshops.
2022-08-17	Email	Hydro One emailed a member of the public to thank them for registering for (
		Heights Road and provided a community notice with logistical details for upco
		Workshops.

for Commmunity Walk #4 North Heights Road to coming Communty Walks and Community

#3 Echo Valley Park to North Heights Road on

r Community Walk #3 Echo Valley Park to North coming Community Walks and Community

r Community Walk #3 Echo Valley Park to North coming Community Walks and Community

r Community Walk #3 Echo Valley Park to North coming Community Walks and Community

r Community Walk #3 Echo Valley Park to North coming Community Walks and Community

r Community Walk #3 Echo Valley Park to North coming Community Walks and Community

r Community Walk #3 Echo Valley Park to North coming Community Walks and Community

r Community Walk #3 Echo Valley Park to North coming Community Walks and Community

r Community Walk #3 Echo Valley Park to North coming Community Walks and Community

r Community Walk #3 Echo Valley Park to North coming Community Walks and Community

munity Walk #3 Echo Valley Park to North Heights ommunity Walks and Community Workshops.

r Community Walk #3 Echo Valley Park to North coming Community Walks and Community

r Community Walk #3 Echo Valley Park to North coming Community Walks and Community

r Community Walk #3 Echo Valley Park to North coming Community Walks and Community

DateType of communicationSummary2022-08-17EmailHydro One emailed a member of the public to the Heights Road and provided a community notice Workshops.2022-08-17EmailHydro One emailed a member of the public to the community notice with logistical details for upcort of the public to th	with logistical details for upco nank them for registering for t ming Community Walks and (nank them for registering for C with logistical details for upco registering for Community W
2022-08-17EmailWorkshops.2022-08-17EmailHydro One emailed a member of the public to the community notice with logistical details for upcorrelation of the public to the pu	nank them for registering for to oming Community Walks and (nank them for registering for C with logistical details for upco registering for Community W
2022-08-17EmailHydro One emailed a member of the public to the community notice with logistical details for upcontrol of the public to t	oming Community Walks and C nank them for registering for C with logistical details for upco registering for Community W
2022-08-17 Email Hydro One emailed a member of the public to the Heights Road and provided a community notice with logistical details for upcontrol of the public to the Heights Road and provided a community notice Workshops. 2022-08-17 Email Hydro One emailed Metrolinx to thank them for	oming Community Walks and C nank them for registering for C with logistical details for upco registering for Community W
2022-08-17 Email Hydro One emailed a member of the public to the pu	nank them for registering for C with logistical details for upco registering for Community W
Heights Road and provided a community notice Workshops. 2022-08-17 Email	with logistical details for upco registering for Community W
Workshops. 2022-08-17 Email Hydro One emailed Metrolinx to thank them for	registering for Community W
2022-08-17 Email Hydro One emailed Metrolinx to thank them for	
and provided a community notice with logistical	1 · · · · · -
	details for upcoming Commu
2022-08-17 Email A member of the public emailed Hydro One to re	gister for Community Walk #
2022-08-17Community WalkHydro One conducted Community Walk #3 on A	ugust 17, 2022. This was the t
of providing high level project details, respond to	o questions, and understand c
corridor for the Etobicoke Greenway project.	
2022-08-17Community WalkHydro One conducted Community Walk #5 on A	ugust 17, 2022. This was the la
intent of providing high level project details, resp	oond to questions, and unders
corridor for the Etobicoke Greenway project.	
2022-08-17Community WalkHydro One conducted Community Walk #4 on A	ugust 17, 2022. This was the f
of providing high level project details, respond to	o questions, and understand c
corridor for the Etobicoke Greenway project.	
2022-08-17EmailA member of the public emailed Hydro One to sl	hare their change of plans for
Road to Eglinton Road.	
2022-08-17EmailA member of the public emailed Hydro One to the	ank Hydro One for hosting th
requested to be registered for the Community W	· · ·
2022-08-17EmailA member of the public emailed Hydro One to re	•
2022-08-18PhoneHydro One returned the call of a member of the	
Valley Park to North Heights Road. Hydro One co	
2022-08-18EmailA member of the public expressed interest in att	÷ .
2022-08-18EmailA member of the public emailed Hydro One to a	
public mentioned involving Toronto's cycling cor	· · · ·
2022-08-18EmailA member of the public thanked Hydro One for the p	-
Heights Road. They provided a suggestion for all	
2022-08-18EmailA member of the public emailed Hydro One to re	
2022-08-18EmailHydro One emailed a member of the public to the	
to questions raised during the walk and provided	l a reminder for the upcoming
2022-08-18EmailHydro One emailed a member of the public to the	
provided a reminder for the upcoming two Com	
2022-08-19 Phone Hydro One called a member of the public to sche	dule a meeting to understand
2022-08-19 Email A member of the public emailed Hydro One to re-	
2022-08-21 Email A member of the public emailed Hydro One to re	
2022-08-21 Email A member of the public emailed Hydro One to re-	
2022-08-22PhoneHydro One called a member of the public to prov	
scheduled a meeting with the member of the pu	blic on August 24.

r Community Walk #3 Echo Valley Park to North coming Community Walks and Community

r the Community Walks. Hydro One provided a d Community Workshops.

r Community Walk #3 Echo Valley Park to North coming Community Walks and Community

Walk #3 Echo Valley Park to North Heights Road nunity Walks and Community Workshops.

Echo Valley Park to North Heights Road. e third of five Community Walks, with the intent I community priorities for reimagining the

e last of the five Community Walks, with the erstand community priorities for reimagining the

e fourth of five Community Walks, with the intent I community priorities for reimagining the

or attending Community Walk #4 North Heights

the Community Walk. The member of the public

kshop #2.

iry to register for the Community Walk #3 Echo

or the Etobicoke Greenway project.

hops will be held virtually. The member of the process.

ng Community Walk #3 Echo Valley Park to North dor.

kshop #2.

k regarding re-imagining the corridor, responded ing two Community Workshops (August 29).

k regarding re-imagining the corridor, and 29).

and concerns around existing corridor conditions.

kshop #1.

shop #2.

kshop #1.

health and safety in the corridor. Hydro One

Date	Type of communication	Summary
2022-08-22	Phone	Hydro One called a member of the public to provide information relating to he
		scheduled a meeting with the member of the public on August 24.
2022-08-22	Phone	Hydro One called a member of the public to provide information relating to he
		scheduled a meeting with the member of the public on August 24.
2022-08-22	Phone	Hydro One had a phone call with a member of the public to discuss health and
		meeting. Hydro One left a voicemail.
2022-08-22	Email	A member of the public emailed Hydro One to register for a Community Work
2022-08-22	Email	Hydro One emailed a member of the public as a follow-up to their concerns at
2022-08-22	Email	Hydro One emailed a member of the public to thank them for attending the vi
		response to their inquiry regarding future maitenance of the hydro corridor ar
2022-08-22	Email	Hydro One emailed members of the public to provide additional information r
2022-08-22	Email	Hydro One emailed a member of the public to provide additional information
2022-08-22	Email	Hydro One emailed a member of the public to provide additional information
2022-08-22	Email	A member of the public emailed Hydro One to register for Community Worksh
2022-08-23	Phone	Hydro One called a member of the public to answer their questions. Hydro On
2022-08-23	Phone	Hydro One called a member of the public to provide further information regar to leave a voicemail.
2022-08-23	Phone	Hydro One called a member of the public to provide additional information on emailed the member of the public additional resources.
2022-08-23	Phone	A member of the public called Hydro One to provide additional information ab concerns.
2022-08-23	Email	Hydro One emailed a member of the public to confirm their registration for co
2022-08-23	Phone	Hydro One called a member of the public to provide additional information ab voicemail.
2022-08-23	Email	Hydro One emailed a member of the public to confirm the date and time for a on their yard.
2022-08-23	Email	Hydro One emailed a member of the public to provide additional information
2022-08-23	Email	Hydro One emailed a member of the public to thank them for their feedback r responded to questions raised during the virtual meeting regarding noise emit
2022-08-23	Email	Hydro One emailed a member of the public to provide additional project detai the corridor.
2022-08-23	Email	A member of the public emailed Hydro One to provide feedback regarding re-i
		public provided recommendations for the hydro corridor including community
2022-08-24	Meeting	Hydro One had a meeting with members of the public to discuss the health co
		provided additional information regarding Electric and Magnetic Fields (EMF).
		concerns with the proximity of the power lines, and privacy, and stressed the i
2022-08-24	Meeting	Hydro One had a meeting with members of the public in follow up to the com
		information on Electric and Magnetic Fields (EMF). The members of the public
		requested more information on project need and wanted to know if the lines of
		and stated that they would follow up regarding burying the lines.

health and safety in the corridor. Hydro One

health and safety in the corridor. Hydro One

nd safety concerns in the corridor, and offer a site

rkshop on August 29.

about project impacts.

virtual meeting on July 21. Hydro One provided a and future recreational activities.

regarding Electric and Magnetic Fields (EMF).

n regarding Electric and Magnetic Fields (EMF).

on regarding Electric and Magnetic Fields (EMF).

shop #1.

One left a voicemail.

arding burying the lines. Hydro One was unable

on Electric and Magnetic Fields (EMF) and

about the Project. Hydro One addressed their

community workshops on August 29. about the project. Hydro One could not leave a

r a site visit to determine the cause of flooding

n regarding Electric and Magnetic Fields (EMF).

k regarding re-imagining the corridor, and nitted by power lines.

tails, include outreach approach and re-imagining

e-imagining the corridor. The member of the ity gardens, pathways and proper lighting.

concerns for re-energizing the line. Hydro One). The members of the public shared their e importance of preserving trees.

ommunity walks. Hydro One provided additional blic expressed concerns regarding property value, es could be buried. Hydro One addressed concerns

Date	Type of communication	Summary
2022-08-24	Email	Hydro One emailed a member of the public to confirm their registration for Community Workshop #1, and also shared details
		about the project, Class EA process, and materials shared to date.
2022-08-24	Email	A member of the public emailed Hydro One to register for Community Workshop #2.
2022-08-25	Email	A member of the public emailed Hydro One to register for Community Workshop #1.
2022-08-25	Email	A member of the public emailed Hydro One to register for Community Workshop #1.
2022-08-25	Email	Hydro One emailed members of the public to thank them for attending the meetings. Hydro One provided details about the
		proposed Project, work completed to date, and invited the members of the public to the upcoming Workshops. Hydro One
		also committed to follow-up with more details regarding burying the line.
2022-08-25	Email	Hydro One sent a reminder email invitation to a member of the public for upcoming community workshops.
2022-08-25	Email	Hydro One sent a reminder email invitation to a member of the public for upcoming community workshops.
2022-08-25	Email	Hydro One sent a reminder email invitation to a member of the public for upcoming community workshops.
2022-08-25	Email	Hydro One sent a reminder email invitation to a members of the public and the City of Toronto for upcoming community
		workshops.
2022-08-25	Email	Hydro One sent a reminder email invitation to a member of the public for upcoming community workshops.
2022-08-25	Email	Hydro One sent a reminder email invitation to a member of the public for upcoming community workshops.
2022-08-25	Email	Hydro One sent a reminder email invitation to a member of the public for upcoming community workshops.
2022-08-25	Email	A member of the public emailed Hydro One to register for Community Workshop #1.
2022-08-25	Email	A member of the public emailed Hydro One to register for Community Workshop #1.
2022-08-25	Email	A member of the public emailed Hydro One to register for Community Workshop #1.
2022-08-25	Email	A member of the public emailed Hydro One to register for Community Workshop #1.
2022-08-26	Meeting	Hydro One had a meeting with a member of the public to understand flooding concerns on their property. Hydro One
		committed to identify a short and long term solution to help address flooding on their property from the hydro corridor.
2022-08-26	Meeting	Hydro One had a meeting with a member of the public regarding the maintenance of a catch basin. Hydro One provided more details for the upcoming August 29 workshop and stated that they would look into the maitenance responsibility of the catch basin.
2022-08-26	Email	A member of the public emailed Hydro One to register for Community Workshop #1.
2022-08-26	Email	A member of the public emailed Hydro One to register for Community Workshop #2.
2022-08-26	Email	Hydro One emailed a member of the public a reminder for upcoming community workshops.
2022-08-26	Email	Hydro One emailed a member of the public a reminder for upcoming community workshops.
2022-08-26	Email	Hydro One emailed a member of the public a reminder for upcoming community workshops.
2022-08-26	Email	Hydro One emailed a member of the public a reminder for upcoming community workshops.
2022-08-26	Email	Hydro One emailed a member of the public a reminder for upcoming community workshops.
2022-08-26	Email	Hydro One emailed a member of the public a reminder for upcoming community workshops.
2022-08-26	Email	Hydro One emailed a member of the public a reminder for upcoming community workshops.
2022-08-26	Email	Hydro One emailed a member of the public a reminder for upcoming community workshops.
2022-08-26	Email	Hydro One emailed a member of the public a reminder for upcoming community workshops.
2022-08-26	Email	Hydro One emailed a member of the public a reminder for upcoming community workshops.
2022-08-26	Email	Hydro One emailed a member of the public a reminder for upcoming community workshops.
2022-08-26	Email	Hydro One emailed a member of the public a reminder for upcoming community workshops.
		Hydro One emailed a member of the public a reminder for upcoming community workshops.
2022-08-26	Email	
2022-08-26 2022-08-26	Email Email	
2022-08-26	Email	Hydro One emailed a member of the public a reminder for upcoming community workshops.
2022-08-26 2022-08-26	Email Email	Hydro One emailed a member of the public a reminder for upcoming community workshops. Hydro One emailed a member of the public a reminder for upcoming community workshops.
2022-08-26	Email	Hydro One emailed a member of the public a reminder for upcoming community workshops.

Date	Type of communication	Summary
2022-08-26	Email	Hydro One emailed a member of the public a reminder for upcoming community workshops.
2022-08-26	Email	Hydro One emailed a member of the public a reminder for upcoming community workshops.
2022-08-26	Email	A member of the public emailed Hydro One to state that they felt Hydro One was not taking feedback seriously. The member
		of the public stated that the meetings should not be held in August but in September to allow more people to attend.
2022-08-26	Email	Hydro One emailed a member of the public a reminder for upcoming community workshops.
2022-08-26	Email	Hydro One emailed a member of the public a reminder for upcoming community workshops.
2022-08-26	Email	Hydro One emailed a member of the public a reminder for upcoming community workshops.
2022-08-26	Email	Hydro One emailed a member of the public a reminder for upcoming community workshops.
2022-08-26	Email	Hydro One emailed a member of the public a reminder for upcoming community workshops.
2022-08-26	Email	Hydro One emailed a member of the public a reminder for upcoming community workshops.
2022-08-26	Email	Hydro One emailed a member of the public a reminder for upcoming community workshops.
2022-08-26	Email	Hydro One emailed a member of the public a reminder for upcoming community workshops.
2022-08-26	Email	Hydro One emailed a member of the public a reminder for upcoming community workshops.
2022-08-26	Email	Hydro One emailed a member of the public a reminder for upcoming community workshops.
2022-08-26	Email	Hydro One emailed a member of the public a reminder for upcoming community workshops.
2022-08-26	Email	Hydro One emailed a member of the public a reminder for upcoming community workshops.
2022-08-26	Email	Hydro One emailed a member of the public a reminder for upcoming community workshops.
2022-08-26	Email	Hydro One emailed a member of the public a reminder for upcoming community workshops.
2022-08-26	Email	Hydro One emailed a member of the public a reminder for upcoming community workshops.
2022-08-26	Email	Hydro One emailed a member of the public a reminder for upcoming community workshops.
2022-08-26	Email	Hydro One emailed a member of the public a reminder for upcoming community workshops.
2022-08-26	Email	Hydro One emailed a member of the public a reminder for upcoming community workshops.
2022-08-26	Email	Hydro One emailed a member of the public a reminder for upcoming community workshops.
2022-08-26	Email	Hydro One emailed a member of the public a reminder for upcoming community workshops.
2022-08-26	Email	Hydro One emailed a member of the public a reminder for upcoming community workshops.
2022-08-26	Email	Hydro One emailed a member of the public a reminder for upcoming community workshops.
2022-08-26	Email	Hydro One emailed a member of the public a reminder for upcoming community workshops.
2022-08-26	Email	Hydro One emailed a member of the public a reminder for upcoming community workshops.
2022-08-26	Email	Hydro One emailed a member of the public to state that they are only hosting in-person workshops and the materials from
		the workshops will be posted on Hydro One's website.
2022-08-26	Email	A member of the public emailed Hydro One to register for Community Workshop #1.
2022-08-27	Email	Member of the public emailed Hydro One to register for Community Workshop #1.
2022-08-27	Email	A member of the public emailed Hydro One to register for Community Workshop #1.
2022-08-28	Email	A member of the public emailed Hydro One to state that they made alternative plans as they did not receive confirmation for
		the workshop registration.
2022-08-28	Email	A member of the public emailed Hydro One to register for Community Workshop #1.
2022-08-28	Email	A member of the public emailed Hydro One to register for Community Workshop #1.
2022-08-28	Email	A member of the public emailed Hydro One to register for Community Workshop #1.
2022-08-29	Email	Hydro One emailed a member of the public to confirm their registration for Community Workshop #1 and to provide
		additional information about the project.
2022-08-29	Email	Hydro One emailed a member of the public to confirm their registration for Community Workshop #1 and to provide
		additional information about the project.
2022-08-29	Email	Hydro One emailed a member of the public to confirm their registration for Community Workshop #1 and to provide
		additional information about the project.

Date	Type of communication	Summary
	Type of communication	Summary
2022-08-29	Email	Hydro One emailed a member of the public to confirm their registration for Community Workshop #1 and to provide additional information about the project.
2022-08-29	Email	Hydro One emailed a member of the public to confirm their registration for Community Workshop #1 and to provide
		additional information about the project.
2022-08-29	Email	Hydro One emailed a member of the public to confirm their registration for Community Workshop #1 and to provide
		additional information about the project.
2022-08-29	Email	Hydro One emailed a member of the public to confirm their registration for Community Workshop #1 and to provide
		additional information about the project.
2022-08-29	Email	Hydro One emailed a member of the public to confirm their registration for Community Workshop #1 and to provide
		additional information about the project.
2022-08-29	Email	Hydro One emailed a member of the public to confirm their registration for Community Workshop #1 and to provide
		additional information about the project.
2022-08-29	Email	Hydro One emailed a member of the public to confirm their registration for Community Workshop #1 and to provide
		additional information about the project.
2022-08-29	Email	Hydro One emailed a member of the public to confirm their registration for Community Workshop #1 and to provide
		additional information about the project.
2022-08-29	Email	Hydro One emailed a member of the public to confirm their registration for Community Workshop #1 and to provide
		additional information about the project.
2022-08-29	Email	Hydro One emailed a member of the public to confirm their registration for Community Workshop #1 and to provide
2022.00.20	[mail	additional information about the project.
2022-08-29	Email	Hydro One emailed a member of the public to confirm their registration for Community Workshop #1 and to provide
2022-08-29	Email	additional information about the project. Hydro One emailed a member of the public to confirm their registration for Community Workshop #1 and to provide
2022-00-23	Linan	additional information about the project.
2022-08-29	Email	Hydro One emailed a member of the public to confirm their registration for Community Workshop #1 and to provide
	Lindi	additional information about the project.
2022-08-29	Email	Hydro One emailed a member of the public to confirm their registration for Community Workshop #1 and to provide
		additional information about the project.
2022-08-29	Email	Hydro One emailed a member of the public to confirm their registration for Community Workshop #1 and to provide
		additional information about the project.
2022-08-29	Email	Hydro One emailed a member of the public to confirm their registration for Community Workshop #1 and to provide
		additional information about the project.
2022-08-29	Email	Hydro One emailed a member of the public to confirm their registration for Community Workshop #2 and to provide
		additional information about the project.
2022-08-29	Email	Hydro One emailed a member of the public to confirm their registration for Community Workshop #1 and to provide
		additional information about the project.
2022-08-29	Email	Hydro One emailed a member of the public to confirm their registration for Community Workshop #1 and to provide
		additional information about the project.
2022-08-29	Email	Hydro One emailed a member of the public to confirm their registration for Community Workshop #1 and to provide
		additional information about the project.
2022-08-29	Email	Hydro One emailed a member of the public to confirm their registration for Community Workshop #1 and to provide
		additional information about the project.
2022-08-29	Email	Hydro One emailed a member of the public to confirm their registration for Community Workshop #1 and to provide
2022.08.20	Email	additional information about the project.
2022-08-29	Email	A member of the public emailed Hydro One to advise that they were unable to attend Community Workshop #1 and asked if
		there was an opportunity for them to review the materials and share feedback.

Date	Type of communication	Summary
2022-08-29	Corridor workshop	Hydro One conducted Community Design Workshop #1 on August 29, 2022. T
		with the intent of providing high level project details, respond to questions, re
		for reimagining the corridor for the Etobicoke Greenway project.
2022-08-29	Corridor workshop	Hydro One conducted Community Design Workshop #2 on August 29, 2022. T
		with the intent of providing high level project details, respond to questions, re
		for reimagining the corridor for the Etobicoke Greenway project.
2022-08-29	Email	A member of the public emailed Hydro One to state that they think the the pr
		vicinity to the corridor.
2022-08-30	Email	Hydro One emailed a member of the public to confirm that they have been ac
		in future stakeholder engagement. Hydro One also provided details regarding
		completed to date.
2022-08-30	Email	Hydro One emailed a member of the public to note that they are coordinating
		phone number to coordinate scheduling a meeting.
2022-08-30	Email	Hydro One emailed a member of the public to state that the presentation sha
		posted on Hydro One's website. Hydro One noted that as soon as presentaito
		reach out to members of the public.
2022-08-30	Email	A member of the public emailed Hydro One to thank them for confirming the
2022-08-30	Email	Hydro One emailed a member of the public to thank them for their feedback
		them that their feedback would be shared with the project team and design le
2022-08-30	Email	Hydro One emailed a member of the public to thank them for sharing their fe
		their feedback was shared with the project team and design lead.
2022-08-31	Email	Hydro One emailed a member of the public to address their question about the
2022-08-31	Email	Hydro One thanked a member of the public for attending a corridor walk for t
		questions regarding construction work raised during the walk.
2022-08-31	Email	Hydro One emailed a member of the public to thank them for attending a cor
		regarding suitable land for pollinators. Hydro One stated that they are workin
		Authority to identify suitable areas for restoration. Hydro One noted that the
		agencies to leverage educational outreach programs and engage local commu
		restoration.
2022-08-31	Email	Hydro One emailed a member of the public to thank them for attending a cor
		on temporary roadways. Hydro One noted that as part of the proposed proje
		areas to provide access to tower bases. Hydro One stated that once the proje
		removed and the area restored to previous conditions.
2022-08-31	Email	Hydro One thanked a member of the public for attending a corridor walk for t
		questions regarding construction work raised during the walk, and asked for f
		corridor maintenance.
2022-08-31	Email	Hydro One thanked a member of the public for attending a corridor walk for t
		questions regarding construction work raised during the walk and provided ac
2022-09-02	Email	A member of the public emailed Hydro One to request additional information
		event".
2022-09-03	Email	A member of the public emailed Hydro One to propose a community garden a
2022-09-03	Email	A member of the public emailed Hydro One to suggest the addition of commu
2022-09-08	Phone	A member of the public called Hydro One and left a voicemail to discuss the E

. This was the first of two Community Workshops, refine community priorities and building a plan

. This was the last of two Community Workshops, refine community priorities and building a plan

project is a great idea as they live in a close

added to the consultation list and will be included ng the proposed Project and consultation

ing with their internal team and requested a

hared during the community workshops will be ton materials are posted to the webiste they will

neir name has been added to the consultation list.

k regarding the off-leash dog area and noted n lead.

feedback on the comment form and noted that

the tower locations.

r the Etobicoke Greenway project and addressed

orridor walk and provide additional information king with the Toronto and Region Conservation ney are also looking into working with local munity groups to assist with portions of the

orridor walk and provide additional information oject, crews will install temporary roads in certain oject is complete, the temporary roadways will be

r the Etobicoke Greenway project, addressed r further clarification of concerns shared regarding

r the Etobicoke Greenway project, addressed additional details regarding the proposed Project.

on for the "reimagining of the above corridor #4

n as part of the hydro corridor. munity gardens in the hydro corridor. Etobicoke Greenway project.

Date	Type of communication	Summary
2022-09-08	Email	Hydro One emailed a member of the public to thank them for sharing their fee
		hydro corridor. Hydro One noted that their feedback has been shared with the
2022-09-08	Email	Hydro One emailed a member of the public to thank them for sharing their fee
		hydro corridor. Hydro One noted that they shared member's feedback with th
2022-09-08	Email	Hydro One emailed a member of the public to provide additional information
		process, project milestones and links to more resources.
2022-09-08	Email	Hydro One thanked a member of the public for following up by phone and par
		that they've updated their contact information and that they will receive upda
		Greenway project.
2022-09-12	Phone	Hydro One called a member of the public to follow up to their inquiry to learn
		voicemail.
2022-09-12	Phone	Hydro One called a member of the public to provide additional information re
2022-09-12	Email	Hydro One emailed a member of the public to arrange a meeting.
2022-09-12	Email	Hydro One emailed a member of the public to follow up to a question regard
		Station. Hydro One noted that they are still in the early planning stages of the
		be temporary.
2022-09-12	Email	Hydro One emailed a member of the public to address their question regardin
2022-09-12	Email	A member of the public emailed Hydro One regarding mitigation options to a
2022-09-12	Email	A member of the public emailed Hydro One to thank them for providing a resp
		Trespassing" signs in the hydro corridor.
2022-09-12	Email	A member of the public emailed Hydro One to suggest raised sidewalks across
		walkways to be 'continuous'.
2022-09-13	Email	Hydro One thanked a member of the public for sharing their feedback for "Re
		Greenway project and noted that they have shared this feedback with the pro
2022-09-14	Phone	Hydro One called a member of the public to provide more information about
		them for their feedback regarding re-imagining the corridor. Hydro One noted
		design process for creating a shared vision of how the hydro corridor could be
2022-09-14	Email	Hydro One emailed a member of the public to confirm the execution of mitiga
2022 03 14	Lindii	concerns
2022-09-14	Email	Hydro One emailed a member of the public to confirm a meeting date and tim
2022-09-14	Email	A member of the public emailed Hydro One to ask if there will be more public
		members of the public can learn about the impacts and project plan.
2022-09-14	Email	A member of the public emailed Hydro One stating interest in receiving future
2022-09-14	Email	Hydro One emailed a member of the public to answer questions regarding pas
		also included details about the project, additional engagement opportunities i
		available on Hydro One's website.
2022-09-14	Email	Hydro One emailed a member of the public to answer questions regarding pro
		included details about the project, additional engagement opportunities in the
		on Hydro One's website.
2022-09-14	Email	A member of the public emailed Hydro One to thank them for providing a sum
2022-09-15	Door-Knocking	Hydro One knocked on the door of a member of public to provide a letter ider
		corridor, and shared high level project details.
2022-09-15	Door-Knocking	Hydro One knocked on the door of a member of public to provide a letter ider
		corridor, and shared high level project details.

feedback on a community garden within the the project team and design lead. feedback on a community garden within the

their project team and design lead.

on about the project, including the Class EA

participating in their workshop. They indicated odates moving forward regarding the Etobicoke

rn more about the project. Hydro One left a

regarding project cost.

rding the traffic impact near Manby Transmission the project and anticipate that traffic impacts will

ding corridor maintenance.

address existing corridor conditions.

esponse to a a question regarding the "No

oss roadways to allow the hydro corridor

Reimagining the Corridor" for the Etobicoke project team and design lead.

ut the Etobicoke Greenway Project and thanked ed that all feedback will be considered in the be used once the project has been completed.

igation measure to address existing corridor

time.

blic meetings and if there were other ways

ure project notifications.

past and future engagement opportunities. Email es in the Fall, and that additional details are

project details and outreach to date. Email also the Fall, and that additional details are available

ummary and attachments about the project.

dentifying objects or structures located in the

dentifying objects or structures located in the

Date	Type of communication	Summary
2022-09-15	Door-Knocking	Hydro One knocked on the door of a member of public to provide a letter ider
		corridor, and shared high level project details.
2022-09-15	Door-Knocking	Hydro One knocked on the door of a member of public to provide a letter ider
		corridor, and shared high level project details.
2022-09-15	Door-Knocking	Hydro One knocked on the door of a member of public to provide a letter ider
		corridor, and shared high level project details.
2022-09-15	Door-Knocking	Hydro One knocked on the door of a member of public to provide a letter ider
		corridor, and shared high level project details.
2022-09-15	Door-Knocking	Hydro One knocked on the door of a member of public to provide a letter ider
		corridor, and shared high level project details.
2022-09-15	Door-Knocking	Hydro One knocked on the door of a member of public to provide a letter ider
		corridor, and shared high level project details.
2022-09-15	Door-Knocking	Hydro One knocked on the door of a member of public to provide a letter ider
		corridor, and shared high level project details. The member of the public want
		structures.
2022-09-15	Door-Knocking	Hydro One knocked on the door of a member of public to provide a letter ider
		corridor, and shared high level project details.
2022-09-15	Email	A member of the public emailed Hydro One to thank them.
2022-09-16	Meeting	Hydro One had a meeting with a member of the public to further understand
		the public shared concerns regarding tower placement, flooding, power line p
		community outreach, and vegetation work. Hydro One stated that they will lo
		information about health and safety, vegetation work and property flooding.
2022-09-19	Email	A member of the South Eatonville Residents Association (SERA) emailed Hydro
		to thank them for community consultation. SERA stated that they are support
		which include pollinator gardens, pedestrian trails and off-leash areas for dogs
2022-09-20	Phone	A member of the public called Hydro One to understand the vegetation maint
2022-09-20	Email	Hydro One emailed a member of the public to provide additional information
		engagement. Hydro One stated that additional engagement opportunities will
		encouraged the member of the public to visit the project website to learn more
2022-09-27	Phone	Hydro One had a follow-up phone call with a member of the public regarding t
		Hydro One noted that the report has not been finalized and a copy will be pro-
2022-09-28	Email	A member of the public emailed Hydro One to inquire are mitigation measure
2022-09-29	Email	Hydro One emailed a member of the public to request more details about the
2022-10-04	Phone	Hydro One called a member of the public to respond to their inquiry about veg
		voicemail.
2022-10-04	Meeting	Hydro One had a meeting with a member of public regarding objects or struct
		project details. Member of the public requested more information about the o
2022-10-04	Email	A member of the public emailed Hydro One to request that their name be add
		informed of public meetings and project updates.
2022-10-06	Phone	Hydro One had a phone call with a member of the public regarding vegetation
		high level information and committed to connect them with Forestry team for
2022-10-07	Flyer/ Unaddressed Notice	Hydro One mailed postcards to members of the public that contained details a
		stakeholder involvement.
2022-10-08	Meeting	Hydro One had a meeting with a member of public regarding objects or struct
		project details. The member of the public asked general questions about the p

lentifying objects or structures located in the

entifying objects or structures located in the

lentifying objects or structures located in the

entifying objects or structures located in the

entifying objects or structures located in the

entifying objects or structures located in the

lentifying objects or structures located in the anted further details regarding the objects or

entifying objects or structures located in the

d their questions and concerns. The member of proximity, impacts to wildlife, property value, look into the tower placement, provide more

dro One and Ward 2 Etobicoke Centre Councillor or tive of the community amenities proposed ogs.

ntenance work.

on regarding the timing of the community vill be provided in November 2022. Hydro One nore.

g the Electric and Magnetic field (EMF) report. rovided once available.

res regarding flooding from the corridor.

e mitigation mesures.

regetation work required. Hydro One left a

ctures located in the corridor, and also shared e objects or structures.

dded to a stakeholder list so that they are

on work near their property. Hydro One provided for a site visit in the future.

Is about the project and contact information for

ctures located in the corridor, and also shared project including timing, construction impacts

Date	Type of communication	Summary
2022-10-16	Email	A member of the public expressed interest in attending a community walk for
2022-10-18	Email	A member of the public missed notifications regarding the Etobicoke Greenwa
		proposed amenities in the corridor.
2022-10-27	Meeting	Hydro One had a meeting with a member of public regarding objects or struct
		project details. Member of the public requested more information about the o
1		questions about the project including timing, construction impacts, and safety
2022-10-27	Email	A member of the public indicated interest in attending a community open hou
2022-10-28	Email	Hydro One emailed a member of the public to thank them for their feedback r
		responded to questions regarding future engagements. Email included details
		materials shared to date.
2022-10-31	Email	A member of the public emailed Hydro One to register for Community Worksh
2022-11-02	Meeting	Hydro One knocked on the door of a member of public to provide a letter ider
		corridor, and shared project details.
2022-11-02	Flyer/ Unaddressed Notice	Hydro One mailed a notice to members of the public to invite them to upcomi
		and provided details about the Etobicoke Greenway project and contact inform
2022-11-02	Email	Hydro One emailed an invitation to members of the public for the upcoming N
		16 and 17). Invitation included details about the project, Class EA process, opp
		materials shared to date.
2022-11-02	Email	Hydro One emailed an invitation to members of the public for the upcoming N
		16 and 17). Invitation included details about the project, Class EA process, opp
		materials shared to date.
2022-11-02	Email	Hydro One emailed an invitation to members of the public for the upcoming N
		16 and 17). Invitation included details about the project, Class EA process, opp
		materials shared to date.
2022-11-02	Email	Hydro One emailed an invitation to members of the public for the upcoming N
		16 and 17). Invitation included details about the project, Class EA process, opp
		materials shared to date.
2022-11-02	Email	Hydro One emailed an invitation to members of the public for the upcoming N
		16 and 17). Invitation included details about the project, Class EA process, opp
		materials shared to date.
2022-11-02	Email	Hydro One emailed an invitation to members of the public for the upcoming N
		16 and 17). Invitation included details about the project, Class EA process, opp
		materials shared to date.
2022-11-02	Email	Hydro One emailed an invitation to members of the public for the upcoming N
		16 and 17). Invitation included details about the project, Class EA process, opp
2022 11 22		materials shared to date.
2022-11-02	Email	Hydro One emailed an invitation to members of the public for the upcoming N
		16 and 17). Invitation included details about the project, Class EA process, opp
2022 44 02		materials shared to date.
2022-11-02	Email	Hydro One emailed an invitation to members of the public for the upcoming N
		16 and 17). Invitation included details about the project, Class EA process, opp
		materials shared to date.
2022-11-02	Email	Hydro One emailed an invitation to members of the public for the upcoming N
		16 and 17). Invitation included details about the project, Class EA process, opp
		materials shared to date.

or the Etobicoke Greenway project. way project and shared feedback around

uctures located in the corridor, and also shared ne objects or structures, and asked general ety.

ouse for the Etobicoke Greenway project. k regarding re-imagining the corridor, and ils about the project, Class EA process, and

<shop #2.</pre>

dentifying objects or structures located in the

ming open houses on November 16 and 17, 2022 ormation for stakeholder involvement.

g November Community Open Houses (November opportunity to re-imagine the corridor and

g November Community Open Houses (November pportunity to re-imagine the corridor and

g November Community Open Houses (November opportunity to re-imagine the corridor and

November Community Open Houses (November portunity to re-imagine the corridor and

g November Community Open Houses (November opportunity to re-imagine the corridor and

g November Community Open Houses (November pportunity to re-imagine the corridor and

g November Community Open Houses (November opportunity to re-imagine the corridor and

s November Community Open Houses (November portunity to re-imagine the corridor and

g November Community Open Houses (November opportunity to re-imagine the corridor and

s November Community Open Houses (November portunity to re-imagine the corridor and

Date	Type of communication	Summary
2022-11-02	Email	Hydro One emailed an invitation to members of the public for the upcoming N
		16 and 17). Invitation included details about the project, Class EA process, op
		materials shared to date.
2022-11-02	Email	Hydro One emailed an invitation to members of the public for the upcoming N
		16 and 17). Invitation included details about the project, Class EA process, op
		materials shared to date.
2022-11-02	Email	Hydro One emailed an invitation to members of the public for the upcoming N
		16 and 17). Invitation included details about the project, Class EA process, op
		materials shared to date.
2022-11-02	Email	Hydro One emailed an invitation to members of the public for the upcoming N
		16 and 17). Invitation included details about the project, Class EA process, op
		materials shared to date.
2022-11-02	Email	Hydro One emailed an invitation to members of the public for the upcoming N
		16 and 17). Invitation included details about the project, Class EA process, op
		materials shared to date.
2022-11-02	Email	Hydro One emailed an invitation to members of the public for the upcoming I
		16 and 17). Invitation included details about the project, Class EA process, op
		materials shared to date.
2022-11-02	Email	Hydro One emailed an invitation to members of the public for the upcoming f
		16 and 17). Invitation included details about the project, Class EA process, op
		materials shared to date.
2022-11-02	Email	Hydro One emailed an invitation to members of the public for the upcoming I
		16 and 17). Invitation included details about the project, Class EA process, op
		materials shared to date.
2022-11-02	Email	Hydro One emailed an invitation to members of the public for the upcoming f
		16 and 17). Invitation included details about the project, Class EA process, op
		materials shared to date.
2022-11-02	Email	Hydro One emailed an invitation to members of the public for the upcoming N
	2.000	16 and 17). Invitation included details about the project, Class EA process, op
		materials shared to date.
2022-11-02	Email	Hydro One emailed an invitation to members of the public for the upcoming I
	Lindi	16 and 17). Invitation included details about the project, Class EA process, op
		materials shared to date.
2022-11-02	Email	Hydro One emailed an invitation to members of the public for the upcoming N
	Lindi	16 and 17). Invitation included details about the project, Class EA process, op
		materials shared to date.
2022-11-02	Email	Hydro One emailed an invitation to members of the public for the upcoming f
2022-11-02	Lillali	16 and 17). Invitation included details about the project, Class EA process, op
		materials shared to date.
2022 11 02	Email	Hydro One emailed an invitation to members of the public for the upcoming f
2022-11-02	Ellidii	
		16 and 17). Invitation included details about the project, Class EA process, op
2022 11 02		materials shared to date.
2022-11-02	Email	Hydro One emailed an invitation to members of the public for the upcoming N
		16 and 17). Invitation included details about the project, Class EA process, opp
		materials shared to date.

g November Community Open Houses (November opportunity to re-imagine the corridor and

g November Community Open Houses (November pportunity to re-imagine the corridor and

g November Community Open Houses (November opportunity to re-imagine the corridor and

s November Community Open Houses (November portunity to re-imagine the corridor and

g November Community Open Houses (November opportunity to re-imagine the corridor and

g November Community Open Houses (November pportunity to re-imagine the corridor and

g November Community Open Houses (November opportunity to re-imagine the corridor and

g November Community Open Houses (November pportunity to re-imagine the corridor and

g November Community Open Houses (November opportunity to re-imagine the corridor and

g November Community Open Houses (November pportunity to re-imagine the corridor and

g November Community Open Houses (November opportunity to re-imagine the corridor and

s November Community Open Houses (November portunity to re-imagine the corridor and

g November Community Open Houses (November opportunity to re-imagine the corridor and

November Community Open Houses (November portunity to re-imagine the corridor and

g November Community Open Houses (November opportunity to re-imagine the corridor and

Date	Type of communication	Summary
2022-11-02	Email	Hydro One emailed an invitation to members of the public for the upcoming N
		16 and 17). Invitation included details about the project, Class EA process, opp
		materials shared to date.
2022-11-02	Email	Hydro One emailed an invitation to members of the public for the upcoming N
		16 and 17). Invitation included details about the project, Class EA process, opp
		materials shared to date.
2022-11-02	Email	Hydro One emailed an invitation to members of the public for the upcoming N
		16 and 17). Invitation included details about the project, Class EA process, opp
		materials shared to date.
2022-11-02	Email	Hydro One emailed an invitation to members of the public for the upcoming N
		16 and 17). Invitation included details about the project, Class EA process, opp
		materials shared to date.
2022-11-02	Email	Hydro One emailed an invitation to members of the public for the upcoming N
		16 and 17). Invitation included details about the project, Class EA process, opp
		materials shared to date.
2022-11-02	Email	Hydro One emailed an invitation to members of the public for the upcoming N
		16 and 17). Invitation included details about the project, Class EA process, opp
		materials shared to date.
2022-11-02	Email	Hydro One emailed an invitation to members of the public for the upcoming N
		16 and 17). Invitation included details about the project, Class EA process, opp
		materials shared to date.
2022-11-02	Email	A member of the public emailed Hydro One to register for Community Open H
2022-11-02	Email	A member of the public emailed Hydro One to register for Community Open H
2022-11-02	Email	A member of the public emailed Hydro One to register for a Community Walk
2022-11-02	Email	A member of the public emailed Hydro One to register for Community Open H
2022-11-02	Email	A member of the public emailed Hydro One to register for Community Open H
2022-11-02	Email	A member of the public emailed Hydro One to register for Community Open H
2022-11-02	Email	A member of the public emailed Hydro One to register for Community Open H
2022-11-02	Email	A member of the public emailed Hydro One to register for Community Open H
2022-11-02	Email	A member of the public emailed Hydro One to register for Community Open H
2022-11-02	Email	A member of the public emailed Hydro One to register for Community Open H
2022-11-02	Email	Hydro One emailed an invitation to members of the public for the upcoming N
		16 and 17). Invitation included details about the project, Class EA process, opp
		materials shared to date.
2022-11-02	Email	Hydro One emailed an invitation to members of the public for the upcoming N
		16 and 17). Invitation included details about the project, Class EA process, opp
		materials shared to date.
2022-11-02	Email	Hydro One emailed an invitation to members of the public for the upcoming N
		16 and 17). Invitation included details about the project, Class EA process, opp
		materials shared to date.
2022-11-02	Email	Hydro One emailed an invitation to members of the public for the upcoming N
		16 and 17). Invitation included details about the project, Class EA process, opp
		materials shared to date.
2022-11-03	Email	A member of the public emailed Hydro One to register for Community Open H
2022-11-03	Email	A member of the public emailed Hydro One to register for Community Open H
2022-11-03	Email	A member of the public emailed Hydro One to register for Community Open H

g November Community Open Houses (November opportunity to re-imagine the corridor and

g November Community Open Houses (November opportunity to re-imagine the corridor and

g November Community Open Houses (November opportunity to re-imagine the corridor and

g November Community Open Houses (November opportunity to re-imagine the corridor and

g November Community Open Houses (November opportunity to re-imagine the corridor and

g November Community Open Houses (November opportunity to re-imagine the corridor and

g November Community Open Houses (November opportunity to re-imagine the corridor and

House #1 on November 16.

House #2 on November 17.

alk #1 on November 16.

House #1 on November 16.

House #1 on November 16.

House #2 on November 17.

g November Community Open Houses (November opportunity to re-imagine the corridor and

g November Community Open Houses (November opportunity to re-imagine the corridor and

g November Community Open Houses (November opportunity to re-imagine the corridor and

g November Community Open Houses (November opportunity to re-imagine the corridor and

House #1 on November 16. House #2 on November 17. House #2 on November 17.

Date	Type of communication	Summary
2022-11-03	Email	A member of the public emailed Hydro One to register for Community Open H
2022-11-03	Email	Member of the public emailed Hydro One to register for the November 17 Op
		signing up for a Open House online.
2022-11-03	Email	Hydro One emailed a member of the public that was having difficulties signing
		confirmed their registration for Community Open House #2 on November 17.
2022-11-03	Email	A member of the public emailed Hydro One to register for Community Open H
2022-11-04	Email	A member of the public emailed Hydro One to register for Community Open H
2022-11-04	Email	Hydro One emailed an invitation to members of the public to provide logistica
		(November 16 and 17).
2022-11-04	Email	Hydro One emailed an invitation to members of the public to provide logistica
		(November 16 and 17).
2022-11-04	Email	Hydro One emailed an invitation to members of the public to provide logistica
		(November 16 and 17).
2022-11-04	Email	Hydro One emailed an invitation to members of the public to provide logistica
		(November 16 and 17).
2022-11-04	Email	Hydro One emailed members of the public to provide additional information r
		Email included additional preliminary details around engagement next steps a
2022-11-04	Email	A member of the public emailed Hydro One to register for Community Open H
2022-11-05	Email	A member of the public emailed Hydro One to register for Community Open H
2022-11-07	Phone	A member of the public called Hydro One to discuss the registered letter they
		corridor and requested more information regarding vegetation preservation. I
		vegetation work and stated that they will connect the member of the public w
		team to understand the work required adjacent to their property.
2022-11-08	Email	A member of the public emailed Hydro One to register for Community Open H
2022-11-09	Phone	A member of the public called Hydro One to ask about the November Open He
2022-11-09	Email	A member of the public emailed Hydro One to register for Community Open H
2022-11-09	Email	A member of the public emailed Hydro One to register for Community Open H
2022-11-09	Email	A member of the public emailed Hydro One to register for Community open H
2022-11-09	Email	A member of the public emailed Hydro One requesting clarification regarding
2022-11-09	Fmail	objects in the corridor.
2022-11-09	Email Phone	A member of the public emailed Hydro One to register for Community Open H
2022-11-10	Phone	Hydro One called a member of the public to collect feedback regarding ameni the call, Hydro One also shared details about the project, the approach for rei
		attend the upcoming open houses.
2022-11-10	Phone	Hydro One called a member of the public to follow-up regarding an upcoming
2022-11-10	FIIOIle	voice message.
2022-11-10	Email	Hydro One provided an email response to a member of the public regarding the
2022-11-10	Lindii	included high level project details and the Notice of Commencement.
2022-11-10	Email	A member of the public emailed Hydro One to register for Community Open F
2022-11-10	Email	A member of the public emailed Hydro One to register for Community Open F
2022-11-10	Phone	Hydro One called a member of the public to organize a meeting to share proje
	FILUTE	vegetation, and respond to questions. Resident indicated he would be on vaca
2022-11-11	Phone	Hydro One called a member of the public to organize a meeting to share proje
2022 11-11	i none	vegetation, and respond to questions. Meeting was booked for November 15.
2022-11-11	Phone	Hydro One called a member of the public to schedule a site meeting with the
2022-11-11	Phone	Hydro One called a member of the public to schedule a site meeting with the Hydro One called a member of the public to schedule a site meeting with the
2022-11-11	FIIUIR	Tryuro one caned a member of the public to schedule a site meeting with the

House #2 on November 17.

Open House since they were having difficulties

ng up for the Community Open House. Hydro One 7.

House #1 on November 16.

House #1 on November 16.

ical details for upcoming Community Workshops

cal details for upcoming Community Workshops

ical details for upcoming Community Workshops

cal details for upcoming Community Workshops

n regarding requests to bury the power lines. s and materials shared to date.

House #1 on November 16.

House #1 on November 16.

ey received about structures or objects in the

. Hydro One provided information about

with Hydro One's Forestry team and Real Estate

House #1 on November 16.

House and left a voice message.

House #1 on November 16.

House #2 on November 17.

House #1 on November 16.

ng a letter they received about structures or

House #2 on November 17.

nities that can be included in the corridor. During eimagining the corridor and an invitation to the

ng Community Open House. Hydro One left a

the area where the project will take place. Email

House #2 on November 17.

House #1 on November 16.

oject details, including approach to preserve

acation over the next few weeks.

oject details, including approach to preserve 5.

ne project team on November 15.

e project team on November 15.

Date	Type of communication	Summary
2022-11-11	Phone	Hydro One called a member of the public to schedule a site meeting with the
2022-11-11	Phone	Hydro One called a member of the public to schedule a site meeting with the
2022-11-11	Phone	Hydro One called a member of the public to schedule a site meeting with the
2022-11-11	Phone	Hydro One called a member of the public to organize a meeting to share proje
		vegetation, and respond to questions. Meeting was scheduled for November 1
2022-11-11	Phone	Hydro One called a member of the public to follow-up on their voice message
2022-11-11	Email	Hydro One provided an email response to a member of the public.
2022-11-13	Email	A member of the public emailed Hydro One to register for Community Works
2022-11-15	Door-Knocking	Hydro One knocked on the door of a member of public to share project details
		and responded to questions. Hydro One also provide them with a letter that in
		contact details.
2022-11-15	Door-Knocking	Hydro One knocked on the door of a member of public to share project details
		and respond to questions. Member of the public was not home and Hydro On
		about the project and contact details.
2022-11-15	Door-Knocking	Hydro One knocked on the door of a member of public to share project details
		and respond to questions. Hydro One scheduled a meeting with the member
2022-11-15	Door-Knocking	Hydro One knocked on the door of a member of public to share project details
		and respond to questions. Member of the public was not home and Hydro On
		about the project and contact details.
2022-11-15	Door-Knocking	Hydro One knocked on the door of a member of public to share project details
		and responded to questions. Hydro One also provide them with a letter that in
		contact details.
2022-11-15	Meeting	Hydro One met on site with a member of the public to share project details, ir
	-	respond to questions and listen to feedback. Resident had shared the importa
		committed to follow-up with more details by email.
2022-11-15	Door-Knocking	Hydro One knocked on the door of a member of public to share project detail
		and respond to questions. Member of the public was not home and Hydro On
		about the project and contact details.
2022-11-15	Phone	A member of the public called Hydro One to discuss the Etobicoke Greenway
		project email list.
2022-11-15	Phone	A member of the public called Hydro One to discuss the Etobicoke Greenway
2022-11-15	Phone	A member of the public called Hydro One to discuss the Etobicoke Greenway
2022-11-15	Door-Knocking	Hydro One knocked on the door of a member of public to provide a letter ider
	, i i i i i i i i i i i i i i i i i i i	corridor, and shared project details. Member of the public requested more inf
2022-11-15	Meeting	Hydro One met on site with a member of the public to share project details, ir
	5	respond to questions and listen to feedback. Resident was pleased to hear abo
2022-11-15	Meeting	Hydro One met on site with a member of the public to share project details, ir
		respond to questions and listen to feedback. All questions were answered.
2022-11-15	Meeting	Hydro One met on site with a member of the public to share project details, in
		respond to questions and listen to feedback. The member of the public reques
		tower and Hydro One committed to look into the tower location.
<u> </u>		

- e project team on November 15.
- ne project team on November 15.
- ne project team on November 15.
- oject details, including approach to preserve er 15.
- ge regarding the November Open House.

kshop #2 on November 17.

- ails, including approach to preserve vegetation, t included general details about the project and
- ails, including approach to preserve vegetation, One left a letter that included general details
- ails, including approach to preserve vegetation, er of the member of the public on November 17.
- ails, including approach to preserve vegetation, One left a letter that included general details
- ails, including approach to preserve vegetation, tincluded general details about the project and
- , including approach to preserve vegetation, rtance of preserving vegetation and Hydro One
- ails, including approach to preserve vegetation, One left a letter that included general details
- ay project and to confirm that they are on the
- ay project.
- ay project and requested a call back. dentifying objects or structures located in the information about the objects or structures.
- , including approach to preserve vegetation, about approach to preserve vegetation.
- including approach to preserve vegetation,
- , including approach to preserve vegetation, uested more information on the location of the

Date	Type of communication	Summary
2022-11-15	Meeting	Hydro One met on site with a member of the public to share project details, in
		respond to questions and listen to feedback. The member of the public was sa
		to date.
2022-11-15	Meeting	Hydro One met on site with a member of the public to share project details, in
		respond to questions and listen to feedback. All questions were answered.
2022-11-15	Email	Hydro One followed up by email with a member of the public following a site
		regarding concern. Email also included details about the project, Class EA proc
		materials shared to date and invitation to upcoming upcoming November Cor
2022-11-15	Email	A member of the public emailed Hydro One to express interest in registering f
2022-11-16	Event (hosted)	Hydro One hosted a Virtual Community Open House for members of the publ
		Greenway Project, the process to rebuild and energize the line, feedback and
		commitment to reimagine the corridor and the Class Environmental Assessme
2022-11-16	Email	Hydro One emailed members of the public to confirm their attendance for the
2022-11-16	Email	A member of the public emailed Hydro One to express interest in registering f
2022-11-16	Event (hosted)	Hydro One conducted a Community Open House #1 on November 16, 2022.
		Houses to provide an update on the project including the Class EA process, pr
		potential project impacts and proposed mitigations.
2022-11-16	Email	A member of the public emailed Hydro One to provide suggestions for paved
2022-11-17	Meeting	Hydro One met with a member of the public on-site to share details about the
2022-11-17	Comment Form	A member of the public provided Hydro One their comment form for the Com
2022-11-17	Comment Form	A member of the public provided Hydro One their comment form for the Com
2022-11-17	Comment Form	A member of the public provided Hydro One their comment form for the Com
2022-11-17	Comment Form	A member of the public provided Hydro One their comment form for the Com
2022-11-17	Comment Form	A member of the public provided Hydro One their comment form for the Com
2022-11-17	Comment Form	A member of the public provided Hydro One their comment form for the Com
2022-11-17	Comment Form	A member of the public provided Hydro One their comment form for the Com
2022-11-17	Email	A member of the public expressed interest in joining the mailing list for the Et
2022-11-17	Phone	Hydro One called a member of the public to follow-up on their phone call.
2022-11-17	Phone	Hydro One called a member of the public to follow-up on their phone call abo
2022-11-17	Phone	Hydro One called a member of the public to follow-up on their phone call.
2022-11-17	Phone	Hydro One called a member of the public to offer a site meeting to share proj
		vegetation, respond to questions and listen to feedback. The member of the p
		November 17 Open House instead of a meeting.
2022-11-17	Phone	Hydro One called a member of the public to provide details on how to use the
2022-11-17	Email	Hydro One emailed a member of the public to confirm that they'd been added
2022-11-17	Email	Hydro One emailed a member of the public to follow up on their voicemail re
2022-11-17	Email	Hydro One emailed a member of the public to confirm receipt of their email.
2022-11-17	Email	Hydro One emailed a member of the public the link for a virtual meeting.
2022-11-17	Email	A member of the public emailed Hydro One regarding a letter that they had si
		Hydro One regarding the importance of protecting and preserving vegetation.
2022-11-17	Email	Hydro One emailed members of the public to thank them for confirming their
		One provided them with details on time and location.
2022-11-17	Event (hosted)	Hydro One conducted a Community Open House on November 17, 2022. This
		houses to provide an update on the project including the Class EA process, pr
		potential project impacts and proposed mitigations.

, including approach to preserve vegetation, satisfied with the approach and communication

including approach to preserve vegetation,

te meeting regarding receiving additional details rocess, opportunity to re-imagine the corridor, community Open Houses (November 16 and 17).

g for the Open House on November 16. blic to provide an update on the Etobicoke ad input that has been received, and their ment process.

the Open House on November 16.

g for the Open House on November 17.

2. This was the first of two Community Open proposed line design, construction activities,

d bike paths in the corridor.

the Etobicoke Greenway project.

ommunity Open House on November 17.

Etobicoke Greenway project.

bout construction impact on coyotes.

oject details, including approach to preserve e public expressed interest in participating on the

he virtual room.

led to the project email list.

regarding the Etobicoke Greenway project.

l signed alongside their neighbours and mailed to on.

eir attendance for an upcoming meeting. Hydro

nis was the second of two community open proposed line design, construction activities,

Date	Type of communication	Summary
2022-11-18	Phone	Hydro One called a member of the public and left a voice message to cancel the offered to meet on November 22.
2022-11-18	Phone	A member of the public called Hydro One to sign up for project updates.
2022-11-22	Door-Knocking	Hydro One knocked on the door of a member of public to share project details
		and respond to questions. Member of the public was not home and Hydro On
		about the project and contact details.
2022-11-22	Door-Knocking	Hydro One knocked on the door of a member of public to share project details
		and respond to questions. Member of the public was not home and Hydro On
		about the project and contact details.
2022-11-22	Door-Knocking	Hydro One knocked on the door of a member of public to share project details
	Ŭ	and respond to questions. Member of the public was not home and Hydro On
		about the project and contact details.
2022-11-22	Door-Knocking	Hydro One knocked on the door of a member of public to share project details
	5	and respond to questions. Member of the public was not home and Hydro On
		about the project and contact details.
2022-11-22	Door-Knocking	Hydro One knocked on the door of a member of public to share project details
	C C	and respond to questions. Member of the public was not home and Hydro On
		about the project and contact details.
2022-11-22	Door-Knocking	Hydro One knocked on the door of a member of public to share project details
		and respond to questions. Member of the public was not home and Hydro On
		about the project and contact details.
2022-11-22	Door-Knocking	Hydro One knocked on the door of a member of public to share project details
	C C	and respond to questions. Member of the public was not home and Hydro On
		about the project and contact details.
2022-11-22	Door-Knocking	Hydro One knocked on the door of a member of public to share project details
		and respond to questions. Member of the public was not home and Hydro On
		about the project and contact details.
2022-11-22	Door-Knocking	Hydro One knocked on the door of a member of public to share project details
	-	and respond to questions. Member of the public was not home and Hydro On
		about the project and contact details.
2022-11-22	Door-Knocking	Hydro One knocked on the door of a member of public to share project details
	_	and respond to questions. Member of the public was not home and Hydro On
		about the project and contact details.
2022-11-22	Door-Knocking	Hydro One knocked on the door of a member of public to share project details
	-	and respond to questions. Member of the public was not home and Hydro On
		about the project and contact details.
2022-11-22	Door-Knocking	Hydro One knocked on the door of a member of public to share project details
		and respond to questions. Member of the public was not home and Hydro On
		about the project and contact details.
2022-11-22	Door-Knocking	Hydro One knocked on the door of a member of public to share project detail
		and respond to questions. Member of the public was not home and Hydro On
		about the project and contact details.
2022-11-22	Door-Knocking	Hydro One knocked on the door of a member of public to share project details
	5	and respond to questions. Member of the public was not home and Hydro On
		about the project and contact details.

their meeting on Monday November 21, and

ails, including approach to preserve vegetation, One left a letter that included general details

ails, including approach to preserve vegetation, Dne left a letter that included general details

ails, including approach to preserve vegetation, One left a letter that included general details

ails, including approach to preserve vegetation, Dne left a letter that included general details

ails, including approach to preserve vegetation, One left a letter that included general details

ails, including approach to preserve vegetation, Dne left a letter that included general details

ails, including approach to preserve vegetation, One left a letter that included general details

ails, including approach to preserve vegetation, Dne left a letter that included general details

ails, including approach to preserve vegetation, One left a letter that included general details

ails, including approach to preserve vegetation, Dne left a letter that included general details

ails, including approach to preserve vegetation, One left a letter that included general details

ails, including approach to preserve vegetation, One left a letter that included general details

ails, including approach to preserve vegetation, One left a letter that included general details

ails, including approach to preserve vegetation, Dne left a letter that included general details

Date Type of communication Summary 2022-11-22 Door-Knocking Hydro One knocked on the door of a member and respond to questions. Member of the pub about the project and contact details. 2022-11-22 Door-Knocking Hydro One knocked on the door of a member and respond to questions. Member of the pub about the project and contact details. 2022-11-22 Door-Knocking Hydro One knocked on the door of a member and respond to questions. Member of the pub about the project and contact details. 2022-11-22 Door-Knocking Hydro One knocked on the door of a member and respond to questions. Member of the pub about the project and contact details. 2022-11-22 Door-Knocking Hydro One knocked on the door of a member and respond to questions. Member of the pub about the project and contact details. 2022-11-22 Door-Knocking Hydro One knocked on the door of a member and respond to questions. Member of the pub about the project and contact details. 2022-11-22 Door-Knocking Hydro One knocked on the door of a member and respond to questions. Member of the pub about the project and contact details. 2022-11-22 Door-Knocking Hydro One knocked on the door of a member and respond to questions. Member of the pub about the project and contact details. 2022-11-22 Door-Knocking Hydro One knocked on the door of a member and respond to questions. Member of the pub about the pro	lic was not home and Hydro On of public to share project detail lic was not home and Hydro On of public to share project detail lic was not home and Hydro On of public to share project detail lic was not home and Hydro On of public to share project detail lic was not home and Hydro On
about the project and contact details. 2022-11-22 Door-Knocking Hydro One knocked on the door of a member and respond to questions. Member of the pub about the project and contact details. 2022-11-22 Door-Knocking Hydro One knocked on the door of a member and respond to questions. Member of the pub about the project and contact details. 2022-11-22 Door-Knocking Hydro One knocked on the door of a member and respond to questions. Member of the pub about the project and contact details. 2022-11-22 Door-Knocking Hydro One knocked on the door of a member and respond to questions. Member of the pub about the project and contact details. 2022-11-22 Door-Knocking Hydro One knocked on the door of a member and respond to questions. Member of the pub about the project and contact details. 2022-11-22 Door-Knocking Hydro One knocked on the door of a member and respond to questions. Member of the pub about the project and contact details. 2022-11-22 Door-Knocking Hydro One knocked on the door of a member and respond to questions. Member of the pub about the project and contact details. 2022-11-22 Door-Knocking Hydro One knocked on the door of a member and respond to questions. Member of the pub about the project and contact details. 2022-11-22 Door-Knocking Hydro One knocked on the door of a member and respond to questions. Member of the pub about the project and contact details. 2022-11-22	of public to share project details lic was not home and Hydro On of public to share project details lic was not home and Hydro On of public to share project details lic was not home and Hydro On of public to share project details lic was not home and Hydro On
2022-11-22 Door-Knocking Hydro One knocked on the door of a member and respond to questions. Member of the pub about the project and contact details. 2022-11-22 Door-Knocking Hydro One knocked on the door of a member and respond to questions. Member of the pub about the project and contact details. 2022-11-22 Door-Knocking Hydro One knocked on the door of a member and respond to questions. Member of the pub about the project and contact details. 2022-11-22 Door-Knocking Hydro One knocked on the door of a member and respond to questions. Member of the pub about the project and contact details. 2022-11-22 Door-Knocking Hydro One knocked on the door of a member and respond to questions. Member of the pub about the project and contact details. 2022-11-22 Door-Knocking Hydro One knocked on the door of a member and respond to questions. Member of the pub about the project and contact details. 2022-11-22 Door-Knocking Hydro One knocked on the door of a member and respond to questions. Member of the pub about the project and contact details. 2022-11-22 Door-Knocking Hydro One knocked on the door of a member and respond to questions. Member of the pub about the project and contact details. 2022-11-22 Door-Knocking Hydro One knocked on the door of a member and respond to questions. Member of the pub about the project and contact details. 2022-11-22 Door-Knocking Hydro One knocked on the door of a	lic was not home and Hydro On of public to share project details lic was not home and Hydro On of public to share project details lic was not home and Hydro On of public to share project details lic was not home and Hydro On
and respond to questions. Member of the pub about the project and contact details. 2022-11-22 Door-Knocking Hydro One knocked on the door of a member and respond to questions. Member of the pub about the project and contact details. 2022-11-22 Door-Knocking Hydro One knocked on the door of a member and respond to questions. Member of the pub about the project and contact details. 2022-11-22 Door-Knocking Hydro One knocked on the door of a member and respond to questions. Member of the pub about the project and contact details. 2022-11-22 Door-Knocking Hydro One knocked on the door of a member and respond to questions. Member of the pub about the project and contact details. 2022-11-22 Door-Knocking Hydro One knocked on the door of a member and respond to questions. Member of the pub about the project and contact details. 2022-11-22 Door-Knocking Hydro One knocked on the door of a member and respond to questions. Member of the pub about the project and contact details. 2022-11-22 Door-Knocking Hydro One knocked on the door of a member and respond to questions. Member of the pub about the project and contact details.	lic was not home and Hydro On of public to share project detail lic was not home and Hydro On of public to share project detail lic was not home and Hydro On of public to share project detail lic was not home and Hydro On
about the project and contact details.2022-11-22Door-KnockingHydro One knocked on the door of a member and respond to questions. Member of the pub about the project and contact details.2022-11-22Door-KnockingHydro One knocked on the door of a member and respond to questions. Member of the pub about the project and contact details.2022-11-22Door-KnockingHydro One knocked on the door of a member and respond to questions. Member of the pub about the project and contact details.2022-11-22Door-KnockingHydro One knocked on the door of a member and respond to questions. Member of the pub about the project and contact details.2022-11-22Door-KnockingHydro One knocked on the door of a member and respond to questions. Member of the pub about the project and contact details.2022-11-22Door-KnockingHydro One knocked on the door of a member and respond to questions. Member of the pub about the project and contact details.2022-11-22Door-KnockingHydro One knocked on the door of a member and respond to questions. Member of the pub about the project and contact details.2022-11-22Door-KnockingHydro One knocked on the door of a member and respond to questions. Member of the pub about the project and contact details.2022-11-22Door-KnockingHydro One knocked on the door of a member and respond to questions. Member of the pub about the project and contact details.2022-11-22Door-KnockingHydro One knocked on the door of a member and respond to questions. Member of the pub about the project and contact details.	of public to share project details lic was not home and Hydro On of public to share project details lic was not home and Hydro On of public to share project details lic was not home and Hydro On
2022-11-22Door-KnockingHydro One knocked on the door of a member and respond to questions. Member of the pub about the project and contact details.2022-11-22Door-KnockingHydro One knocked on the door of a member and respond to questions. Member of the pub about the project and contact details.2022-11-22Door-KnockingHydro One knocked on the door of a member and respond to questions. Member of the pub about the project and contact details.2022-11-22Door-KnockingHydro One knocked on the door of a member and respond to questions. Member of the pub about the project and contact details.2022-11-22Door-KnockingHydro One knocked on the door of a member and respond to questions. Member of the pub about the project and contact details.2022-11-22Door-KnockingHydro One knocked on the door of a member and respond to questions. Member of the pub about the project and contact details.2022-11-22Door-KnockingHydro One knocked on the door of a member and respond to questions. Member of the pub about the project and contact details.2022-11-22Door-KnockingHydro One knocked on the door of a member and respond to questions. Member of the pub about the project and contact details.2022-11-22Door-KnockingHydro One knocked on the door of a member and respond to questions. Member of the pub about the project and contact details.2022-11-22Door-KnockingHydro One knocked on the door of a member and respond to questions. Member of the pub about the project and contact details.	lic was not home and Hydro On of public to share project details lic was not home and Hydro On of public to share project details lic was not home and Hydro On
2022-11-22Door-KnockingHydro One knocked on the door of a member and respond to questions. Member of the pub about the project and contact details.2022-11-22Door-KnockingHydro One knocked on the door of a member and respond to questions. Member of the pub about the project and contact details.2022-11-22Door-KnockingHydro One knocked on the door of a member and respond to questions. Member of the pub about the project and contact details.2022-11-22Door-KnockingHydro One knocked on the door of a member and respond to questions. Member of the pub about the project and contact details.2022-11-22Door-KnockingHydro One knocked on the door of a member and respond to questions. Member of the pub about the project and contact details.2022-11-22Door-KnockingHydro One knocked on the door of a member and respond to questions. Member of the pub about the project and contact details.2022-11-22Door-KnockingHydro One knocked on the door of a member and respond to questions. Member of the pub about the project and contact details.2022-11-22Door-KnockingHydro One knocked on the door of a member and respond to questions. Member of the pub about the project and contact details.2022-11-22Door-KnockingHydro One knocked on the door of a member and respond to questions. Member of the pub about the project and contact details.2022-11-22Door-KnockingHydro One knocked on the door of a member and respond to questions. Member of the pub about the project and contact details.	lic was not home and Hydro On of public to share project details lic was not home and Hydro On of public to share project details lic was not home and Hydro On
about the project and contact details. 2022-11-22 Door-Knocking Hydro One knocked on the door of a member and respond to questions. Member of the pub about the project and contact details. 2022-11-22 Door-Knocking Hydro One knocked on the door of a member and respond to questions. Member of the pub about the project and contact details. 2022-11-22 Door-Knocking Hydro One knocked on the door of a member and respond to questions. Member of the pub about the project and contact details. 2022-11-22 Door-Knocking Hydro One knocked on the door of a member and respond to questions. Member of the pub about the project and contact details. 2022-11-22 Door-Knocking Hydro One knocked on the door of a member and respond to questions. Member of the pub about the project and contact details. 2022-11-22 Door-Knocking Hydro One knocked on the door of a member and respond to questions. Member of the pub about the project and contact details. 2022-11-22 Door-Knocking Hydro One knocked on the door of a member and respond to questions. Member of the pub about the project and contact details.	of public to share project detail lic was not home and Hydro On of public to share project detail lic was not home and Hydro On
2022-11-22Door-KnockingHydro One knocked on the door of a member and respond to questions. Member of the pub about the project and contact details.2022-11-22Door-KnockingHydro One knocked on the door of a member and respond to questions. Member of the pub about the project and contact details.2022-11-22Door-KnockingHydro One knocked on the door of a member and respond to questions. Member of the pub about the project and contact details.2022-11-22Door-KnockingHydro One knocked on the door of a member and respond to questions. Member of the pub about the project and contact details.2022-11-22Door-KnockingHydro One knocked on the door of a member and respond to questions. Member of the pub about the project and contact details.2022-11-22Door-KnockingHydro One knocked on the door of a member and respond to questions. Member of the pub about the project and contact details.2022-11-22Door-KnockingHydro One knocked on the door of a member and respond to questions. Member of the pub about the project and contact details.	lic was not home and Hydro On of public to share project detail lic was not home and Hydro On
2022-11-22Door-KnockingHydro One knocked on the door of a member and respond to questions. Member of the pub about the project and contact details.2022-11-22Door-KnockingHydro One knocked on the door of a member and respond to questions. Member of the pub about the project and contact details.2022-11-22Door-KnockingHydro One knocked on the door of a member and respond to questions. Member of the pub about the project and contact details.2022-11-22Door-KnockingHydro One knocked on the door of a member and respond to questions. Member of the pub about the project and contact details.2022-11-22Door-KnockingHydro One knocked on the door of a member and respond to questions. Member of the pub about the project and contact details.2022-11-22Door-KnockingHydro One knocked on the door of a member and respond to questions. Member of the pub about the project and contact details.2022-11-22Door-KnockingHydro One knocked on the door of a member and respond to questions. Member of the pub about the project and contact details.	lic was not home and Hydro On of public to share project detail lic was not home and Hydro On
and respond to questions. Member of the pub about the project and contact details. 2022-11-22 Door-Knocking Hydro One knocked on the door of a member and respond to questions. Member of the pub about the project and contact details. 2022-11-22 Door-Knocking Hydro One knocked on the door of a member and respond to questions. Member of the pub about the project and contact details. 2022-11-22 Door-Knocking Hydro One knocked on the door of a member and respond to questions. Member of the pub about the project and contact details. 2022-11-22 Door-Knocking Hydro One knocked on the door of a member and respond to questions. Member of the pub about the project and contact details.	lic was not home and Hydro On of public to share project details lic was not home and Hydro On
about the project and contact details. 2022-11-22 Door-Knocking Hydro One knocked on the door of a member of the pub about the project and contact details. 2022-11-22 Door-Knocking Hydro One knocked on the door of a member of the pub about the project and contact details. 2022-11-22 Door-Knocking Hydro One knocked on the door of a member of the pub about the project and contact details. 2022-11-22 Door-Knocking Hydro One knocked on the door of a member of the pub about the project and contact details. 2022-11-22 Door-Knocking Hydro One knocked on the door of a member of the pub about the project and contact details. 2022-11-22 Door-Knocking Hydro One knocked on the door of a member of the pub about the project and contact details.	of public to share project details lic was not home and Hydro On
2022-11-22 Door-Knocking Hydro One knocked on the door of a member and respond to questions. Member of the pub about the project and contact details. 2022-11-22 Door-Knocking Hydro One knocked on the door of a member and respond to questions. Member of the pub about the project and contact details. 2022-11-22 Door-Knocking Hydro One knocked on the door of a member and respond to questions. Member of the pub about the project and contact details. 2022-11-22 Door-Knocking Hydro One knocked on the door of a member and respond to questions. Member of the pub about the project and contact details. 2022-11-22 Door-Knocking Hydro One knocked on the door of a member and respond to questions. Member of the pub about the project and contact details.	lic was not home and Hydro On
and respond to questions. Member of the public about the project and contact details. 2022-11-22 Door-Knocking Hydro One knocked on the door of a member of the public about the project and contact details. 2022-11-22 Door-Knocking Hydro One knocked on the door of a member of the public about the project and contact details. 2022-11-22 Door-Knocking Hydro One knocked on the door of a member of the public about the project and contact details. 2022-11-22 Door-Knocking Hydro One knocked on the door of a member of the public about the project and contact details.	lic was not home and Hydro On
about the project and contact details. 2022-11-22 Door-Knocking Hydro One knocked on the door of a member and respond to questions. Member of the pub about the project and contact details. 2022-11-22 Door-Knocking Hydro One knocked on the door of a member and respond to questions. Member of the pub about the project and contact details. 2022-11-22 Door-Knocking Hydro One knocked on the door of a member and respond to questions. Member of the pub about the project and contact details.	
2022-11-22 Door-Knocking Hydro One knocked on the door of a member and respond to questions. Member of the pub about the project and contact details. 2022-11-22 Door-Knocking Hydro One knocked on the door of a member and respond to questions. Member of the pub about the project and contact details.	of public to share project details
2022-11-22 Door-Knocking Hydro One knocked on the door of a member of the public and respond to questions.	
about the project and contact details. 2022-11-22 Door-Knocking Hydro One knocked on the door of a member of a member of the public and respond to questions.	
2022-11-22 Door-Knocking Hydro One knocked on the door of a member and respond to questions. Member of the pub	······································
and respond to questions. Member of the pub	of public to share project detail
2022-11-22 Door-Knocking Hydro One knocked on the door of a member	of public to share project detail
and respond to questions. Member of the pub	
about the project and contact details.	······································
2022-11-22 Door-Knocking Hydro One knocked on the door of a member	of public to share project detail
and respond to questions. Member of the pub	
about the project and contact details.	
2022-11-22 Door-Knocking Hydro One knocked on the door of a member	of public to share project detail
and respond to questions. Member of the pub	
about the project and contact details.	
2022-11-22 Door-Knocking Hydro One knocked on the door of a member	of public to share project detail
and respond to questions. Member of the pub	
about the project and contact details.	
2022-11-22 Door-Knocking Hydro One knocked on the door of a member	of public to share project detail
and respond to questions. Member of the pub	
about the project and contact details.	ie was not nome and rivero on
2022-11-22 Door-Knocking Hydro One knocked on the door of a member	of public to share project detail
and respond to questions. Member of the pub	
about the project and contact details.	ic was not nome and right off
2022-11-22Door-KnockingHydro One knocked on the door of a member	of nublic to share project detail
and respond to questions. Member of the pub	
about the project and contact details.	
2022-11-22 Door-Knocking Hydro One knocked on the door of a member	of public to charo project detail
and respond to questions. Member of the pub	ic was not nome and Hydro On
about the project and contact details.	

ails, including approach to preserve vegetation, One left a letter that included general details

ails, including approach to preserve vegetation, Dne left a letter that included general details

ails, including approach to preserve vegetation, One left a letter that included general details

ails, including approach to preserve vegetation, One left a letter that included general details

ails, including approach to preserve vegetation, One left a letter that included general details

ails, including approach to preserve vegetation, Dne left a letter that included general details

ails, including approach to preserve vegetation, One left a letter that included general details

ails, including approach to preserve vegetation, Dne left a letter that included general details

ails, including approach to preserve vegetation, One left a letter that included general details

ails, including approach to preserve vegetation, Dne left a letter that included general details

ails, including approach to preserve vegetation, One left a letter that included general details

ails, including approach to preserve vegetation, One left a letter that included general details

ails, including approach to preserve vegetation, One left a letter that included general details

ails, including approach to preserve vegetation, Dne left a letter that included general details

nils, including approach to preserve vegetation, One left a letter that included general details

Date	Type of communication	Summary
2022-11-22	Door-Knocking	Hydro One knocked on the door of a member of public to share project detail
		and respond to questions. Member of the public was not home and Hydro On
		about the project and contact details.
2022-11-22	Door-Knocking	Hydro One knocked on the door of a member of public to share project detail
		and respond to questions. Member of the public was not home and Hydro On
		about the project and contact details.
2022-11-22	Door-Knocking	Hydro One knocked on the door of a member of public to share project detail
		and respond to questions. Member of the public was not home and Hydro On
		about the project and contact details.
2022-11-22	Door-Knocking	Hydro One knocked on the door of a member of public to share project detail
		and respond to questions. Member of the public was not home and Hydro On
		about the project and contact details.
2022-11-22	Door-Knocking	Hydro One knocked on the door of a member of public to share project detail
	-	and respond to questions. Member of the public was not home and Hydro On
		about the project and contact details.
2022-11-22	Door-Knocking	Hydro One knocked on the door of a member of public to share project detail
	-	and respond to questions. Member of the public was not home and Hydro On
		about the project and contact details.
2022-11-22	Door-Knocking	Hydro One knocked on the door of a member of public to share project detail
	Ŭ	and respond to questions. Member of the public was not home and Hydro On
		about the project and contact details.
2022-11-22	Door-Knocking	Hydro One knocked on the door of a member of public to share project detail
	č	and respond to questions. Member of the public was not home and Hydro On
		about the project and contact details.
2022-11-22	Door-Knocking	Hydro One knocked on the door of a member of public to share project detail
	C C	and respond to questions. Member of the public was not home and Hydro On
		about the project and contact details.
2022-11-22	Door-Knocking	Hydro One knocked on the door of a member of public to share project detail
	Ŭ	and respond to questions. Member of the public was not home and Hydro On
		about the project and contact details.
2022-11-22	Door-Knocking	Hydro One knocked on the door of a member of public to share project detail
	Ŭ	and respond to questions. Member of the public was not home and Hydro On
		about the project and contact details.
2022-11-22	Door-Knocking	Hydro One knocked on the door of a member of public to share project detail
	C C	and respond to questions. Member of the public was not home and Hydro On
		about the project and contact details.
2022-11-22	Door-Knocking	Hydro One knocked on the door of a member of public to share project detail
		and respond to questions. Member of the public was not home and Hydro On
		about the project and contact details.
2022-11-22	Door-Knocking	Hydro One knocked on the door of a member of public to share project details
		and respond to questions. Member of the public was not home and Hydro On
		about the project and contact details.
2022-11-22	Door-Knocking	Hydro One knocked on the door of a member of public to share project detail.
		and respond to questions. Member of the public was not home and Hydro On
		about the project and contact details.

ails, including approach to preserve vegetation, Dne left a letter that included general details

ails, including approach to preserve vegetation, One left a letter that included general details

ails, including approach to preserve vegetation, Dne left a letter that included general details

ails, including approach to preserve vegetation, One left a letter that included general details

ails, including approach to preserve vegetation, Dne left a letter that included general details

ails, including approach to preserve vegetation, One left a letter that included general details

ails, including approach to preserve vegetation, Dne left a letter that included general details

ails, including approach to preserve vegetation, One left a letter that included general details

ails, including approach to preserve vegetation, Dne left a letter that included general details

ails, including approach to preserve vegetation, One left a letter that included general details

ails, including approach to preserve vegetation, Dne left a letter that included general details

ails, including approach to preserve vegetation, One left a letter that included general details

ails, including approach to preserve vegetation, Dne left a letter that included general details

ails, including approach to preserve vegetation, One left a letter that included general details

ails, including approach to preserve vegetation, Dne left a letter that included general details

Date	Type of communication	Summary
2022-11-22	Door-Knocking	Hydro One knocked on the door of a member of public to share project detail
		and responded to questions. Hydro One also provide them with a letter that i
		contact details.
2022-11-22	Door-Knocking	Hydro One knocked on the door of a member of public to share project detail
		and responded to questions. Hydro One also provide them with a letter that in
		contact details.
2022-11-22	Door-Knocking	Hydro One knocked on the door of a member of public to share project detail
		and responded to questions. Hydro One also provide them with a letter that in
		contact details.
2022-11-22	Door-Knocking	Hydro One knocked on the door of a member of public to share project detail
		and responded to questions. Hydro One also provide them with a letter that in
		contact details.
2022-11-22	Door-Knocking	Hydro One knocked on the door of a member of public to share project detail
		and responded to questions. Hydro One also provide them with a letter that in
		contact details.
2022-11-22	Door-Knocking	Hydro One knocked on the door of a member of public to share project detail
		and responded to questions. Hydro One also provide them with a letter that i
		contact details.
2022-11-22	Door-Knocking	Hydro One knocked on the door of a member of public to share project detail
		and responded to questions. Hydro One also provide them with a letter that in
		contact details.
2022-11-22	Door-Knocking	Hydro One knocked on the door of a member of public to share project detail
		and responded to questions. Hydro One also provide them with a letter that in
		contact details.
2022-11-22	Door-Knocking	Hydro One knocked on the door of a member of public to share project detail
		and responded to questions. Hydro One also provide them with a letter that in
		contact details.
2022-11-22	Door-Knocking	Hydro One knocked on the door of a member of public to share project detail
		and responded to questions. Hydro One also provide them with a letter that in
2222 44 22		contact details.
2022-11-22	Door-Knocking	Hydro One knocked on the door of a member of public to share project detail
		and responded to questions. Hydro One also provide them with a letter that in
2022 44 22	De en Keeshine	contact details.
2022-11-22	Door-Knocking	Hydro One knocked on the door of a member of public to share project detail
		and responded to questions. Hydro One also provide them with a letter that in
2022 11 22	Deer Kneeking	contact details.
2022-11-22	Door-Knocking	Hydro One knocked on the door of a member of public to share project detail
		and responded to questions. Hydro One also provide them with a letter that in
2022-11-22	Door Knocking	contact details.
2022-11-22	Door-Knocking	Hydro One knocked on the door of a member of public to share project detail and responded to questions. Hydro One also provide them with a letter that in
2022-11-22	Door-Knocking	contact details. Hydro One knocked on the door of a member of public to share project detail
2022-11-22	DOUT-KIOCKINg	and responded to questions. Hydro One also provide them with a letter that in
		contact details.

ails, including approach to preserve vegetation, tincluded general details about the project and

ails, including approach to preserve vegetation, tincluded general details about the project and

ails, including approach to preserve vegetation, tincluded general details about the project and

ails, including approach to preserve vegetation, tincluded general details about the project and

ails, including approach to preserve vegetation, t included general details about the project and

ails, including approach to preserve vegetation, t included general details about the project and

ails, including approach to preserve vegetation, tincluded general details about the project and

ails, including approach to preserve vegetation, t included general details about the project and

ails, including approach to preserve vegetation, t included general details about the project and

ails, including approach to preserve vegetation, tincluded general details about the project and

ails, including approach to preserve vegetation, tincluded general details about the project and

ails, including approach to preserve vegetation, tincluded general details about the project and

ails, including approach to preserve vegetation, tincluded general details about the project and

ails, including approach to preserve vegetation, tincluded general details about the project and

ails, including approach to preserve vegetation, t included general details about the project and

Date	Type of communication	Summary
2022-11-22	Door-Knocking	Hydro One knocked on the door of a member of public to share project details
		and responded to questions. Hydro One also provide them with a letter that ir
		contact details.
2022-11-22	Door-Knocking	Hydro One knocked on the door of a member of public to share project details
		and responded to questions. Hydro One also provide them with a letter that ir
		contact details.
2022-11-22	Door-Knocking	Hydro One knocked on the door of a member of public to share project details
		and responded to questions. Hydro One also provide them with a letter that ir
		contact details.
2022-11-22	Meeting	Hydro One met on site with a member of the publics to share project details, i
		respond to questions and listen to feedback. The members of the public reque
		tower and Hydro One committed to look into the tower location.
2022-11-22	Meeting	Hydro One met on site with a member of the public to share project details, ir
		respond to questions and listen to feedback.
2022-11-22	Door-Knocking	Hydro One knocked on the door of a member of public to share project details
		and responded to questions. Hydro One also provide them with a letter that in
		contact details.
2022-11-22	Door-Knocking	Hydro One knocked on the door of a member of public to share project details
		and responded to questions. Hydro One also provide them with a letter that in
		contact details.
2022-11-22	Door-Knocking	Hydro One knocked on the door of a member of public to share project details
		and responded to questions. Hydro One also provide them with a letter that in
		contact details, and scheduled a meeting for a different day.
2022-11-22	Door-Knocking	Hydro One knocked on the door of a member of public to share project details
		and responded to questions regarding construction impacts and Electric and N
		with a letter that included general details about the project and contact detail
2022-11-22	Meeting	Hydro One met on site with a member of the public to share project details, ir
		respond to questions and listen to feedback. The member of the public was in
		impacts, vegetation and Electric and Magnetic Fields (EMF).
2022-11-22	Door-Knocking	Hydro One knocked on the door of a member of public to share project details
		and responded to questions. Hydro One also provide them with a letter that in
		contact details.
2022-11-22	Meeting	Hydro One met on site with a member of the public to share project details, ir
		respond to questions and listen to feedback. The member of the public was sa
2022-11-22	Door-Knocking	Hydro One knocked on the door of a member of public to share project details
		and responded to questions. Hydro One also provide them with a letter that in
		contact details.
2022-11-22	Door-Knocking	Hydro One knocked on the door of a member of public to share project details
		and responded to questions. Hydro One also provide them with a letter that in
		contact details.
2022-11-22	Door-Knocking	Hydro One knocked on the door of a member of public to share project details
		responded to questions including construction impacts, tower design, forestry
		and shared a concern regarding the loss of privacy. Hydro One also provide the
		about the project and contact details, and committed to follow-up with more

ails, including approach to preserve vegetation, t included general details about the project and

ils, including approach to preserve vegetation, included general details about the project and

ills, including approach to preserve vegetation, included general details about the project and

, including approach to preserve vegetation, uested more information on the location of the

including approach to preserve vegetation,

ills, including approach to preserve vegetation, included general details about the project and

nils, including approach to preserve vegetation, included general details about the project and

ils, including approach to preserve vegetation, included general details about the project and

ails, including approach to preserve vegetation, d Magnetic Fields. Hydro One also provide them cails.

including approach to preserve vegetation, interested in learning about construction

ills, including approach to preserve vegetation, included general details about the project and

including approach to preserve vegetation, satisfied with the information they had received.

ills, including approach to preserve vegetation, included general details about the project and

ils, including approach to preserve vegetation, included general details about the project and

ails, including approach to preserve vegetation, try work, and Electric and Magnetic Fields (EMF), them with a letter that included general details re details about safety in the corridor.

Date	Type of communication	Summary
2022-11-22	Door-Knocking	Hydro One knocked on the door of a member of public to share feedback and
		wanted more information on construction impacts, tower design, and Electric
		vegetation, forestry work and shared a concern regarding the loss of privacy.
		included general details about the project and contact details, and committee
		the corridor.
2022-11-22	Meeting	Hydro One met on site with a member of the public to share project details, in
	Ğ	respond to questions and listen to feedback. Discussions focused on impact o
2022-11-23	Phone	A member of the public called Hydro One and left a voice message regarding
2022-11-23	Phone	Hydro One called a member of the public to provide details on construction in
2022-11-23	Phone	Hydro One called a member of the public and left a voicemail to confirm a site
		details.
2022-11-23	Phone	Hydro One returned a phone call to a member of the public and left a voicema
		door knocking.
2022-11-23	Email	A member of the public emailed Hydro One regarding construction impact of
2022-11-25	Meeting	Hydro One met on site with a member of the public to share project details, in
		respond to questions and listen to feedback.
2022-11-25	Door-Knocking	Hydro One knocked on the door of a member of public to share project detail
		and responded to questions. Hydro One also provide them with a letter that i contact details.
2022-11-25	Door-Knocking	Hydro One knocked on the door of a member of public to share project detail
		and responded to questions. Hydro One also provide them with a letter that i
		contact details.
2022-11-25	Door-Knocking	Hydro One knocked on the door of a member of public to share project detail
		Hydro One also provide them with a letter that included general details about
2022-11-25	Door-Knocking	Hydro One knocked on the door of a member of public to share project detail
		and responded to questions. Hydro One also provide them with a letter that i
		contact details.
2022-11-25	Door-Knocking	Hydro One knocked on the door of a member of public to share project detail
	C C	responded to questions and listened to feedback regarding construction impa
		that included general details about the project and contact details.
2022-11-25	Door-Knocking	Hydro One knocked on the door of a member of public to share project detail
		and respond to questions. Member of the public was not home and Hydro On
		about the project and contact details.
2022-11-25	Door-Knocking	Hydro One knocked on the door of a member of public to share project detail
	C C	and respond to questions. Member of the public was not home and Hydro On
		about the project and contact details.
2022-11-25	Door-Knocking	Hydro One knocked on the door of a member of public to share project detail
	Ŭ	and respond to questions. Member of the public was not home and Hydro On
		about the project and contact details.
2022-11-25	Door-Knocking	Hydro One knocked on the door of a member of public to share project detail
		and respond to questions. Member of the public was not home and Hydro On
		about the project and contact details.

nd answer questions. The member of the public tric and Magnetic Fields (EMF), preserving y. Hydro One also provide them with a letter that ed to follow-up with more details about safety in

, including approach to preserve vegetation, of new tower.

g the Etobicoke Greenway project.

impacts, timing and re-imagining the corridor.

ite meeting on November 25 to review project

mail in response to the letter provided during

of tower base.

including approach to preserve vegetation,

ails, including approach to preserve vegetation, tincluded general details about the project and

ails, including approach to preserve vegetation, tincluded general details about the project and

ails, including approach to preserve vegetation. but the project and contact details.

ails, including approach to preserve vegetation, t included general details about the project and

ails, including approach to preserve vegetation, pacts. Hydro One also provide them with a letter

ails, including approach to preserve vegetation, One left a letter that included general details

ails, including approach to preserve vegetation, One left a letter that included general details

ails, including approach to preserve vegetation, One left a letter that included general details

ails, including approach to preserve vegetation, One left a letter that included general details

Date	Type of communication	Summary
2022-11-25	Door-Knocking	Hydro One knocked on the door of a member of public to share project details
		and respond to questions. Member of the public was not home and Hydro On
		about the project and contact details.
2022-11-25	Door-Knocking	Hydro One knocked on the door of a member of public to share project details
		and respond to questions. Member of the public was not home and Hydro On
		about the project and contact details.
2022-11-25	Door-Knocking	Hydro One knocked on the door of a member of public to share project details
		and respond to questions. Member of the public was not home and Hydro On
		about the project and contact details.
2022-11-25	Door-Knocking	Hydro One knocked on the door of a member of public to share project details
		and respond to questions. Member of the public was not home and Hydro On
		about the project and contact details.
2022-11-30	Email	Hydro One emailed a member of the public regarding mitigation measures for
2022-11-30	Email	A member of the public emailed Hydro One regarding mitigation measures for
2022-11-30	Email	Hydro One emailed a member of the public to thank them for sharing details r
		Hydro One stated that they anticipate no vibration and ground disturbance wi
2022-11-30	Email	A member of the public emailed Hydro One to thank them for their response
2022-11-30	Email	Hydro One emailed a member of the public regarding mitigation measures for
2022-12-01	Email	Hydro One emailed members of the public a summary of the completed mode
		Corridor to show that the Electric and Magnetic Fields produced, will be within
2022-12-09	Email	Hydro One emailed a member of the public as a follow-up to a site meeting. H
		regarding project details, materials shared to date and modeling of Electric an
2022-12-09	Email	Hydro One emailed a member of the public to thank them for speaking with the speakin
		project. Hydro One provided additional information related to health and safe
2022-12-09	Email	Hydro One emailed a member of the public as a follow-up to a site meeting. H
		regarding project details, materials shared to date and modeling of Electric an
2022-12-11	Email	A member of the public emailed Hydro One to express their disappointment a
		previous email and requested a response timeline.
2022-12-12	Email	Hydro One emailed a member of the public as a follow-up the November Ope
		information regarding project details, materials shared to date and modeling of
2022-12-12	Email	Hydro One emailed a member of the public as a follow-up the November Ope
		information regarding project details, materials shared to date and modeling of
2022-12-12	Email	Hydro One emailed a member of the public as a follow-up the November Ope
		information regarding project details, materials shared to date and modeling of
2022-12-14	Phone	Hydro One called a member of the public regarding the construction work for
2022-12-14	Email	Hydro One emailed a member of the public as a follow-up to the November O unaddressed questions.
2022-12-15	Email	A member of the public emailed Hydro One to inform them they had tried pho
		had received. They stated that they do not want to engage back and forth to s
		questions were not important.

ails, including approach to preserve vegetation, One left a letter that included general details

ails, including approach to preserve vegetation, Dne left a letter that included general details

ails, including approach to preserve vegetation, Dne left a letter that included general details

ails, including approach to preserve vegetation, One left a letter that included general details

for flooding.

for flooding.

Is regarding their pool and construction concerns. will occur beyond the footprint of the new tower.

e to their prior email.

for flooding.

odeling of the fields along the Etobicoke Greenway hin the safe levels.

. Hydro One provided additional information and Magnetic Fields (EMF).

n the team regarding the Etobicoke Greenway afety and Electromagnetic Fields (EMF).

. Hydro One provided additional information and Magnetic Fields (EMF).

as they have not received a response to their

pen Houses. Hydro One provided additional of Electric and Magnetic Fields (EMF).

ben Houses. Hydro One provided additional g of Electric and Magnetic Fields (EMF).

pen Houses. Hydro One provided additional g of Electric and Magnetic Fields (EMF).

or the Project.

Open House to further understand their

honing the number in the previous email they o set up a phone call and noted that their

Date	Type of communication	Summary
2022-12-15	Email	Hydro One emailed a member of the public to thank them for providing feedba
		letter on behalf of Hydro One's Chief Executive Officer (CEO) that discussed me
		vegetation preservation.
2023-02-02	Email	A member of the public emailed Hydro One to inform them that the Bloor Bike
		about extending that bikeway to Six Points. The member of the public encoura
		Bikeway group about extending that trail by 300m to reach Auckland Road to j
		Greenway trail.
2023-02-07	Phone	A member of the public called Hydro One and left a voice message requesting
		Greenway project.
2023-02-07	Email	Hydro One emailed a member of the public to follow up and share a summary
		the Etobicoke Greenway Corridor. Hydro One noted that the modeling was cor
		the line is energized the fields produced will remain very well below the safe le
2023-02-08	Email	Hydro One emailed a member of the public to thank them for sharing details a
2023-02-09	Phone	Hydro One called a member of the public to follow-up on their questions regar
		message was left.
2023-02-16	Phone	Hydro One called a member of the public to provide additional details regardin
		project.
2023-02-16	Phone	Hydro One reached out by phone to respond to questions regarding the Etobic
		message.
2023-02-16	Phone	Hydro One called a resident to share project details, and respond to any questi
2023-02-16	Email	Hydro One emailed a member of the public to schedule a phone call.

dback. Hydro One provided them with a response measures that will be used for tree and

ikeway group is meeting with their community uraged Hydro One to speak with the Bloor o join the Bloor St Bikeway to the Etobicoke

ng to speak with staff about the Etobicoke

ry of the completed modeling of the fields along completed by a third party confirmed that once e levels.

s about an upcoming meeting.

garding the Etobicoke Greenway project. A voice

ding the construction of the Etobicoke Greenway

bicoke Greenway project. Hydro One left a voice

estions. Hydro One left a voice message.

Appendix D1 Archeological Stage 1 Report



STAGE 1 ARCHAEOLOGICAL ASSESSMENT HONI RICHVIEW TS TO MANBY TS TRANSMISSION REINFORCEMENT (FORMER TOWNSHIP OF ETOBICOKE, COUNTY OF YORK) CITY OF TORONTO, ONTARIO

DRAFT REPORT

Prepared for:

Hydro One Networks Inc. 483 Bay Street, South Tower Toronto, ON M5G 2P5

Archaeological Licence #P1066 (Lytle) Ministry of Heritage, Sport, Tourism and Culture Industries PIF# P1066-0137-2020 ASI File: 20EA-093

7 October 2020



Stage 1 Archaeological Assessment HONI Richview TS to Manby TS Transmission Reinforcement (Former Township of Etobicoke, County of York) City of Toronto, Ontario

EXECUTIVE SUMMARY

ASI was contracted by Hydro One Networks Inc. to conduct a Stage 1 Archaeological Assessment (Background Research and Property Inspection) as part of the Richview TS to Manby TS Transmission Reinforcement Project in the City of Toronto. This project involves the length of the transmission corridor, approximately 6.5 km, between Richview TS and Manby TS as well as the entire width of the transmission line corridor (including two existing double-circuit 230 kV transmission lines.

The Stage 1 background study determined that two previously registered archaeological sites are located within one kilometre of the Study Area. The property inspection determined that parts of the Study Area exhibits archaeological potential and will require Stage 2 assessment.

In light of these results, the following recommendations are made:

- 1. The Study Area exhibits archaeological potential. These lands require Stage 2 archaeological assessment by test pit survey at five metre intervals, if impacted by project designs, prior to any proposed construction activities;
- 2. The remainder of the Study Area does not retain archaeological potential on account of deep and extensive land disturbance, low and wet conditions, slopes in excess of 20 degrees or having been previously assessed. These lands do not require further archaeological assessment; and,
- 3. Should the proposed work extend beyond the current Study Area, further Stage 1 archaeological assessment should be conducted to determine the archaeological potential of the surrounding lands.



PROJECT PERSONNEL

Senior Project Manager:	Lisa Merritt, MSc. (PO94) <i>Partner Director Environmental Assessment Division</i>
Project Coordinator:	Hannah Brouwers, BA (Hon) Archaeologist Project Administrator Environmental Assessment Division
	Katrina Thach, Hon. BA (R1225) Archaeologist Project Coordinator Environmental Assessment Division
Project Director (Licensee):	Jessica Lytle, MSc (P1066) Associate Archaeologist Project Manager Environmental Assessment Division
Project Manager:	Eliza Brandy, MA (R1109) Associate Archaeologist / Project Manager Environmental Assessment Division
Field Director:	Eliza Brandy
Report Preparation:	Eliza Brandy
	Danielle Bella, BA (Hon) Archaeologist / Technical Writer Environmental Assessment Division
Graphics:	Andrew Clish, BES (PO46) Senior Archaeologist Senior Field Director, Laboratory & Fieldwork Services Operations Division
	Eric Bongelli, MA Archaeologist Geomatics Specialist Operations Division
Report Reviewer:	Lisa Merritt



TABLE OF CONTENTS

EXECUTIVE SUMMARYi
PROJECT PERSONNELii
TABLE OF CONTENTSiii
1.0 PROJECT CONTEXT1
1.1 Development Context
1.2 Historical Context1
<i>1.2.1 Indigenous Land Use and Settlement</i> 1
<i>1.2.2 Euro-Canadian Land Use: Township Survey and Settlement</i> 6
<i>1.2.3 Historical Map Review</i> 8
1.2.4 Twentieth-Century Mapping Review
1.3 Archaeological Context
<i>1.3.1 Current Land Use and Field Conditions</i>
<i>1.3.2 Geography</i> 10
1.3.3 Previous Archaeological Research11
2.0 FIELD METHODS: PROPERTY INSPECTION
3.0 ANALYSIS AND CONCLUSIONS14
3.1 Analysis of Archaeological Potential14
3.2 Conclusions15
4.0 RECOMMENDATIONS16
5.0 ADVICE ON COMPLIANCE WITH LEGISLATION17
6.0 REFERENCES CITED18
7.0 MAPS
8.0 IMAGES 43
9.0 APPENDIX A: HISTORICAL IMAGERY 50

LIST OF TABLES

LIST OF FIGURES

Figure 1: HONI Richview TS to Manby TS Transmission Reinforcement Study Area	27
Figure 2: Study Area (Approximate Location) Overlaid on the 1860 Etobicoke Township Maps	28
Figure 3: Study Area (Approximate Location) Overlaid on the 1878 Etobicoke Township Map	29
Figure 4: Study Area (Approximate Location) Overlaid on the 1918 National Topographic System Brampton	
Sheet	30
Figure 5: Study Area (Approximate Location) Overlaid on the 1954 aerial photography	31
Figure 6: Study Area (Approximate Location) Overlaid on the 1994 National Topographic System Brampton	
Sheet	32
Figure 7: Study Area - Surficial Geology	33
Figure 8: Study Area - Soil Drainage	
Figure 9: HONI Richview TS to Manby TS Study Area - Results of the Stage 1 (Key Map)	35
Figure 10: HONI Richview TS to Manby TS Study Area - Results of the Stage 1 (Sheet 1)	36
Figure 11:HONI Richview TS to Manby TS Study Area - Results of the Stage 1 (Sheet 2)	37
Figure 12: HONI Richview TS to Manby TS Study Area - Results of the Stage 1 (Sheet 3)	38
Figure 13: HONI Richview TS to Manby TS Study Area - Results of the Stage 1 (Sheet 4)	39
Figure 14: HONI Richview TS to Manby TS Study Area - Results of the Stage 1 (Sheet 5)	40
Figure 15: HONI Richview TS to Manby TS Study Area - Results of the Stage 1 (Sheet 6)	41



Figure 16: HONI Richview TS to Man	oy TS Study Area - Res	ults of the Stage 1 (Sheet 7)	
------------------------------------	------------------------	-------------------------------	--

LIST OF PLATES

Plate 1: Richview TS; Area is disturbed, no potential	43
Plate 2: Richview TS; Area is disturbed, no potential	43
Plate 3: View from Longbourne Drive; Grassed area requires Stage 2 test pit survey	44
Plate 4: View from Willowridge Road; Grassed area requires Stage 2 test pit survey	44
Plate 5: View from Martin Grove Road; Area requires Stage 2 test pit survey	
Plate 6: View from Princess Margaret Boulevard; Area requires Stage 2 test pit survey	45
Plate 7: View from Rathburn Road; Grassed area requires Stage 2 test pit survey	46
Plate 8: View from trail; Area preceding and following slope requires Stage 2 test pit survey	46
Plate 9: View from trail; Area is sloped, no potential	47
Plate 10: View from trail showing creek; low and wet, no potential	
Plate 11: View from Burnhamthrope Road; Area requires Stage 2 test pit survey	48
Plate 12: View from Bloor Street West; Grassed area requires Stage 2 test pit survey. ROW is disturbed, no	
potential	48
Plate 13: View from Dundas Street West; Area is disturbed, no potential	49
Plate 14: View from Kipling Avenue; Area is disturbed, no potential	49



1.0 PROJECT CONTEXT

Archaeological Services Inc. (ASI) was contracted by Hydro One Networks Inc. to conduct a Stage 1 Archaeological Assessment (Background Research and Property Inspection) as part of the Richview Transformer Station (TS) to Manby TS Transmission Reinforcement Project in the City of Toronto (Figure 1). This project involves the length of the transmission corridor, approximately 6.5 km, between Richview TS and Manby TS as well as the entire width of the transmission line corridor (including two existing double-circuit 230 kV transmission lines.

Hydro One is proposing to upgrade the existing idle double-circuit 115 kV transmission line to a new double-circuit 230 kV transmission line, as well as some work that will be done at Richview TS and Manby TS. The Project will take place primarily within the existing transmission line corridor between Richview TS and Manby TS, which also contains two existing double-circuit 230 kV transmission lines in addition to the idle 115 kV line that is proposed to be upgraded.

All activities carried out during this assessment were completed in accordance with the *Ontario Heritage Act* (1990, as amended in 2018) and the 2011 *Standards and Guidelines for Consultant Archaeologists* (S & G), administered by the Ministry of Heritage, Sport, Tourism and Culture Industries (MHSTCI 2011), formerly the Ministry of Tourism, Culture and Sport.

1.1 Development Context

All work has been undertaken as required by the *Environmental Assessment Act*, RSO (Ministry of the Environment 1990 as amended 2010) and regulations made under the Act, and are therefore subject to all associated legislation. This project is being conducted in accordance with the Class Environmental Assessment for Minor Transmission Facilities (Hydro One 2016).

The *Master Plan of Archaeological Resources of the City of Toronto (Interim Report)* (ASI et al. 2007) was also consulted.

Authorization to carry out the activities necessary for the completion of the Stage 1 archaeological assessment was granted by Hydro One Networks Inc on May 22, 2020.

1.2 Historical Context

The purpose of this section, according to the S & G, Section 7.5.7, Standard 1, is to describe the past and present land use and the settlement history and any other relevant historical information pertaining to the Study Area. A summary is first presented of the current understanding of the Indigenous land use of the Study Area. This is then followed by a review of the historical Euro-Canadian settlement history.

1.2.1 Indigenous Land Use and Settlement

Southern Ontario has been occupied by human populations since the retreat of the Laurentide glacier approximately 13,000 years before present (BP) (Ferris 2013). Populations at this time would have been highly mobile, inhabiting a boreal-parkland similar to the modern sub-arctic. By approximately 10,000



BP, the environment had progressively warmed (Edwards and Fritz 1988) and populations now occupied less extensive territories (Ellis and Deller 1990).

Between approximately 10,000-5,500 BP, the Great Lakes basins experienced low-water levels, and many sites which would have been located on those former shorelines are now submerged. This period produces the earliest evidence of heavy wood working tools, an indication of greater investment of labour in felling trees for fuel, to build shelter, and watercraft production. These activities suggest prolonged seasonal residency at occupation sites. Polished stone and native copper implements were being produced by approximately 8,000 BP; the latter was acquired from the north shore of Lake Superior, evidence of extensive exchange networks throughout the Great Lakes region. The earliest evidence for cemeteries dates to approximately 4,500-3,000 BP and is indicative of increased social organization, investment of labour into social infrastructure, and the establishment of socially prescribed territories (Ellis et al. 1990; Ellis et al. 2009; Brown 1995:13).

Between 3,000-2,500 BP, populations continued to practice residential mobility and to harvest seasonally available resources, including spawning fish. The Woodland period begins around 2,500 BP and exchange and interaction networks broaden at this time (Spence et al. 1990:136, 138) and by approximately 2,000 BP, evidence exists for small community camps, focusing on the seasonal harvesting of resources (Spence et al. 1990:155, 164). By 1,500 BP there is macro botanical evidence for maize in southern Ontario, and it is thought that maize only supplemented people's diet. There is earlier phytolithic evidence for maize in central New York State by 2,300 BP - it is likely that once similar analyses are conducted on Ontario ceramic vessels of the same period, the same evidence will be found (Birch and Williamson 2013:13–15). As is evident in detailed Anishinaabek ethnographies, winter was a period during which some families would depart from the larger group as it was easier to sustain smaller populations (Rogers 1962). It is generally understood that these populations were Algonquian-speakers during these millennia of settlement and land use.

From the beginning of the Late Woodland period at approximately 1,000 BP, lifeways became more similar to that described in early historical documents. Between approximately 1000-1300 Common Era (CE), the communal site is replaced by the village focused on horticulture. Seasonal disintegration of the community for the exploitation of a wider territory and more varied resource base was still practised (Williamson 1990:317). By 1300-1450 CE, this episodic community disintegration was no longer practised and populations now communally occupied sites throughout the year (Dodd et al. 1990:343). From 1450-1649 CE this process continued with the coalescence of these small villages into larger communities (Birch and Williamson 2013). Through this process, the socio-political organization of the First Nations, as described historically by the French and English explorers who first visited southern Ontario, was developed. By 1600 CE, the communities within Simcoe County had formed the Confederation of Nations encountered by the first European explorers and missionaries. In the 1640s, the traditional enmity between the Haudenosaunee¹ and the Huron-Wendat (and their Algonquian allies such as the Nippissing and Odawa) led to the dispersal of the Huron-Wendat.

Ojibwa were first encountered by Samuel de Champlain in 1615 along the eastern shores of Georgian Bay. While he probably met Odawa, Etienne Brule later encountered other groups and by 1641, Jesuits had journeyed to Sault Sainte Marie (Thwaites 1896:11:279) and opened the Mission of Saint Peter in 1648 for the occupants of Manitoulin Island and the northeast shore of Lake Huron. The Jesuits reported

¹ The Haudenosaunee are also known as the New York Iroquois or Five Nations Iroquois and after 1722 Six Nations Iroquois. They were a confederation of five distinct but related Iroquoian–speaking groups – the Seneca, Onondaga, Cayuga, Oneida, and Mohawk. Each lived in individual territories in what is now known as the Finger Lakes district of Upper New York. In 1722 the Tuscarora joined the confederacy.



that these Algonquian peoples lived "solely by hunting and fishing and roam as far as the "Northern sea" to trade for "Furs and Beavers, which are found there in abundance" (Thwaites 1901, 33:67), and "all of these Tribes are nomads, and have no fixed residence, except at certain seasons of the year, when fish are plentiful, and this compels them to remain on the spot" (Thwaites 1896-1901: 33:153). The locations of both Iroquoian and Algonquian groups at the time of first contact are well-documented. The Nipissing lived near Lake Nipissing, which was on the historic route between Quebec and the Huron-Wendat country; some wintered with the Huron-Wendat (Thwaites 1896-1901: 14:7; 18: 229; 21:239; 23:227; 33:153). Other Algonquian-speaking groups who wintered with the Huron-Wendat included the Algonquin led by Captain Yroquet in 1615-16 (Biggar 1971:3:94); the Tontthrataronons (an Algonquin tribe), about fifteen cabins of which were wintering near the mission of Saint Jean Baptiste to the Arendaehronons in the Relation of 1640-41 (Thwaites 1896-1901: 21: 247); some Island Algonquins noted in the Relation of 1643-44 (Thwaites 1896-1901: 26:301); and a village of the Atontrataronnon Algonquins, who abandoned their country on the shores of the St. Lawrence because of attacks from the Haudenosaunee to live in safety near the village of Saint Jean Baptiste as noted in the Relation of 1643-44 (Thwaites 1896-1901: 26:301); and a village of the Relation of 1643-44 (Thwaites 1896-1901: 26:301); and a village of the Relation of 1643-44 (Thwaites 1896-1901: 26:301); and a village of the Relation of 1643-44 (Thwaites 1896-1901: 26:301); and a village of the Relation of 1643-44 (Thwaites 1896-1901: 26:301); and a village of the Relation of 1643-44 (Thwaites 1896-1901: 26:301); and a village of the Relation of 1643-44 (Thwaites 1896-1901: 26:301); and a village of the Relation of 1643-44 (Thwaites 1896-1901: 26:301); and a village of the Relation of 1643-44 (Thwaites 1896-1901: 27:37).

Shortly after dispersal of the Huron-Wendat, the Haudenosaunee established a series of settlements at strategic locations along the trade routes inland from the north shore of Lake Ontario. From east to west, these villages consisted of Ganneious, on Napanee Bay, an arm of the Bay of Quinte; Quinte, near the isthmus of the Quinte Peninsula; Ganaraske, at the mouth of the Ganaraska River; Quintio, at the mouth of the Trent River on the north shore of Rice Lake; Ganatsekwyagon (or Ganestiquiagon), near the mouth of the Rouge River; Teyaiagon, near the mouth of the Humber River; and Quinaouatoua, on the portage between the western end of Lake Ontario and the Grand River (Konrad 1981:135). Their locations near the mouths of the Humber and Rouge Rivers, two branches of the Toronto Carrying Place, strategically linked these settlements with the upper Great Lakes through Lake Simcoe. The inhabitants of these villages were agriculturalists, growing maize, pumpkins and squash, but their central roles were that of portage starting points and trading centres for Iroquois travel to the upper Great Lakes for the annual beaver hunt (Konrad 1974; Williamson et al. 2008:50–52). Ganatsekwyagon, Teyaiagon, and Quinaouatoua were primarily Seneca; Ganaraske, Quinte and Quintio were likely Cayuga, and Ganneious was Oneida, but judging from accounts of Teyaiagon, all of the villages might have contained peoples from a number of the Iroquois constituencies (ASI 2013).

E.S. Roger's chapter "Southeastern Ojibwa" in the *Smithsonian Handbook of Northamerican Indians, Northeast Volume* was constructed using both Anishinaabeg oral tradition and the European documentary record. The history of Anishinaabeg movement from along the north shore of Lake Huron and their military actions against the Haudenosaunee is based almost entirely on Anishinaabeg oral tradition provided by elders such as Kahgegagahbowh (George Copway) and Robert Paudash.

Kahgegagahbowh was born among the Mississauga in 1818 and followed a traditional lifestyle until his family converted to Christianity. He became a Methodist missionary in Canada and the US, including to the Saugeen Mission for a period, and later a popular author and lecturer (MacLeod 1992:197; Smith 2000). Rogers notes that this movement included those populations that were later known as the Chippewa, Ojibwa, Mississauga, and Saulteaux or "Southeastern Ojibwa" groups. He also noted linguistic differences between those groups split between Central Ojibwa-Odawa, spoken primarily by the Odawas of Manitoulin Island and Michigan and some Ojibwas (or Chippewas) of the Lower Peninsula of Michigan and that part of southwestern Ontario lying west of a north-south line drawn through the base of the Bruce peninsula east of which is spoken the second major dialect, spoken by Ojibwa (or Chippewa) and Mississauga. There is also sub-dialectical variation within each major dialect, and some groups and individuals whose speech is fundamentally of one type use forms characteristic of the other.



According to Kahgegagahbowh, the objectives of campaigns against the Haudenosaunee were to create a safe trade route between the French and the Ojibway, to regain the land abandoned by the Huron-Wendat and "drive the Iroquois wholly from the peninsula." Kahgegagahbowh describes more than 700 canoes meeting near Sault Ste Marie and splitting into three parties for a three-pronged attack via the Ottawa River, Lake Simcoe and along the Trent River, and the St. Clair River, and all of which had fierce engagements with the Haudenosaunee. While various editions of Kahgegagahbowh's book have these battles occurring in the mid-seventeenth century, common to all is a statement that the battles occurred around 40 years after the dispersal of the Huron-Wendat (Copway 1850:88; Copway 1851:91; Copway 1858:91). Various scholars agree with this timeline ranging from 1687, in conjunction with Denonville's attack on Seneca villages (Johnson 1986:48; Schmalz 1991:21–22) to around the mid- to late-1690s leading up to the Great Peace of 1701 (Schmalz 1977:7; Bowman 1975:20; Smith 1975:215; Tanner 1987:33; Von Gernet 2002:7–8).

Robert Paudash's 1904 account of Mississauga origins is like that of Kahgegagahbowh's and relies on oral history. It came from Paudash's father, who died at the age of 75 in 1893 and was the last hereditary chief of the Mississauga at Rice Lake. His account in turn came from his father Cheneebeesh, who died in 1869 at the age of 104 and was the last sachem or Head Chief of all the Mississaugas. He also relates a story of origin on the north shore of Lake Huron near the river that gave them their name having been founded by a party of Shawnee (Paudash 1905:7–8) and later, after the dispersal of the Huron-Wendat, carrying out coordinated attacks against the Haudenosaunee. Francis Assikinack (1858:308–309) provides similar details on battles with the Haudenosaunee. Francis Assikinack (b. 1824) was an Ojibwa of Manitoulin Island. He enrolled at Upper Canada College when he was 16 and after graduation, worked for the Indian Department as an interpreter, clerk, and teacher.

During the 1690s, the Anishinaabeg replaced, it appears by force, the Haudenosaunee who had settled after 1650 along the north shores of Lake Ontario. By the first decade of the eighteenth century, the Michi Saagiig had settled at the mouth of the Humber, near Fort Frontenac at the east end of Lake Ontario and the Niagara region and within decades were well re-established in the region. In 1736, the French estimated there were 60 men at Lake Saint Clair and 150 among small settlements at Quinte, the head of Lake Ontario, the Humber River, and Matchedash (Rogers 1978:761).

Peace was achieved between the Haudenosaunee and the Anishinaabeg Nations in August of 1701 when representatives of more than twenty Anishinaabeg Nations assembled in Montreal to participate in peace negotiations (Johnston 2004:10). During these negotiations captives were exchanged and the Iroquois and Anishinaabeg agreed to live together in peace. Peace between these nations was confirmed again at council held at Lake Superior when the Iroquois delivered a wampum belt to the Anishinaabeg Nations.

In 1763, following the fall of Quebec, New France was transferred to British control at the Treaty of Paris. The British government began to pursue major land purchases throughout Ontario in the early nineteenth century, and entered into negotiations with various Nations for additional tracts of land as the need arose to facilitate European settlement.

From the beginning of the eighteenth century to the assertion of British sovereignty in 1763, there is no interruption to Anishinaabeg control and use of southern Ontario. While hunting in the territory was shared, and subject to the permission of the various nations for access to their lands, its occupation was by Anishinaabeg until the assertion of British sovereignty, the British thereafter negotiating treaties with them. Eventually, with British sovereignty, tribal designations changed (Smith 1975:221–222; Surtees 1985:20–21). The word "Saulteux," for example, was gradually substituted by "Chippewa" while the north shore of Lake Ontario groups became known as "Mississauga," although some observers, like John



Page 5

Graves Simcoe, described them as a branch of the "Chippewa" and the two terms were often used as synonyms. The nineteenth-century Mississauga also called themselves "Ojibwa," especially when addressing an English-speaking audience (Jones 1861:31).

According to Rogers (1978), by the twentieth century, the Department of Indian Affairs had divided the "Anishinaubag" into three different tribes, despite the fact that by the early eighteenth century, this large Algonquian-speaking group, who shared the same cultural background, "stretched over a thousand miles from the St. Lawrence River to the Lake of the Woods." With British land purchases and treaties, the communities at Beausoleil Island, Cape Croker, Christian Island, Georgina and Snake Islands, Rama, Sarnia, Saugeen, the Thames, and Walpole, became known as "Chippewa" while the communities at Alderville, New Credit, Mud Lake, Rice Lake, and Scugog, became known as "Mississauga." The northern groups on Lakes Huron and Superior, who signed the Robinson Treaty in 1850, appeared and remained as "Ojibbewas" in historical documents.

In 1805, the Mississaugas were granted one mile (approximately 1.6 km) on either side of the Credit River, Twelve Mile Creek and Sixteen Mile Creek. In 1818, the majority of the Mississauga Tract was acquired by the Crown excluding the lands tracts flanking the Credit River, Twelve Mile Creek and Sixteen Mile Creek. In 1820, the remainder of Mississauga land was surrendered except approximately 81 hectares (ha) along the Credit River (Heritage Mississauga 2012:18). In 1825-26 the Credit Indian Village was established as an agricultural community and Methodist mission near present day Port Credit (Heritage Mississauga 2019; Mississaugas of the Credit First Nation 2014). By 1840 the village was under significant pressure from Euro-Canadian settlement that plans begun to relocate the settlement. In 1847 the Credit Mississaugas were made a land offer by the Six Nations Council to relocate at the Grand River. In 1847, 266 Mississaugas settled at New Credit, approximately 23 km southwest of Brantford. In 1848 a mission of the Methodist Church was established there by Rev. William Ryerson (Woodland Indian Cultural Education Centre 1985). Although the majority of the former Mississaugé Tract had been surrendered from the Mississauga by 1856 (Gould 1981), this does not exclude the likelihood that the Mississauga continued to utilise the landscape at large during travel (Ambrose 1982) and for resource extraction.

The Study Area crosses the Mimico Creek, whose name is derived from the Algonquian word *Omimeca* which means "resting place of wild pigeons;" the mouth of Mimico Creek served as a migratory stopover for the now extinct Passenger Pigeon (TRCA 2013a). The implications of the Mimico Creek watershed as a distinctive corridor for the Passenger Pigeon migration may have lent to its significance to Indigenous groups using this territory.

The Study Area is within Treaty 13. In the 1787, representatives of the Crown met with members of the Mississaugas at the Bay of Quinte to negotiate the sale of lands along the shore of Lake Ontario near the settlement of York, the seat of the colonial government. Due to disputes over the boundaries, a new agreement was signed and the Toronto Purchase Treaty 13 was signed on August 1, 1805, in which the Mississaugas ceded to the Crown 250,830 acres of land. Both the 1787 Purchase and its 1805 Indenture are known as Treaty 13. The Mississaugas claimed that the Toronto Islands and other lands were not part of the purchase, and a land claim settlement was reached for these areas in 2010 (Mississaugas of the Credit First Nation 2017; Mississauga of the New Credit First Nation 2001).



1.2.2 Euro-Canadian Land Use: Township Survey and Settlement

Historically, the Study Area is located in the Former Township of Etobicoke, County of York in the following lots and concessions:

- Concession Humber Fronting (HF) I, Lots 12-17
- Concession Humber Fronting (HF) II, Lots 16-20
- Concession Northern Division Fronting the Lake (NDFL) I, Lot 16
- Concession Northern Division Fronting the Lake (NDFL) II, Lot 16
- Concession Fronting the Lake (FTL) V, Lot 6
- Meridian Concession (MC) I, Lots 13-14

The S & G stipulates that areas of early Euro-Canadian settlement (pioneer homesteads, isolated cabins, farmstead complexes), early wharf or dock complexes, pioneer churches, and early cemeteries are considered to have archaeological potential. Early historical transportation routes (trails, passes, roads, railways, portage routes), properties listed on a municipal register or designated under the *Ontario Heritage Act* or a federal, provincial, or municipal historic landmark or site are also considered to have archaeological potential.

For the Euro-Canadian period, the majority of early nineteenth century farmsteads (i.e., those that are arguably the most potentially significant resources and whose locations are rarely recorded on nineteenth century maps) are likely to be located in proximity to water. The development of the network of concession roads and railroads through the course of the nineteenth century frequently influenced the siting of farmsteads and businesses. Accordingly, undisturbed lands within 100 m of an early settlement road are also considered to have potential for the presence of Euro-Canadian archaeological sites.

The first Europeans to arrive in the area were transient merchants and traders from France and England, who followed Indigenous pathways and set up trading posts at strategic locations along the well-traveled river routes. All of these occupations occurred at sites that afforded both natural landfalls and convenient access, by means of the various waterways and overland trails, into the hinterlands. Early transportation routes followed existing Indigenous trails, both along the lakeshore and adjacent to various creeks and rivers (ASI 2006).

City of Toronto

The etymology of 'Toronto' is most likely related to the Toronto passages (ASI et al. 2007). It is thought to be derived from the Mohawk word *tkaronto* which means "where there are trees standing in the water" or from the Huron-Wendat word *toronton* meaning "place of meetings"/"place of plenty." Late seventeenth and early eighteenth century French sources refer to Lake Simcoe as *Lac Taronto*, which is thought to be on account of the fish weir at the Narrows between Lake Simcoe and Lake Couchiching (NRCAN 2007). By 1670, Lake Simcoe is also found labeled on a number of early French maps as Lac de Taronto and in 1686, the Humber carrying place was known as the Passage de Taronto. In turn, that river became known as Riviere Taronto. On the other hand, Nicolas Perrot, a 17th century explorer, interpreter, and fur-trader, used Toronto in his memoirs to apply to the old Huron country evacuated in 1650. He also noted that Toronto was used by Cadillac in a letter at the turn of the seventeenth century and by the remnant populations of the exiled Hurons, Petuns and Neutrals as the name of the region from which they had been expelled fifty years before by the Iroquois. Thus the use of the term is consistent with the most expansive sense of the term when we think of it connecting the lower and upper great lakes. The linear fabric of watercourses on the north shore of Lake Ontario would have provided a permanent





system of landmarks to orient travelers. As canoe travel would have been limited to the lower portions of the waterways, these watercourses would also have tended to orient foot travel to parallel paths to avoid negotiating steep ravines, swampy lowlands, and troublesome water crossings. These systems linked Lake Ontario to the upper Great Lakes through Lake Simcoe. Perhaps the busiest and best documented of these routes was the Humber passage northward over the drainage divide to the East Branch of the Holland River.

Township of Etobicoke

Between 1784 and 1792, this part of southern Ontario formed a part of the judicial District of Montreal in the Province of Quebec. The first township survey was undertaken by Alexander Aitken in 1788. Abraham Iredell continued the survey work in 1795. Additional surveys of the township were made in 1798, by William Hambly, and by Samuel Wilmot in the winter of 1811. The reserve at the mouth of the Humber was surveyed by H.J. Castle in January 1838, and the road allowances were resurveyed in 1857.

The first "legal" settlers did not occupy their lands until the early years of the nineteenth century. "Settlement was delayed until a boundary dispute involving the Mississauga Indian reserve…was resolved." Many of the early land grants along the township "front" were assigned to disbanded soldiers from the Queen's Rangers. This was due to the fact that the Upper Canadian government wished to settle seasoned veterans in the township. These men would serve as a buffer, and would be called upon to defend the provincial capital from any possible armed invasion from the west (Mika and Mika 1977:694; Winearls 1991:497-498; Armstrong 1985:143).

The Township was named using a European corruption of a Mississauga word, *Wah-do-bekaung.*, The etymology for this word was provided by Augustus Jones, an early provincial surveyor, as "the place where the alders grow." The name was also sometimes spelled as "Atobicoake" and "Ytobicoke." Some old maps rendered it as "Toby Cook," which raised speculation about the possibility that the township honoured an early settler who bore this name (Gardiner 1899:218; Rayburn 1997:115). Mimico is said to have been derived from another Mississauga word, Omimeca, signifying "place of wild pigeons." It was said that large flocks of migratory passenger pigeons used to feed in the fields along the Mimico Creek (Currell 1967:18-19; Heyes 1974:48; Mika and Mika 1981:674).

The township comprised part of the East Riding of York in the Home District which, between 1792 and 1800, was administered from Niagara. Following the abolition of the Districts in 1849, the Home District was succeeded in 1850, by the United Counties of York, Peel and Ontario. Ontario and Peel were elevated to separate county status in 1851-52 (Canada 1891:32-35; Armstrong 1985:143; Jonasson 2006:191-209). In 1805, it was noted that the Humber River flowed through this township, which contained the government sawmills. The Humber was an important carrying place trail. It was observed that "the tract between the Tobicoake and the head of the lake is frequented only by wandering tribes of Missassagues" (Boulton 1805:48). The river was also described by nineteenth century writers as being particularly rich in salmon (Smith 1851:16). In 1846, Etobicoke was described as "a well settled township," with good land. The soil near the lake was sandy and timbered mainly in pine, but the quality of the land improved further back where the forests contained five grist mills and nine saw mills. The value of realty within the township increased dramatically during the second quarter of the nineteenth century (Smith 1846:57; Smith 1851:17-18).



Credit Valley Railway

The Credit Valley Railway was constructed between 1877 and 1879 to improve trade opportunities in Southern Ontario (Town of Caledon 2009). The project was backed by George Laidlaw and was intended to connect Toronto with Orangeville via Streetsville. Construction began in 1874 and over several subsequent years several branches were added to the proposed line. The first section of track from Parkdale (Toronto) to Milton was opened in 1877. In 1873, survey work was completed and track was first laid in 1876. Construction on the railway reached the Forks of the Credit by 1879 with a station at the northern end of the longest curved timber trestle of the time, which spanned 1,146 feet through the river valley at a height of 85 feet (Town of Caledon 2009;7.30). The line was completed in 1881 but nearly bankrupted the company. It was established in direct competition with the Toronto, Grey and Bruce Railway in the hopes of stimulating trade and economic opportunities in the outlying areas. In 1883 the line was taken over by the Canadian Pacific Railway (Heritage Mississauga 2009; Town of Caledon 2009).

1.2.3 Historical Map Review

The 1860 *Tremaine's map of Etobicoke Township* (Tremaine 1860) and the 1878 *Illustrated Historical Atlas of Etobicoke Township* (Miles & Co. 1878) were examined to determine the presence of historic features within the Study Area during the nineteenth century (Table 1; Figures 2-3).

It should be noted, however, that not all features of interest were mapped systematically in the Ontario series of historical atlases, given that they were financed by subscription, and subscribers were given preference with regard to the level of detail provided on the maps. Moreover, not every feature of interest would have been within the scope of the atlases.

In addition, the use of historical map sources to reconstruct/predict the location of former features within the modern landscape generally proceeds by using common reference points between the various sources. These sources are then geo-referenced in order to provide the most accurate determination of the location of any property on historic mapping sources. The results of such exercises are often imprecise or even contradictory, as there are numerous potential sources of error inherent in such a process, including the vagaries of map production (both past and present), the need to resolve differences of scale and resolution, and distortions introduced by reproduction of the sources. To a large degree, the significance of such margins of error is dependent on the size of the feature one is attempting to plot, the constancy of reference points, the distances between them, and the consistency with which both they and the target feature are depicted on the period mapping.

According to the 1860 map, Martin Grove Road, Kipling Avenue, Eglinton Avenue, Rathburn Road, Burnhamthrope Road, Bloor Street and Dundas Street were historically surveyed roads. Mimico Creek and its tributaries are shown within the Study Area, and three structures are shown adjacent. By 1878, the Credit Valley Railway crosses the Study Area, parallel to and running south of Dundas Street. A school is located adjacent the Study Area to the east, and north of Eglington Avenue. Five structures and three orchards are shown within the Study Area, and two structures and one orchard are shown adjacent.



1.2.4 Twentieth-Century Mapping Review

The 1918 and 1994 National Topographic System (NTS) Brampton Sheets (Department of Militia and Defence 1918; Department of Energy, Mines and Resources 1994), as well as the 1954 aerial photography (Hunting Survey Corporation Limited 1954) were examined to determine the extent and nature of development and land uses within the Study Area (Figures 4-6).

According to the 1918 map, the Credit Valley Railway is now the Canadian Pacific Railway, which includes a branch diverting south to the Grand Trunk Railway. Running parallel to the main Canadian Pacific Railway tracks is the Toronto and Niagara Electric Power Line. Telegraph or telephone lines are indicated for Martin Grove Road, Kipling Avenue, Eglinton Avenue, Burnhamthrope Road, Bloor Street and Dundas Street. One structure is depicted within the Study Area. Two structures and two bridges are shown adjacent.

The Manby TS has been constructed by 1954, and a hydro corridor established north to Burnhamthrope, with residential subdivisions developed in the surrounding area. Earth moving activities can been seen at the north end of the Study Area for the Richview TS and construction of Highway 401. A subdivision is under development north of Rathburn Road.

The 1994 map shows the Study Area is following a hydro corridor from the Richview TS to the Manby TS, the surrounding area shown to be urban development. The areas directly adjacent to the north and south terminuses are shown to be industrial.

1.3 Archaeological Context

This section provides background research pertaining to previous archaeological fieldwork conducted within and in the vicinity of the Study Area, its environmental characteristics (including drainage, soils or surficial geology and topography, etc.), and current land use and field conditions. Three sources of information were consulted to provide information about previous archaeological research: the site record forms for registered sites available online from the MHSTCI through "Ontario's Past Portal"; published and unpublished documentary sources; and the files of ASI.

1.3.1 Current Land Use and Field Conditions

A review of available Google Earth satellite orthoimagery within the Study Area is described below (see Table 2 and Image 1):

• Construction within the Richview TS in 2004 and 2005, including stormwater management and earth moving activities

The Study Area includes the entire length of the transmission corridor (approximately 6.5 kilometers) between Richview TS and Manby TS, as well as the entire width of the transmission line corridor, which is approximately 90 metres wide. The Study Area includes the Martingrove Feeder Station, a shopping plaza, parking lots, and part of Kipling Station. The Study Area is largely surrounded by residential subdivisions between Highway 401 and Dundas Street West. Industrial and commercial buildings surround the northern and southern terminuses. The Study Area crosses the Mimico Creek valley and a trail system on the north creek bank.



1.3.2 Geography

In addition to the known archaeological sites, the state of the natural environment is a helpful indicator of archaeological potential. Accordingly, a description of the physiography and soils are briefly discussed for the Study Area.

The S & G stipulates that primary water sources (lakes, rivers, streams, creeks, etc.), secondary water sources (intermittent streams and creeks, springs, marshes, swamps, etc.), ancient water sources (glacial lake shorelines indicated by the presence of raised sand or gravel beach ridges, relic river or stream channels indicated by clear dip or swale in the topography, shorelines of drained lakes or marshes, cobble beaches, etc.), as well as accessible or inaccessible shorelines (high bluffs, swamp or marsh fields by the edge of a lake, sandbars stretching into marsh, etc.) are characteristics that indicate archaeological potential.

Water has been identified as the major determinant of site selection and the presence of potable water is the single most important resource necessary for any extended human occupation or settlement. Since water sources have remained relatively stable in Ontario since 5,000 BP (Karrow and Warner 1990:Figure 2.16), proximity to water can be regarded as a useful index for the evaluation of archaeological site potential. Indeed, distance from water has been one of the most commonly used variables for predictive modeling of site location.

Other geographic characteristics that can indicate archaeological potential include: elevated topography (eskers, drumlins, large knolls, and plateaux), pockets of well-drained sandy soil, especially near areas of heavy soil or rocky ground, distinctive land formations that might have been special or spiritual places, such as waterfalls, rock outcrops, caverns, mounds, and promontories and their bases. There may be physical indicators of their use, such as burials, structures, offerings, rock paintings or carvings. Resource areas, including; food or medicinal plants (migratory routes, spawning areas) are also considered characteristics that indicate archaeological potential (S & G, Section 1.3.1).

The Study Area crosses several physiographic regions of southern Ontario and several landforms within those regions. These include the Peel Plain physiographic region which is composed of Bevelled Till Plains; the South Slope physiographic region which is composed of drumlinized till plains; and the Iroquois Plain physiographic region which is composed of sand plains (Chapman and Putnam 1984).

The Peel Plain is a level-to-undulating area of clay soil which covers an area of approximately 77,700 hectares across the central portions of the Regional Municipalities of York, Peel, and Halton. The Peel Plain has a general elevation of between 500 and 750 feet above sea level with a gradual uniform slope towards Lake Ontario. The Peel Plain is sectioned by the Credit, Humber, Don, and Rouge Rivers with deep valleys as well as a number of other streams such as the Bronte, Oakville, and Etobicoke Creeks. These valleys are in places bordered by trains of sandy alluvium. The region is devoid of large undrained depressions, swamps, and bogs though nevertheless the dominant soil possesses imperfect drainage.

The Peel Plain overlies shale and limestone till which in many places is veneered by occasionally varved clay. This clay is heavy in texture and more calcareous than the underlying till and was presumably deposited by meltwater from limestone regions and deposited in a temporary lake impounded by higher ground and the ice lobe of the Lake Ontario basin. The Peel Plain straddles across the contact of the grey and red shales of the Georgian Bay and Queenston Formations, respectively, which consequently gives the clay southwest of the Credit River a more reddish hue and lower lime content than the clay in the eastern part of the plain. Additionally, the region exhibits exceptional isolated tracts of sandy soil



specifically in Trafalgar Township, near Unionville, and north of Brampton where in the latter location there is a partly buried esker. The region does not possess any good aquifers and the high level of evaporation from the clay's now deforested surface is a disabling factor in ground-water recharge. Further, deep groundwater accessed by boring is often found to be saline (Chapman and Putnam 1984:174-175).

The South Slope physiographic region (Chapman and Putnam 1984:172-174) is the southern slope of the Oak Ridges Moraine. The South Slope meets the Moraine at heights of approximately 300 metres above sea level, and descends southward toward Lake Ontario, ending, in some areas, at elevations below 150 metres above sea level. Numerous streams descend the South Slope, having cut deep valleys in the till.

The Iroquois Plain physiographic region of southern Ontario is a lowland region bordering Lake Ontario. This region is characteristically flat and formed by lacustrine deposits laid down by the inundation of Lake Iroquois, a body of water that existed during the late Pleistocene. This region extends from the Trent River, around the western part of Lake Ontario, to the Niagara River, spanning a distance of 300 km (Chapman and Putnam 1984:190). The old shorelines of Lake Iroquois include cliffs, bars, beaches and boulder pavements. The old sandbars in this region are good aquifers that supply water to farms and villages. The gravel bars are quarried for road and building material, while the clays of the old lake bed have been used for the manufacture of bricks (Chapman and Putnam 1984:196). Sand plains are glaciolacustrine features that form in shallow waters (Karrow and Warner 1990:5).

Figure 7 depicts surficial geology for the Study Area (Ontario Geological Survey 2010). The surficial geology mapping demonstrates that the Study Area is underlain by:

- Coarse-textured glaciolacustrine deposits of sand, gravel, silt and clay, Foreshore and basinal deposits and Littoral deposits;
- Modern alluvial deposits of clay, silt, sand, and gravel; and
- Clay to silt textured till; and
- Shore bluff or scarp

Drainage within the Study Area is illustrated in (Figure 8). Soils types consist of:

- Oneida clay loam, well drained;
- Bottom Land variable series, variably drained;
- Berrien sandy loam, imperfectly drained; and
- Chinquacousy clay loam, imperfectly drained.

The Study Area is within the Mimico Creek watershed. Mimico Creek drains an area of approximately 7,700 hectares (TRCA 2013a).

1.3.3 Previous Archaeological Research

In Ontario, information concerning archaeological sites is stored in the Ontario Archaeological Sites Database (OASD) maintained by the MHSTCI. This database contains archaeological sites registered within the Borden system. Under the Borden system, Canada has been divided into grid blocks based on latitude and longitude. A Borden block is approximately 13 km east to west, and approximately 18.5 km north to south. Each Borden block is referenced by a four-letter designator, and sites within a block are



numbered sequentially as they are found. The Study Area under review is located in Borden block AjGv and AkGv.

According to the OASD, two previously registered archaeological sites are located within one kilometre of the Study Area (MHSTCI 2019). A summary of the sites is provided below.

Table	1: List of p	reviously r	egistered sites within on	e kilometre of the Study A	Area
	Borden #	Site Name	Cultural Affiliation	Site Type Researcher	
	AjGv-22	Six Points	Pre-Contact Indigenous	Campsite Konrad 1971	
	AjGv-23	Kipling	Archaic	Campsite Konrad 1971	

According to the background research, 11 previous reports detail fieldwork within 50 m of the Study Area.

- (Advance Archaeology 1999) Stage 1 A.A. of Ontario Hydro Power Services Corridor from Palermo Junction to Manby Transmission Station, South-Central Ontario 1999-022-009
- (Amec Foster Wheeler 2017) *Revised Report: Stage 1 and 2 Archaeological Assessment West Toronto Transmission Line Refurbishment: Manby to Wiltshire Transformer Stations, City of Toronto, Ontario* P141-0261-2016
- (ARA 2014) Stage 1 Archaeological Assessment Kipling Bus Terminal 950 Kipling Avenue City of Toronto Lots 6–7, Concession 5 Colonel Smith's Tract Geographic Township of Etobicoke Former York County, Ontario P089-0048-2014
- (Archaeological Consultants and Contractors 2007) *Stage 1 and 2 Archaeological Assessment of* 7 & 21 Richgrove Drive (Part of Lot 17, Concession 2, Part of Block B, Registered Plan M-1157), City of Toronto P120-034-2007
- (ASI 1999) Stage 2 Archaeological Resource Assessment of the Palermo Junction x Manby Junction 115kV Transmission Line Removal Project, Cities of Oakville-Etobicoke, Ontario 99-007-105
- (ASI 2017) Stage 1 Archaeological Assessment GO Rail Network Electrification TPAP City of Toronto, Regional Municipalities of Peel, Halton, York and Durham, County of Simcoe, Ontario P057-0834-2016
- (ASI 2018) Stage 1 Archaeological Assessment of 7 and 21 Richgrove Drive, Part of Lot 17, Concession 2 Fronting the Humber, Geographic Township of Etobicoke, York County, City of Toronto, Ontario P449-0252-2018
- (ASI 2020) Stage 1 Archaeological Assessment Metrolinx OnCorr Non-Priority Works -Lakeshore West Corridor Various Lots and Concession (Former Townships of York and Etobicoke, County of York Former Townships of Toronto, County of Peel Former Township of Trafalgar and Nelson, County of Halton Former Township of Barton and Saltfleet, County of Wentworth Former Township of Stamford, County of Welland) City of Toronto, City of



Mississauga, Town of Oakville, City of Burlington, City of Hamilton and City of Niagara Falls, Ontario P383-0185-2019

- (ASI In Progress) Stage 1 Archaeological Assessment Metrolinx OnCorr Priority Works Various Lots and Concessions Township of Toronto, County of Peel Townships of Etobicoke, York, Vaughan, Markham, Whitchurch and King, County of York Townships of West Gwillimbury and Innisfil, County of Simcoe Township of Whitby, County of Ontario Regional Municipality of Peel, City of Toronto, Regional Municipality of York, Regional Municipality of Durham, County of Simcoe, Ontario P383-0174-2019
- (Past Recovery Archaeological Services Inc. 2019) *Stage 1 Archaeological Assessment for the Proposed Waterdown to Finch Project Various Lots and Concessions Geographic Townships of East Flamborough, Nelson, Trafalgar, Toronto, Toronto Gore, Etobicoke & York Now City of Hamilton, City of Burlington Town of Milton, Town of Oakville, City of Mississauga & City of Toronto, Ontario* P336-0194-2017. PRAS was retained by Environmental Resources Management on behalf of Imperial Oil Limited to conduct a high-level Stage 1 archeological assessment of the proposed replacement of the Sarnia Products Pipeline running approximately 61.5 km from Waterdown Station to Finch Terminal.
 - Stage 2 survey commenced for the Waterdown to Finch Project in 2019 on proposed work areas identified as having archaeological potential by PRAS within the HONI corridor. Parts of the current Study Area are undergoing assessment and a report has not yet been filed with MHSTCI for the work completed to date.
- (Timmins Martelle Heritage Consultants Inc. 2017) Stage 1 Archaeological Assessment Martin Grove Replacement Project Part of Lots 17 & 18, Concessions North Fronting the Lake 1 & 2 and Part of Lots 12 to 23, Concession Fronting the Humber 1 & 2 Geographic Township of Etobicoke Now the City of Toronto County of York, Ontario P324-0214-2017
- (Wood Environment & Infrastructure Solutions 2019a) Original Report: Stage 1 & 2 Archaeological Assessment Integrity Dig Location 4a-10590-2018 (Dig 4a) Along the Imperial Oil Limited SPPL NPS 8 (NTT to Molson) Corridor, Lot 20, Concession 2 (Fronting the Humber), Geographic Township of Etobicoke, County of York, Now in the City of Toronto, Ontario P141-0345-2019 and P141-0354-2019
- (Wood Environment & Infrastructure Solutions 2019b) Original Report: Stage 1 Archaeological Assessment Integrity Dig Location 9-10710-2018 (Dig 9) Along the Imperial Oil Limited SPPL NPS 8 NTT to Molson (Jet Fuel) Corridor, Lot 20, Concession 2 (Fronting the Humber), Geographic Township of Etobicoke, County of York, Now in the City of Toronto, Ontario P141-0367-2019

2.0 FIELD METHODS: PROPERTY INSPECTION

A Stage 1 property inspection must adhere to the S & G, Section 1.2, Standards 1-6, which are discussed below. The entire property and its periphery must be inspected. The inspection may be either systematic or random. Coverage must be sufficient to identify the presence or absence of any features of archaeological potential. The inspection must be conducted when weather conditions permit good visibility of land features. Natural landforms and watercourses are to be confirmed if previously



identified. Additional features such as elevated topography, relic water channels, glacial shorelines, welldrained soils within heavy soils and slightly elevated areas within low and wet areas should be identified and documented, if present. Features affecting assessment strategies should be identified and documented such as woodlots, bogs or other permanently wet areas, areas of steeper grade than indicated on topographic mapping, areas of overgrown vegetation, areas of heavy soil, and recent land disturbance such as grading, fill deposits and vegetation clearing. The inspection should also identify and document structures and built features that will affect assessment strategies, such as heritage structures or landscapes, cairns, monuments or plaques, and cemeteries.

The Stage 1 archaeological assessment property inspection was conducted under the field direction of Jessica Lytle (P1066) of ASI, on July 24, 2020, in order to gain first-hand knowledge of the geography, topography, and current conditions and to evaluate and map archaeological potential of the Study Area. It was a visual inspection only from publicly accessibly right-of-ways (ROWs) and did not include excavation or collection of archaeological resources. Fieldwork was conducted when weather conditions permitted clear visibility, per S & G Section 1.2, Standard 2. Previously identified features of archaeological potential were examined; additional features of archaeological potential not visible on mapping were identified and documented as well as any features that will affect assessment strategies. Field observations are compiled onto the existing conditions of the Study Area in Section 7. (Figures 9-16) and associated photographic plates are presented in Section 8.0 (Plates 1-14).

3.0 ANALYSIS AND CONCLUSIONS

The historical and archaeological contexts have been analyzed to help determine the archaeological potential of the Study Area. Results of the analysis of the Study Area property inspection and background research are presented in Section 3.1.

3.1 Analysis of Archaeological Potential

The S & G, Section 1.3.1, lists criteria that are indicative of archaeological potential. The Study Area meets the following criteria indicative of archaeological potential:

- Previously identified archaeological sites (see Table 1);
- Water sources: primary, secondary, or past water source (Mimico Creek);
- Early historic transportation routes (Credit Valley Railway, Eglington Ave, Rathburn Rd, Dundas St, Bloor St, Burnhamthrope Rd);
- Proximity to early settlements (Islington); and
- Well-drained soils (Oneida clay loam)

According to the S & G, Section 1.4 Standard 1e, no areas within a property containing locations listed or designated by a municipality can be recommended for exemption from further assessment unless the area can be documented as disturbed. The Municipal Heritage Register was consulted and no properties within the Study Area are Listed or Designated under the Ontario Heritage Act.

The *Master Plan of Archaeological Resources of the City of Toronto (Interim Report)* (ASI et al. 2007) indicates that parts of the Study Area exhibit archaeological potential.



These criteria are indicative of potential for the identification of Indigenous and Euro-Canadian archaeological resources, depending on soil conditions and the degree to which soils have been subject to deep disturbance.

The property inspection determined that the Study Area exhibits archaeological potential. These areas will require Stage 2 archaeological assessment prior to any development. According to the S & G Section 2.1.2, test pit survey is required on terrain where ploughing is not viable, such as wooded areas, properties where existing landscaping or infrastructure would be damaged, overgrown farmland with heavy brush or rocky pasture, and narrow linear corridors up to 10 metres wide (Plates 3-7, 11, 12; Figures 10-16: areas highlighted in green).

Part of the Study Area has been previously assessed and does not require further assessment (Figures 10-12, 16: areas highlighted in red). PRAS (2019) conducted a high-level Stage 1 archeological assessment for the Waterdown to Finch Project for the proposed replacement of the Sarnia Products Pipeline running approximately 61.5 km from Waterdown Station to Finch Terminal. Additionally, the existing Imperial Oil Limited Sarnia Products Pipeline was constructed in the 1950s (which can be seen in historical aerial imagery) and runs approximately 61.5 km from Waterdown Station to Finch Terminal through parts of the Study Area (Figure 10). The existing pipeline alignment is considered disturbed through the study area.

The property inspection determined that some of lands within the Study Area are sloped in excess of 20 degrees, and according to the S & G Section 2.1 do not retain potential (Plates 8-9; Figure 14: areas highlighted in pink). A part of the Study Area is located in low and wet conditions, and according to the S & G Section 2.1 does not retain potential (Plate 10; Figure 14: areas highlighted in blue).

The remainder of the Study Area has been subjected to deep soil disturbance events, including the HONI tower structure footprints and other hydro infrastructure, road and highway ROWs, and construction works within the Richview TS property (see Image 1). According to the S & G Section 1.3.2 these areas do not retain archaeological potential (Plates 1-4, 7-8, 13-14; Figures 10-16: areas highlighted in yellow). These areas do not require further survey.

3.2 Conclusions

The Stage 1 background study determined that two previously registered archaeological sites are located within one kilometre of the Study Area. The property inspection determined that parts of the Study Area exhibit archaeological potential and will require Stage 2 assessment.



4.0 **RECOMMENDATIONS**

In light of these results, the following recommendations are made:

- 1. The Study Area exhibits archaeological potential. These lands require Stage 2 archaeological assessment by test pit survey at five metre intervals, if impacted by project designs, prior to any proposed construction activities;
- 2. The remainder of the Study Area does not retain archaeological potential on account of deep and extensive land disturbance, low and wet conditions, slopes in excess of 20 degrees or having been previously assessed. These lands do not require further archaeological assessment; and,
- 3. Should the proposed work extend beyond the current Study Area, further Stage 1 archaeological assessment should be conducted to determine the archaeological potential of the surrounding lands.

NOTWITHSTANDING the results and recommendations presented in this study, ASI notes that no archaeological assessment, no matter how thorough or carefully completed, can necessarily predict, account for, or identify every form of isolated or deeply buried archaeological deposit.



5.0 ADVICE ON COMPLIANCE WITH LEGISLATION

ASI also advises compliance with the following legislation:

- This report is submitted to the Ministry of Heritage, Sport, Tourism and Culture Industries as a condition of licensing in accordance with Part VI of the *Ontario Heritage Act*, RSO 1990, c 0.18. The report is reviewed to ensure that it complies with the standards and guidelines that are issued by the Minister, and that the archaeological field work and report recommendations ensure the conservation, preservation and protection of the cultural heritage of Ontario. When all matters relating to archaeological sites within the project area of a development proposal have been addressed to the satisfaction of the Ministry of Heritage, Sport, Tourism and Culture Industries, a letter will be issued by the ministry stating that there are no further concerns with regard to alterations to archaeological sites by the proposed development.
- It is an offence under Sections 48 and 69 of the *Ontario Heritage Act* for any party other than a licensed archaeologist to make any alteration to a known archaeological site or to remove any artifact or other physical evidence of past human use or activity from the site, until such time as a licensed archaeologist has completed archaeological field work on the site, submitted a report to the Minister stating that the site has no further cultural heritage value or interest, and the report has been filed in the Ontario Public Register of Archaeology Reports referred to in Section 65.1 of the *Ontario Heritage Act*.
- Should previously undocumented archaeological resources be discovered, they may be a new archaeological site and therefore subject to Section 48 (1) of the *Ontario Heritage Act*. The proponent or person discovering the archaeological resources must cease alteration of the site immediately and engage a licensed consultant archaeologist to carry out archaeological fieldwork, in compliance with sec. 48 (1) of the *Ontario Heritage Act*.
- The *Cemeteries Act*, R.S.O. 1990 c. C.4 and the *Funeral, Burial and Cremation Services Act*, 2002, S.O. 2002, c.33 (when proclaimed in force) require that any person discovering human remains must notify the police or coroner and the Registrar of Cemeteries at the Ministry of Consumer Services.



6.0 REFERENCES CITED

Advance Archaeology

1999 Stage 1 A.A. of Ontario Hydro Power Services Corridor from Palermo Junction to Manby Transmission Station, South-Central Ontario.

Ambrose, M.T.

1982 An Archaeological Survey of Highway 407 from Highway 10 to Airport Road (W.P. 87-78-00), Regional Municipality of Peel. Report on file with the Ontario Ministry of Heritage, Sport, Tourism and Culture Industries, Toronto.

Amec Foster Wheeler

2017 Revised Report: Stage 1 and 2 Archaeological Assessment West Toronto Transmission Line Refurbishment: Manby to Wiltshire Transformer Stations, City of Toronto, Ontario.

ARA, (Archaeological Research Associated Ltd.)

2014 Stage 1 Archaeological Assessment Kipling Bus Terminal 950 Kipling Avenue City of Toronto Lots 6–7, Concession 5 Colonel Smith's Tract Geographic Township of Etobicoke Former York County, Ontario. Report on file with the Ontario Ministry of Heritage, Sport, Tourism and Culture Industries, Toronto.

Archaeological Consultants and Contractors

2007 Stage 1 and 2 Archaeological Assessment of 7 & 21 Richgrove Drive (Part of Lot 17, Concession 2, Part of Block B, Registered Plan M-1157), City of Toronto.

Armstrong, F.H.

1985 Handbook of Upper Canadian Chronology. Dundurn Press, Toronto.

ASI, (Archaeological Services Inc.)

1999 Stage 2 Archaeological Resource Assessment of the Palermo Junction x Manby Junction 115 KV Transmission Line Removal Project, Cities of Oakville-Etobicoke, Ontario. Report on file with the Ontario Ministry of Heritage, Sport, Tourism and Culture Industries, Toronto.

2006 Historical Overview and Assessment of Archaeological Potential Don River Watershed, City of Toronto. Report on file with the Ontario Ministry of Heritage, Sport, Tourism and Culture Industries, Toronto.

2013 Archaeological Management Plan for the Region of York. Long Range Planning, York Region.

2017 Stage 1 Archaeological Assessment GO Rail Network Electrification TPAP City of Toronto, Regional Municipalities of Peel, Halton, York and Durham, County of Simcoe, Ontario. Report on file with the Ontario Ministry of Heritage, Sport, Tourism and Culture Industries, Toronto.



2018 Stage 1 Archaeological Assessment of 7 and 21 Richgrove Drive, Part of Lot 17, Concession 2 Fronting the Humber, Geographic Township of Etobicoke, York County, City of Toronto, Ontario.

2020 Stage 1 Archaeological Assessment Metrolinx OnCorr Non-Priority Works – Lakeshore West Corridor Various Lots and Concessions (Former Townships of York and Etobicoke, County of York; Former Townships of Toronto, County of Peel; Former Township of Trafalgar and Nelson, County of Halton; Former Township of Barton and Saltfleet, County of Wentworth; Former Township of Stamford, County of Welland) City of Toronto, City of Mississauga, Town of Oakville, City of Burlington, City of Hamilton and City of Niagara Falls, Ontario. Report on file with the Ontario Ministry of Heritage, Sport, Tourism and Culture Industries, Toronto.

ASI, (Archaeological Services Inc.), Cuesta Systems Inc., Commonwealth Resources Management Limited, Golder Associates, and Historica Research Limited

2007 A Master Plan of Archaeological Resources for the City of Toronto (Interim Report). https://www.toronto.ca/explore-enjoy/history-art-culture/.

Assikinack, F.

1858 Legends and Traditions of the Odawa Indians. The Canadian Journal, Second Series III:115–125.

Biggar, H.P., ed,

1971 The Works of Samuel De Champlain. Translated by H.H. Langton and W.F. Ganong 1922-1936. 6 vols. The Champlain Society, Toronto, Ontario.

Birch, J., and R.F. Williamson

2013 The Mantle Site: An Archaeological History of an Ancestral Wendat Community. Rowman & Littlefield Publishers, Inc., Latham.

Boulton, D.

1805 Sketch of His Majesty's Province of Upper Canada. Reprinted in Toronto by the Baxter Publishing Company, 1961. C. Rickaby, London.

Bowman, I.

1975 History of the Peninsula Portage and Canoe Route: Colpoy's Bay to Lake Huron - with an Overview of Indian Occupation of the Bruce Peninsula. Toronto.

Brown, J.

1995 On Mortuary Analysis – with Special Reference to the Saxe-Binford Research Program. In Regional Approaches to Mortuary Analysis, L. A. Beck, ed, pp. 3–23. Plenum Press, New York.

Canada, D. of

1891 Indian Treaties and Surrenders. Vol. 1. The Queen's Printer, Ottawa.

Chapman, L.J., and F. Putnam

1984 The Physiography of Southern Ontario. Vol. 2. Ontario Geologic Survey, Special



Volume. Ontario Ministry of Natural Resources, Toronto.

Copway, G.

1850 The Traditional History and Characteristic Sketches of the Ojibway Nation. Charles Gilpin, London.

1851 The Traditional History and Characteristic Sketches of the Ojibway Nation. Benjamin B. Mussey & Co., Boston.

1858 Indian Life and Indian History. Albert Colby and Company, Boston.

Currell, H.O.

1967 The Mimico Story. Town of Mimico Library Board, Mimico.

Department of Energy, Mines and Resources

- 1994 Brampton Sheet 30M/12. National Topographic System.
- Department of Militia and Defence
 - 1918 Brampton Sheet 30M/12. Brampton, Ontario.

Dodd, C.F., D.R. Poulton, P.A. Lennox, D.G. Smith, and G.A. Warrick

1990 The Middle Ontario Iroquoian Stage. In The Archaeology of Southern Ontario to A.D. 1650, C. J. Ellis and N. Ferris, eds, pp. 321–360. Occasional Publication of the London Chapter OAS Number 5. Ontario Archaeological Society Inc., London, ON.

Edwards, T.W.D., and P. Fritz

1988 Stable-Isotope Palaeoclimate Records from Southern Ontario, Canada: Comparison of Results from Marl and Wood. Canadian Journal of Earth Sciences 25:1397–1406.

Ellis, C.J., and D.B. Deller

1990 Paleo-Indians. In The Archaeology of Southern Ontario to A.D. 1650, C. J. Ellis and N. Ferris, eds, pp. 37–64. Occasional Publication of the London Chapter OAS Number 5. Ontario Archaeological Society Inc., London, ON.

Ellis, C.J., I.T. Kenyon, and M.W. Spence

1990 The Archaic. In The Archaeology of Southern Ontario to A.D. 1650, C. J. Ellis and N. Ferris, eds, pp. 65–124. Occasional Publication of the London Chapter OAS Number 5. Ontario Archaeological Society Inc., London, ON.

Ellis, C.J., P.A. Timmins, and H. Martelle

2009 At the Crossroads and Periphery: The Archaic Archaeological Record of Southern Ontario. In Archaic Societies: Diversity and Complexity across the Midcontinent., T. D. Emerson, D. L. McElrath, and A. C. Fortier, eds, pp. 787–837. State University of New York Press, Albany, New York.

Ferris, N.

2013 Place, Space, and Dwelling in the Late Woodland. In Before Ontario: The Archaeology



of a Province, pp. 99–111. McGill-Queen's University Press. http://www.jstor.org/stable/j.ctt32b7n5.15.

Gardiner, H.F.

1899 Nothing But Names: An Inquiry into the Origins of the Names of the Counties and Townships of Ontario. George N. Morang & Co. Ltd., Toronto.

Gould, A.

1981 History of the Mississauga Indians. Appendix to the Maracle Site Report.

Heritage Mississauga

2009 Railways in Mississauga. Heritage Mississauga. http://www.heritagemississauga.com/page/Railways-in-Mississauga.

2012 Heritage Guide: Mississauga.

<http://www.heritagemississauga.com/assets/Heritage%20Guide%20-%20Final%20-%202012.pdf>.

2019 Port Credit. http://www.heritagemississauga.com/page/Port-Credit.

Heyes, E.

1974 Etobicoke—from Furrow to Borough. Web Offset Publications Ltd. for the Borough of Etobicoke, Etobicoke.

Hunting Survey Corporation Limited

1954 Digital Aerial Photographs. https://mdl.library.utoronto.ca/collections/air-photos/1954-air-photos-southern-ontario/index.

Hydro One

2016 Class Environmental Assessment for Minor Transmission Facilities.

Johnson, I.V.B.

1986 The Early Mississauga Treaty Process, 1781-1819 in Historical Perspective. PhD Dissertation, University of Toronto.

Johnston, D.

2004 Connecting People to Place: Great Lakes Aboriginal in Cultural Context. Unpublished paper prepared for the Ipperwash Commission of Inquiry. http://www.attorneygeneral.jus.gov.on.ca/inquiries/ipperwash/transcripts.pdf.

Jonasson, E.

2006 The Districts and Counties of Southern Ontario, 1777-1979: Two Centuries of Evolution. Families 45(4):191–209.

Jones, P.

1861 History of the Ojebway Indians : With Especial Reference to Their Conversion to



Christianity. A. W. Bennett, London. https://archive.org/details/historyofojebway00jonerich.

Karrow, P.F., and B.G. Warner

1990 The Geological and Biological Environment for Human Occupation in Southern Ontario. In The Archaeology of Ontario to A.D. 1650, pp. 5–36. Occasional Publications 5. London Chapter, Ontario Archaeological Society, London.

Konrad, V.A.

1974 Iroquois Villages on the North Shore of Lake Ontario, 1665-1687. presented at the Fall Meeting of the Ontario Historical Geographers, November 9, Carleton University, Ottawa, Ontario.

1981 An Iroquois Frontier: The North Shore of Lake Ontario during the Late Seventeenth Century. Journal of Historical Geography 7(2):129–144.

MacLeod, P.

1992 The Anishinabeg Point of View: The History of the Great Lakes Region to 1800 in Nineteenth-Century Mississauga, Odawa, and Ojibwa Historiography. Canadian Historical Review 73(2):194–210.

MHSTCI, (Ministry of Heritage, Sport, Tourism and Culture Industries)

1990 Ontario Heritage Act, R.S.O. 1990, c. O.18 [as Amended in 2019].

Mika, N., and H. Mika

1977 Places In Ontario: Their Name Origins and History, Part I, A-E. Vol. I. Encyclopedia of Ontario. Mika Publishing Company, Belleville.

1981 Places In Ontario: Their Name Origins and History, Part II, F-M. Vol. 2. Encyclopedia of Ontario. Mika Publishing Company, Belleville.

Miles & Co.

1878 Illustrated Historical Atlas of the County of York. Toronto.

Ministry of Heritage, Sport, Tourism and Culture Industries

2019 Ontario's Past Portal. PastPortal. https://www.pastport.mtc.gov.on.ca.

Ministry of the Environment

1990 Environmental Assessment Act, R.S.O. Province of Ontario.

Ministry of Tourism and Culture

2011 Standards and Guidelines for Consultant Archaeologists. Cultural Programs Branch, Ontario Ministry of Tourism and Culture, Toronto.

Mississauga of the New Credit First Nation

2001 Toronto Purchase Specific Claim: Arriving at an Agreement. Hagersville.



Mississaugas of the Credit First Nation

2014 History. http://www.newcreditfirstnation.com/our-culture.html.

2017 The Toronto Purchase Treaty No. 13 (1805). Mississaugas of the Credit First Nation. http://mncfn.ca/torontopurchase/.

NRCAN

2007 The Real Story of How Toronto Got Its Name. http://web.archive.org/web/20131109063329/http://www.nrcan.gc.ca/earth-sciences/geographyboundary/geographical-name/geoname-origins/5697.

Ontario Geological Survey

2010 Surficial Geology of Southern Ontario. Miscellaneous Release — Data 128 – Revised. http://www.geologyontario.mndm.gov.on.ca/mndmaccess/mndm_dir.asp?type=pub&id=MRD12 8-REV.

Past Recovery Archaeological Services Inc.

2019 Stage 1 Archaeological Assessment for the Proposed Waterdown to Finch Project Various Lots and Concessions Geographic Townships of East Flamborough, Nelson, Trafalgar, Toronto, Toronto Gore, Etobicoke & York Now City of Hamilton, City of Burlington Town of Milton, Town of Oakville, City of Mississauga & City of Toronto, Ontario. Report on file with the Ontario Ministry of Heritage, Sport, Tourism and Culture Industries, Toronto.

Paudash, R.

1905 The Coming of the Mississagas. Ontario Historical Society Papers and Records 6(190).

Rayburn, A.

1997 Place Names of Ontario. University of Toronto Press, Toronto.

Schmalz, P.S.

1977 The History of the Saugeen Indians. Ontario Historical Society, Ottawa.

1991 The Ojibwa of Southern Ontario. University of Toronto Press.

Smith, D.B.

1975 Who Are the Mississauga? Ontario History 67(4):311–222.

2000 Kahgegagahbowh. Dictionary of Canadian Biography Online. http://www.biographi.ca/009004-119.01-e.php?&id_nbr=4517.

Smith, W.H.

1846 Smith's Canadian Gazetteer.

1851 Canada: Past, Present and Future, Being a Historical, Geographical, Geological and



Statistical Account of Canada West. Vol. 1. Thomas Maclear, Toronto.

Spence, M.W., R.H. Pihl, and C. Murphy

1990 Cultural Complexes of the Early and Middle Woodland Periods. In The Archaeology of Southern Ontario to A.D. 1650, C. J. Ellis and N. Ferris, eds. Occasional Publication of the London Chapter OAS Number 5. Ontario Archaeological Society Inc., London.

Surtees, R.

1985 A Cartographic Analysis of Indian Settlements and Reserves in Southern Ontario and Southern Quebec, 1763-1867. Research Branch, Indian and Northern Affairs Canada, Ottawa.

Tanner, H. H., ed,

1987 Atlas of the Great Lakes Indian History. Oklahoma University Press, Norman.

Thwaites, R.G.

1896 The Jesuit Relations and Allied Documents: Travel and Explorations of the Jesuit Missionaries in New France, 1610-1791; the Original French, Latin, and Italian Texts, with English Translations and Notes. 73 vols. Burrows Brothers, Cleveland.

Timmins Martelle Heritage Consultants Inc.

2017 Stage 1 Archaeological Assessment Martin Grove Replacement Project Part of Lots 17 & 18, Concessions North Fronting the Lake 1 & 2 and Part of Lots 12 to 23, Concession Fronting the Humber 1 & 2 Geographic Township of Etobicoke Now the City of Toronto County of York, Ontario.

Town of Caledon

2009 Cultural Heritage Landscape Inventory Report.

Tremaine, G.C.

1860 Tremaine's Map of the County of York, Canada West. George C. Tremaine, Toronto.

Von Gernet, A.

2002 'Within the Prick'd Line': The Historical Context of the 1701 Deed from the Iroquois to the King of England of a Vast Tract of Land. Report Prepared for the Province of Ontario.

Williamson, R.F.

1990 The Early Iroquoian Period of Southern Ontario. In The Archaeology of Southern Ontario to A.D. 1650, C. J. Ellis and N. Ferris, eds, pp. 291–320. Occasional Publication of the London Chapter OAS Number 5. Ontario Archaeological Society Inc., London.

 Williamson, R.F., D.A. Robertson, M.S. Cooper, R.I. MacDonald, S.J. Austin, and R.H. Pihl
 2008 Life and Death at the Quarry: The Early Woodland Archaeology of the Peace Bridge Site. Ontario Archaeology 85–88:39–68.

Winearls, J.

1991 Mapping Upper Canada 1780-1867. An Annotated Bibliography of Manuscript and Printed Maps. University of Toronto, Toronto.



2019a Original Report: Stage 1 & 2 Archaeological Assessment Integrity Dig Location 4a-10590-2018 (Dig 4a) Along the Imperial Oil Limited SPPL NPS 8 (NTT to Molson) Corridor, Lot 20, Concession 2 (Fronting the Humber), Geographic Township of Etobicoke, County of York, Now in the City of Toronto, Ontario.

2019b Original Report: Stage 1 Archaeological Assessment Integrity Dig Location 9-10710-2018 (Dig 9) Along the Imperial Oil Limited SPPL NPS 8 NTT to Molson (Jet Fuel) Corridor, Lot 20, Concession 2 (Fronting the Humber), Geographic Township of Etobicoke, County of York, Now in the City of Toronto, Ontario.

Woodland Indian Cultural Education Centre

1985 Mississaugas of New Credit Reserve: Community Profile. <http://www.casbrant.ca/files/upload/Mississaugas%20of%20the%20New2.pdf>. Page 25



7.0 MAPS



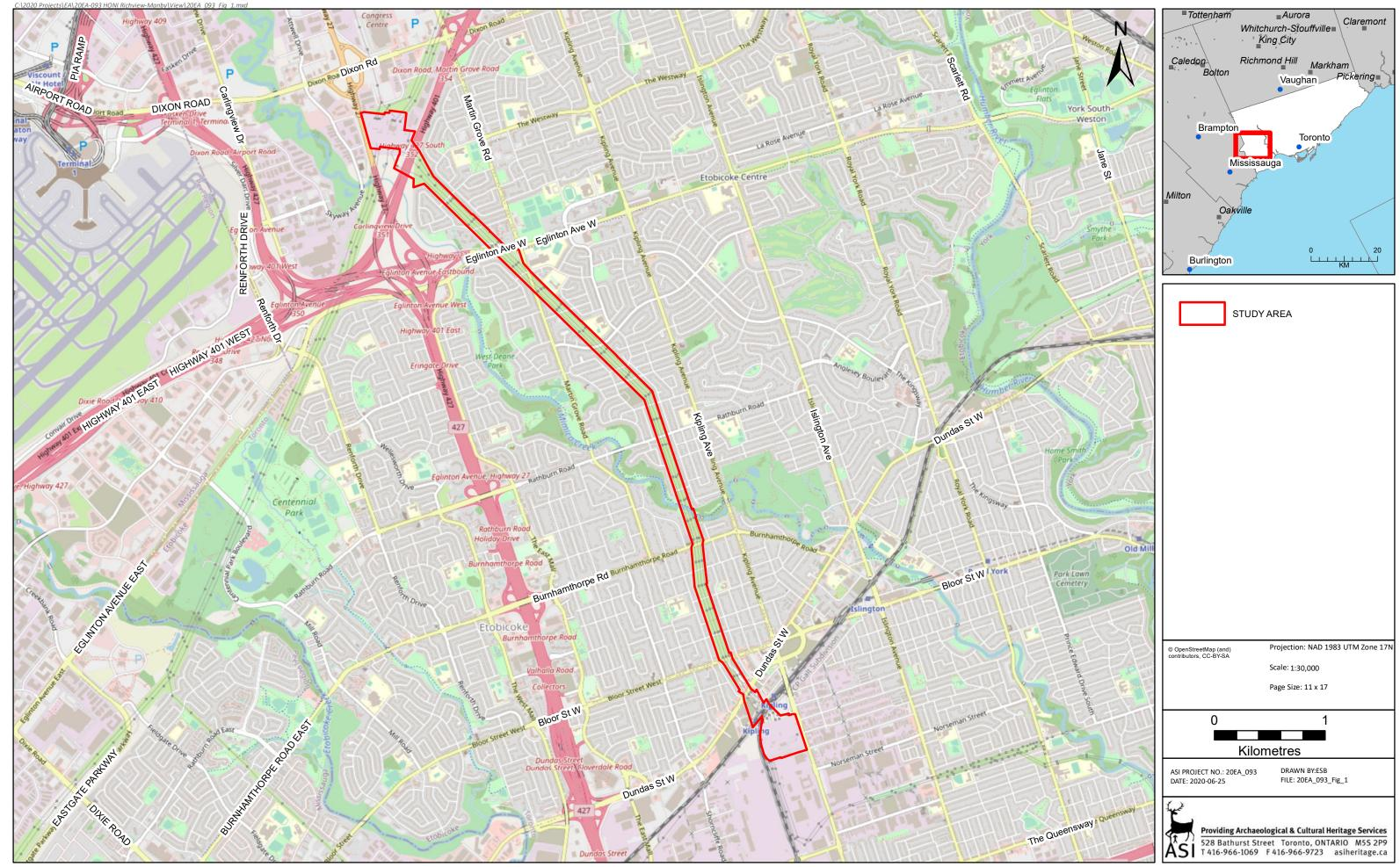
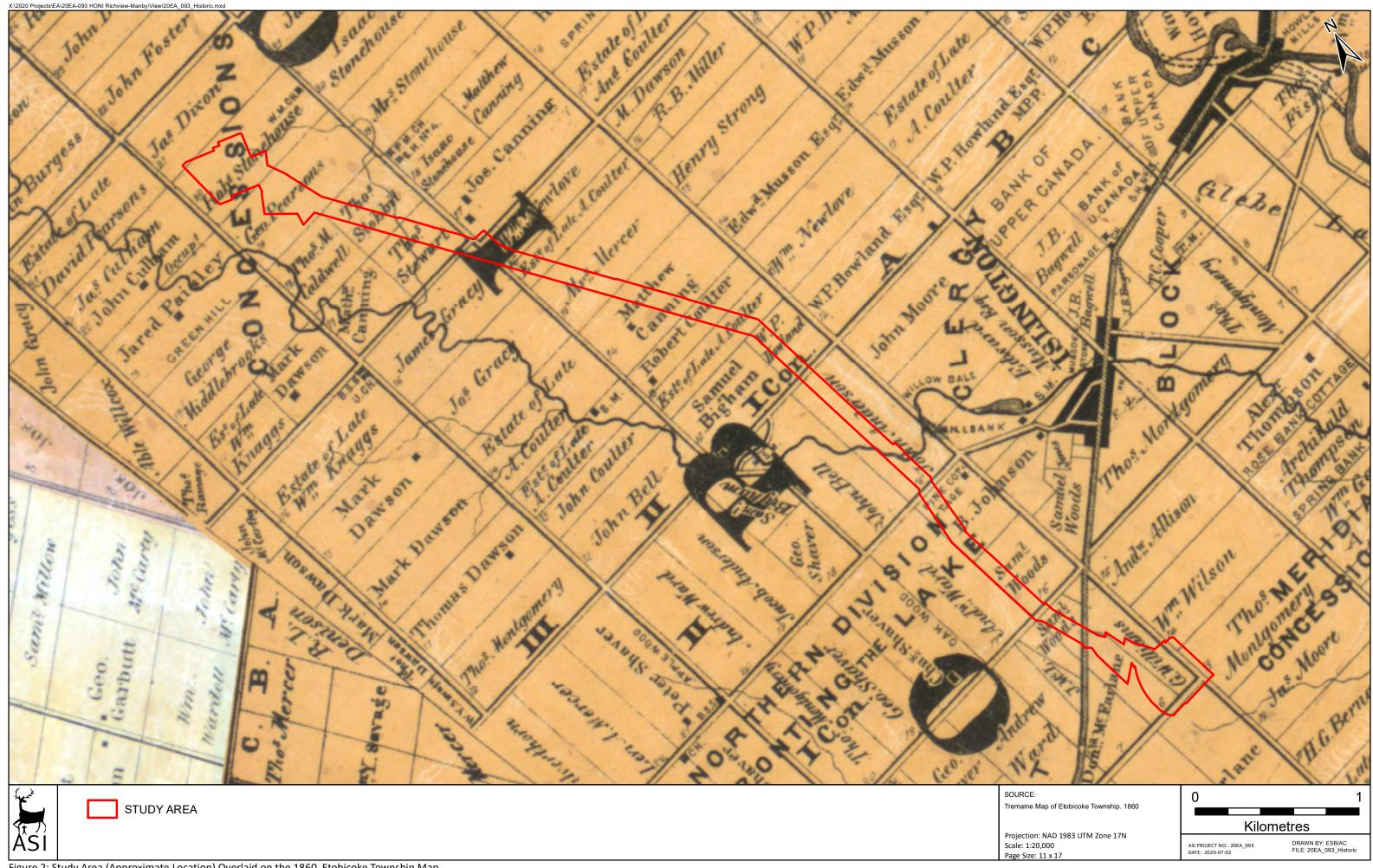
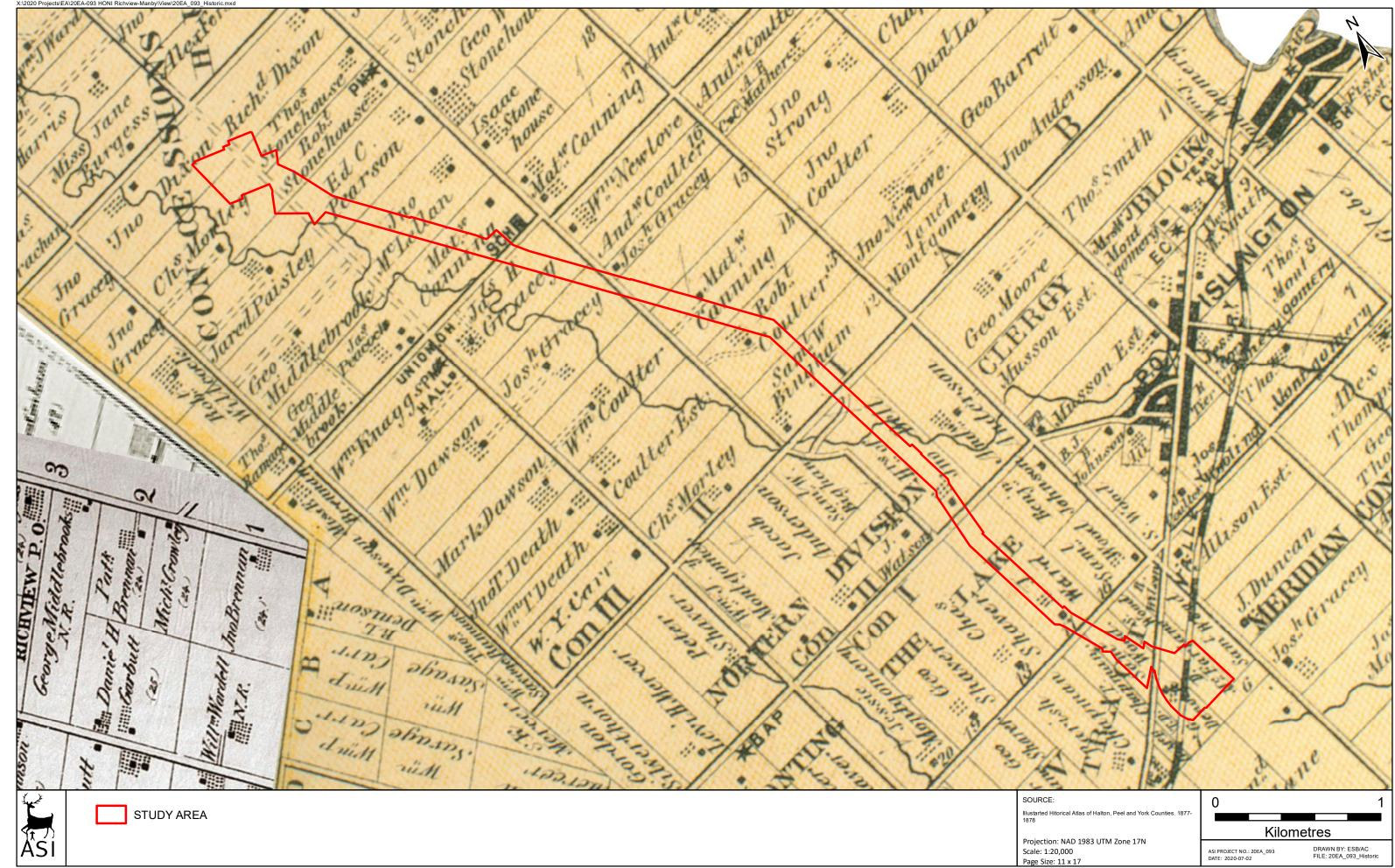
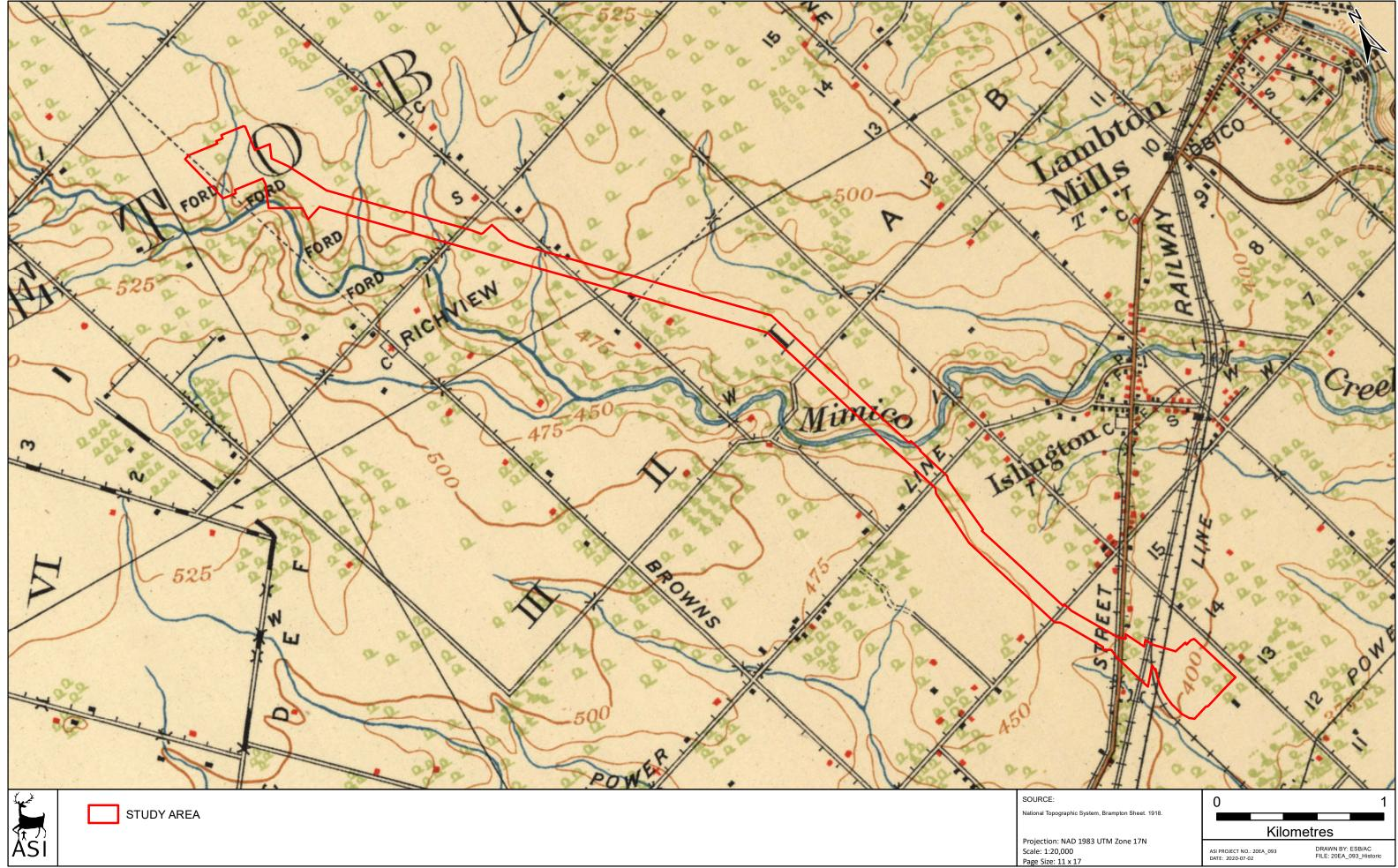


Figure 1: HONI Richview TS to Manby TS Transmission Reinforcement - Location of the Study Area






cts\EA\20EA-093 HONI Ri

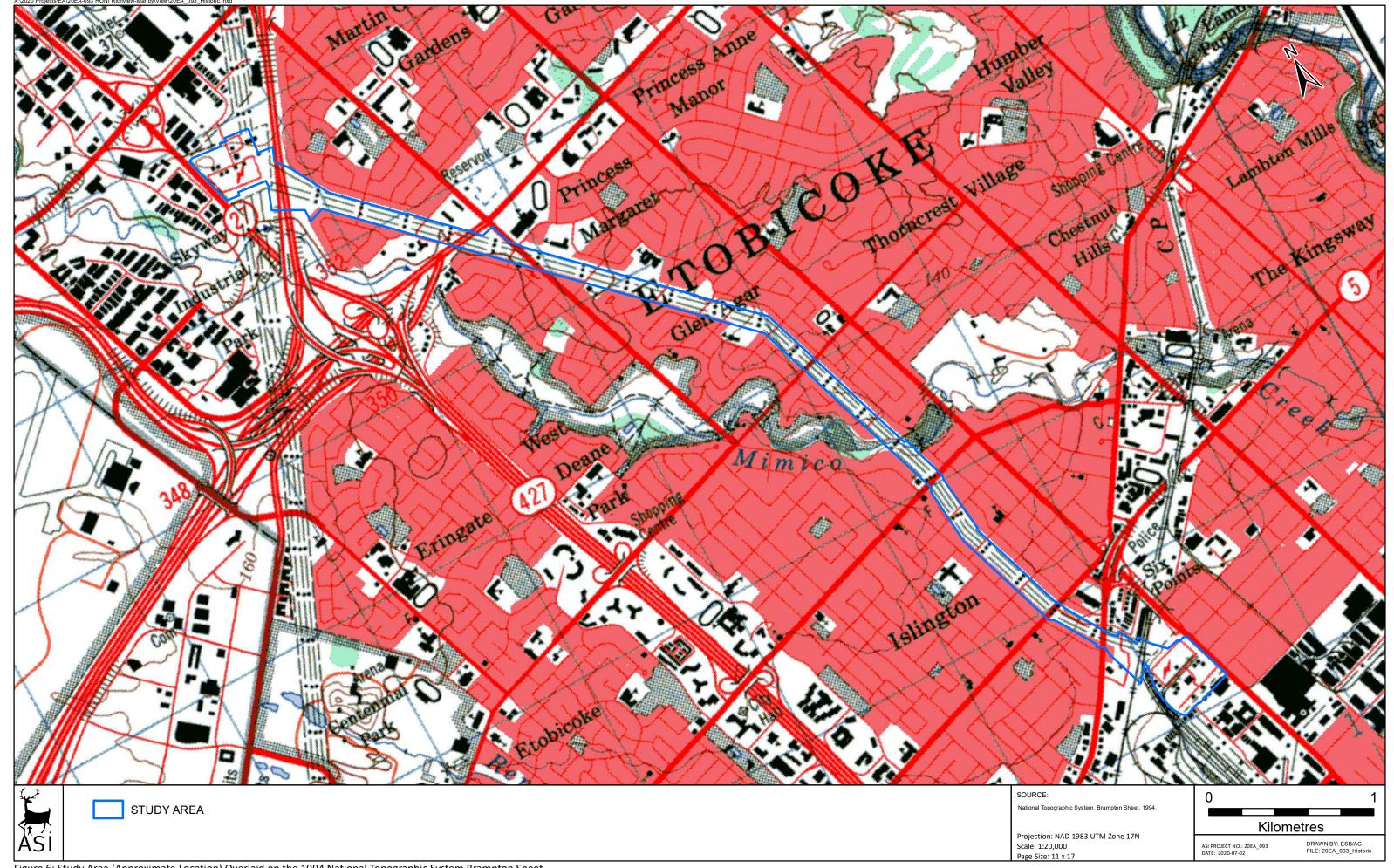


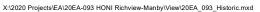
X:\2020 Pr

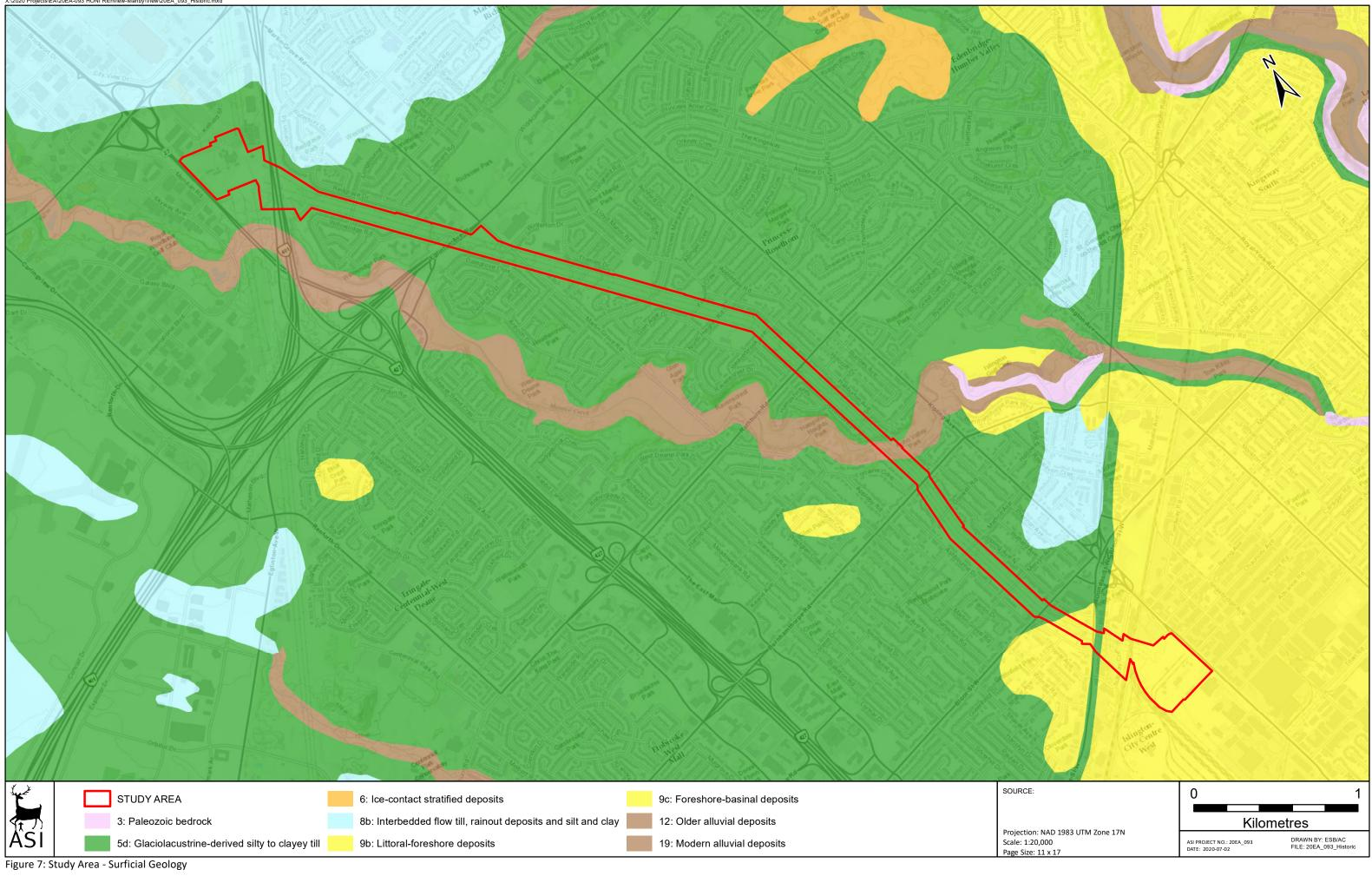
ects\EA\20EA-093 HONI Rid

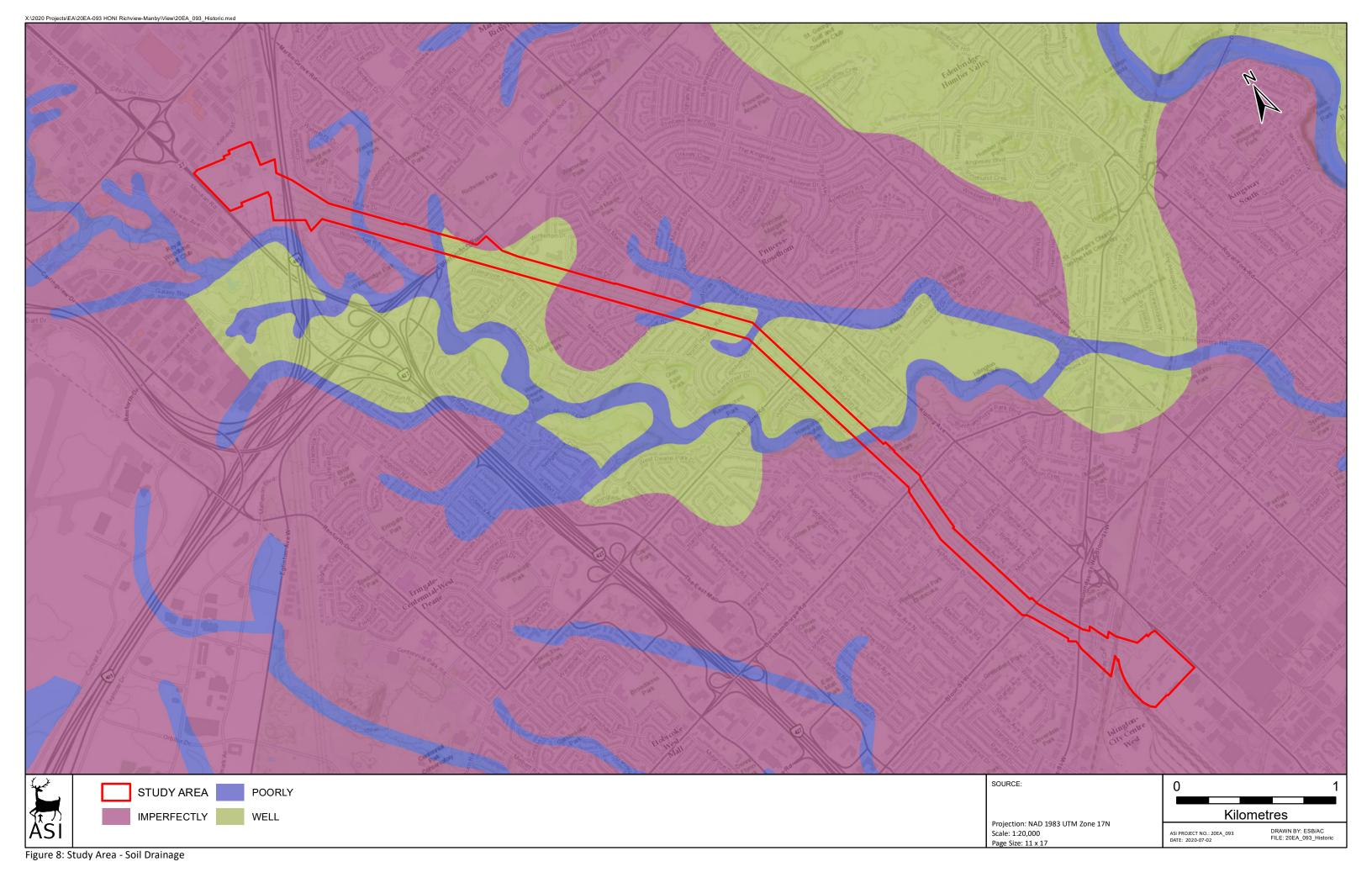
ew\20EA 093 Histori

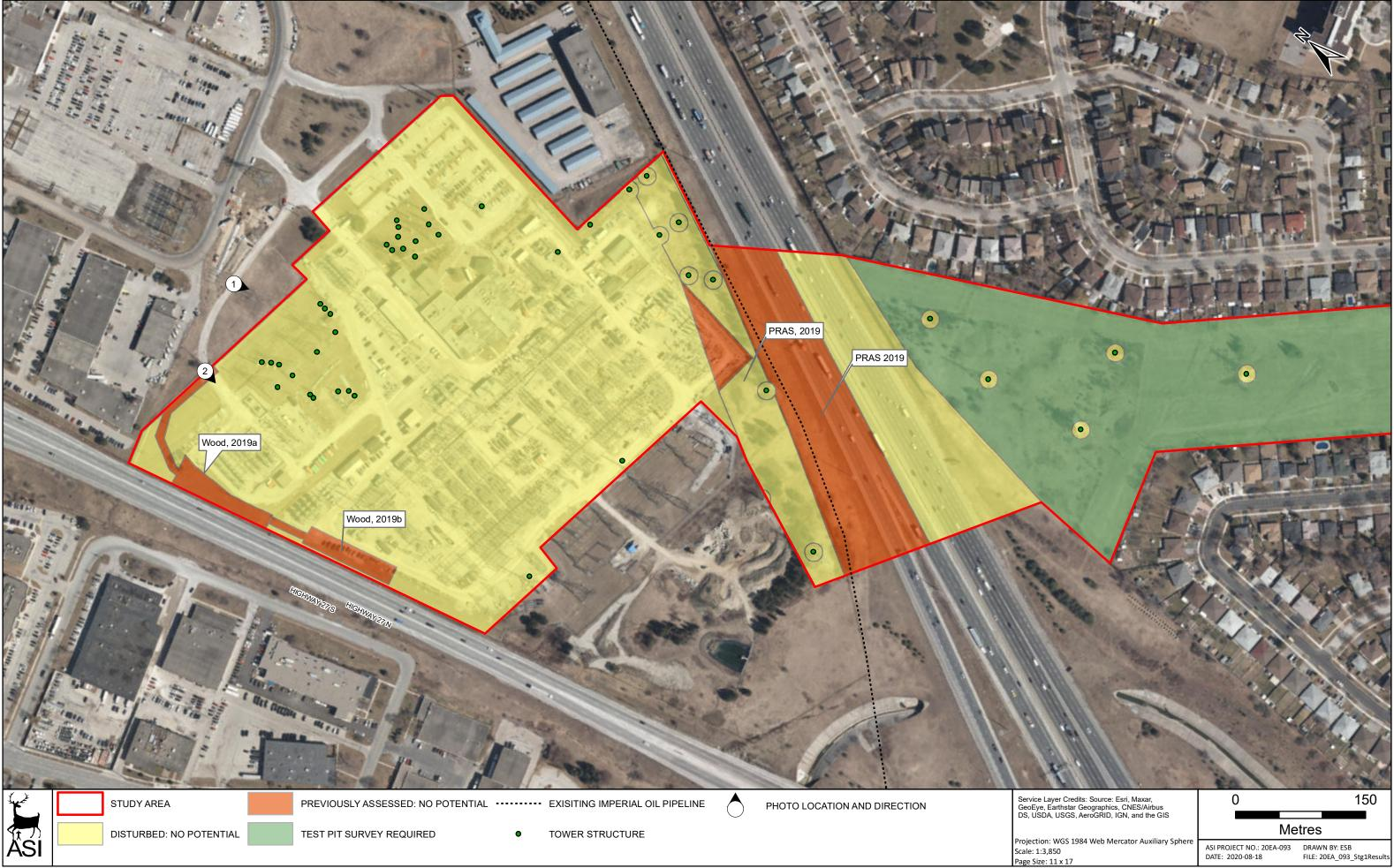




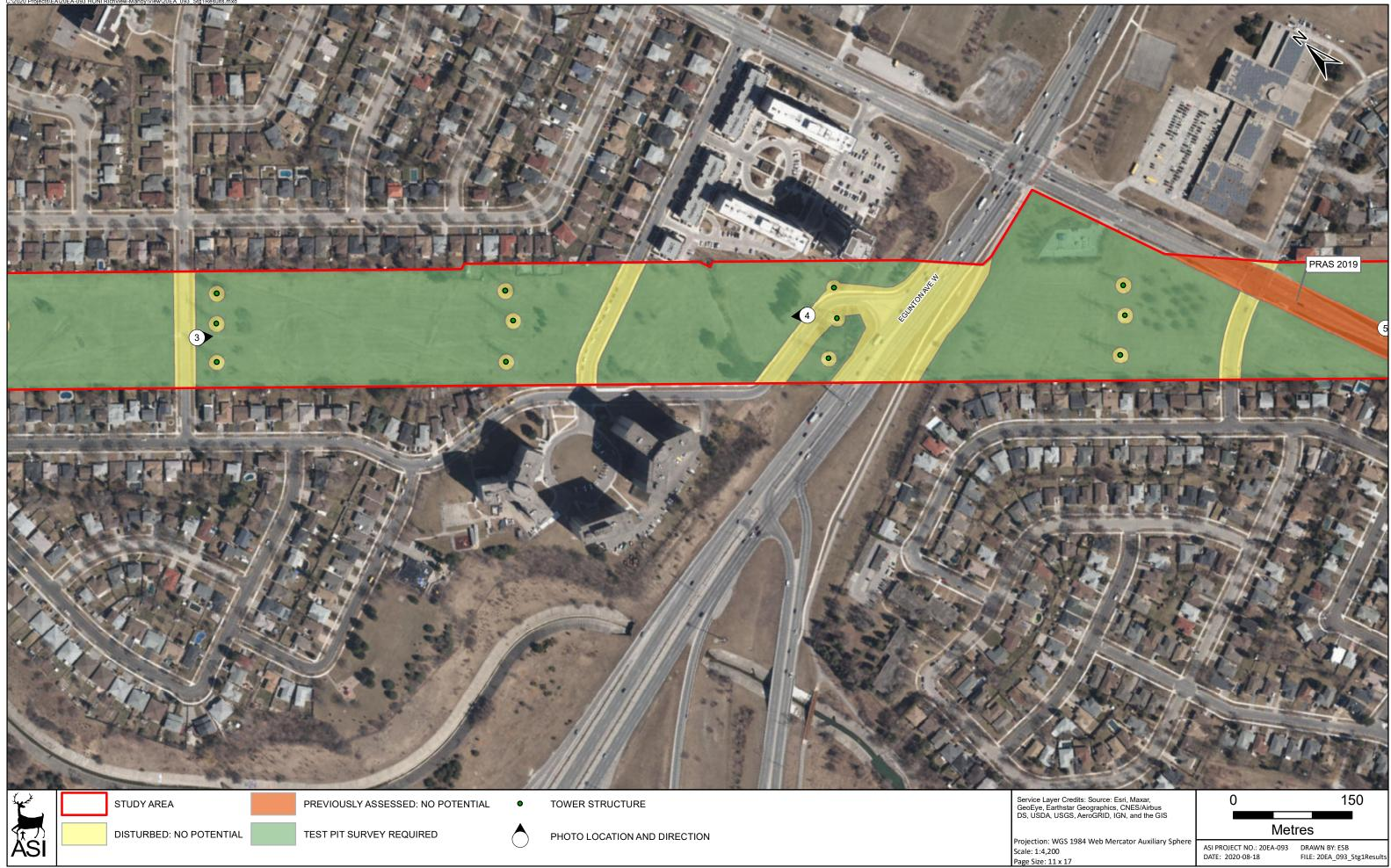








ASI PROJECT NO.: 20EA-093 DATE: 2020-08-18



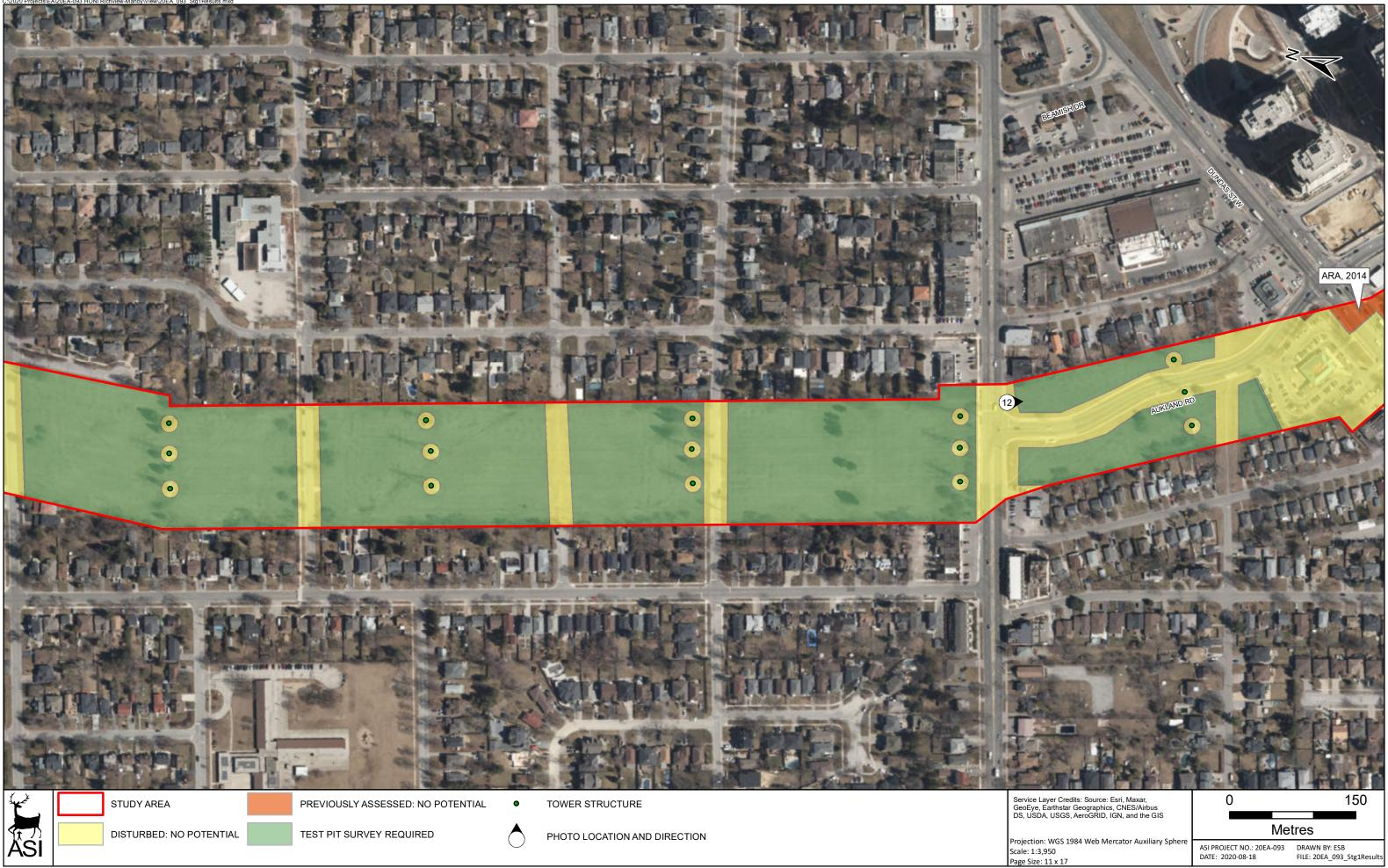
ASI PROJECT NO.: 20EA-093 DATE: 2020-08-18

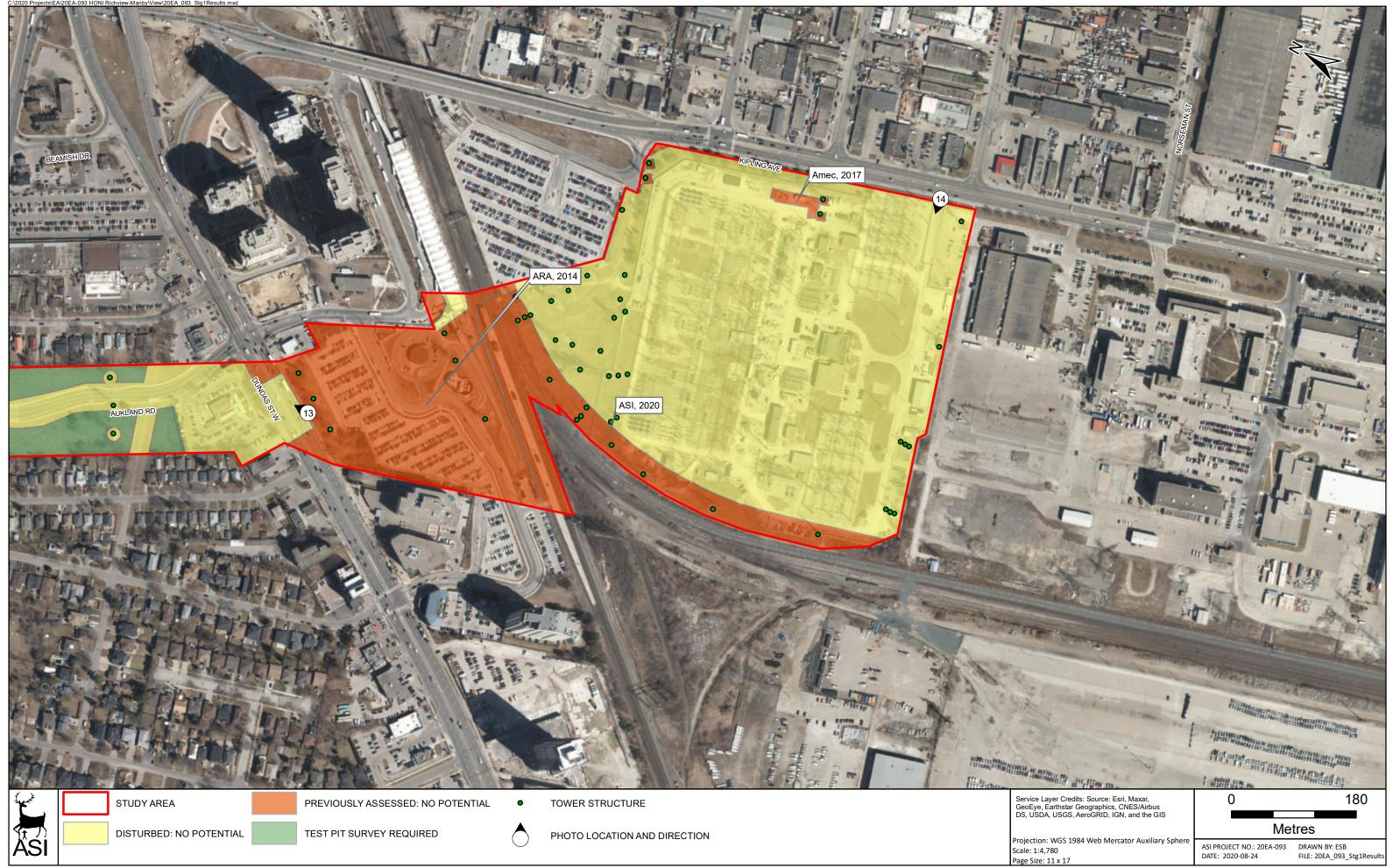


ASI PROJECT NO.: 20EA-093 DATE: 2020-08-18









8.0 IMAGES



Plate 1: Richview TS; Area is disturbed, no potential

Plate 2: Richview TS; Area is disturbed, no potential



Plate 3: View from Longbourne Drive; Grassed area requires Stage 2 test pit survey

Plate 4: View from Willowridge Road; Grassed area requires Stage 2 test pit survey



Plate 5: View from Martin Grove Road; Area requires Stage 2 test pit survey

Plate 6: View from Princess Margaret Boulevard; Area requires Stage 2 test pit survey



Plate 7: View from Rathburn Road; Grassed area requires Stage 2 test pit survey

Plate 8: View from trail; Area preceding and following slope requires Stage 2 test pit survey



Plate 9: View from trail; Area is sloped, no potential

Plate 10: View from trail showing creek; low and wet, no potential



Plate 11: View from Burnhamthrope Road; Area requires Stage 2 test pit survey

Plate 12: View from Bloor Street West; Grassed area requires Stage 2 test pit survey. ROW is disturbed, no potential



Plate 13: View from Dundas Street West; Area is disturbed, no potential



Plate 14: View from Kipling Avenue; Area is disturbed, no potential

9.0 APPENDIX A: HISTORICAL IMAGERY



Image 1: 2005 Google Earth imagery Richview TS at Highway 401 showing Study Area disturbance

Appendix D2 Cultural Heritage Checklist





Ministry of Tourism, Culture and Sport

Programs & Services Branch 401 Bay Street, Suite 1700 Toronto ON M7A 0A7

Criteria for Evaluating Potential for Built Heritage Resources and Cultural Heritage Landscapes A Checklist for the Non-Specialist

The purpose of the checklist is to determine:

- if a property(ies) or project area:
 - is a recognized heritage property
 - may be of cultural heritage value
- it includes all areas that may be impacted by project activities, including but not limited to:
 - the main project area
 - temporary storage
 - staging and working areas
 - temporary roads and detours

Processes covered under this checklist, such as:

- Planning Act
- Environmental Assessment Act
- Aggregates Resources Act
- Ontario Heritage Act Standards and Guidelines for Conservation of Provincial Heritage Properties

Cultural Heritage Evaluation Report (CHER)

If you are not sure how to answer one or more of the questions on the checklist, you may want to hire a qualified person(s) (see page 5 for definitions) to undertake a cultural heritage evaluation report (CHER).

The CHER will help you:

- identify, evaluate and protect cultural heritage resources on your property or project area
- · reduce potential delays and risks to a project

Other checklists

Please use a separate checklist for your project, if:

- you are seeking a Renewable Energy Approval under Ontario Regulation 359/09 separate checklist
- your Parent Class EA document has an approved screening criteria (as referenced in Question 1)

Please refer to the Instructions pages for more detailed information and when completing this form.

Project or Property Name Richview Transformer Station to Manby Transformer Station Transmission Reinforcer	nent		
Project or Property Location (upper and lower or single tier municipality) Transmission Corridor between Richview Transformer Station (TS) and Manby TS, Et	obicoke ON		
Proponent Name Hydro One Networks Inc.			
Proponent Contact Information Jennifer Trotman, Environmental Planner - jennifer.trotman@hydroone.com			
Screening Questions			
1. Is there a pre-approved screening checklist, methodology or process in place?	Ye	es No	
If Yes, please follow the pre-approved screening checklist, methodology or process.			
If No, continue to Question 2.			
Part A: Screening for known (or recognized) Cultural Heritage Value			
2. Has the property (or project area) been evaluated before and found not to be of cultural he	Ye ritage value?	es No	
If Yes, do not complete the rest of the checklist.			
The proponent, property owner and/or approval authority will:			
summarize the previous evaluation and			
 add this checklist to the project file, with the appropriate documents that demonstrate a cultural heritage evaluation was undertaken 			
The summary and appropriate documentation may be:			
submitted as part of a report requirement			
 maintained by the property owner, proponent or approval authority 			
If No, continue to Question 3.			
	Ye	es No	
3. Is the property (or project area):			
 a. identified, designated or otherwise protected under the Ontario Heritage Act as bein value? 	ng of cultural heritage		
b. a National Historic Site (or part of)?			
c. designated under the Heritage Railway Stations Protection Act?			
d. designated under the <i>Heritage Lighthouse Protection Act?</i>			
e. identified as a Federal Heritage Building by the Federal Heritage Buildings Review			
 f. located within a United Nations Educational, Scientific and Cultural Organization (U Heritage Site? 			
If Yes to any of the above questions, you need to hire a qualified person(s) to undertake:			
 a Cultural Heritage Evaluation Report, if a Statement of Cultural Heritage Value has prepared or the statement needs to be updated 	s not previously been		
If a Statement of Cultural Heritage Value has been prepared previously and if alterations or development are proposed, you need to hire a qualified person(s) to undertake:			
a Heritage Impact Assessment (HIA) – the report will assess and avoid, eliminate o	r mitigate impacts		
If No, continue to Question 4.			

i ai	(D. 30		Var	N
	D.		Yes	No
4.	Does	the property (or project area) contain a parcel of land that:		
	а.	is the subject of a municipal, provincial or federal commemorative or interpretive plaque?		✓
	b.	has or is adjacent to a known burial site and/or cemetery?		\checkmark
	С.	is in a Canadian Heritage River watershed?		\checkmark
	d.	contains buildings or structures that are 40 or more years old?		\checkmark
Par	t C: Of	ther Considerations		
			Yes	No
5.	Is ther	re local or Aboriginal knowledge or accessible documentation suggesting that the property (or project area)	:	
	a.	is considered a landmark in the local community or contains any structures or sites that are important in defining the character of the area?		 ✓
	b.	has a special association with a community, person or historical event?		\checkmark
	c.	contains or is part of a cultural heritage landscape?		\checkmark
		one or more of the above questions (Part B and C), there is potential for cultural heritage resources on the r within the project area.		
Υοι	u need	to hire a qualified person(s) to undertake:		
	•	a Cultural Heritage Evaluation Report (CHER)		
		erty is determined to be of cultural heritage value and alterations or development is proposed, you need to lified person(s) to undertake:		
	•	a Heritage Impact Assessment (HIA) – the report will assess and avoid, eliminate or mitigate impacts		
	o to al perty.	l of the above questions, there is low potential for built heritage or cultural heritage landscape on the		
The	e propo	nent, property owner and/or approval authority will:		
	•	summarize the conclusion		
	•	add this checklist with the appropriate documentation to the project file		
The	e summ	nary and appropriate documentation may be:		
	•	submitted as part of a report requirement e.g. under the <i>Environmental Assessment Act, Planning Act</i> processes		

• maintained by the property owner, proponent or approval authority

Potontial Cultural Haritago Valu

-

D. C.

Please have the following available, when requesting information related to the screening questions below:

- a clear map showing the location and boundary of the property or project area
 - large scale and small scale showing nearby township names for context purposes
- the municipal addresses of all properties within the project area
- the lot(s), concession(s), and parcel number(s) of all properties within a project area

For more information, see the Ministry of Tourism, Culture and Sport's <u>Ontario Heritage Toolkit</u> or <u>Standards and Guidelines for</u> <u>Conservation of Provincial Heritage Properties</u>.

In this context, the following definitions apply:

- qualified person(s) means individuals professional engineers, architects, archaeologists, etc. having relevant, recent experience in the conservation of cultural heritage resources.
- **proponent** means a person, agency, group or organization that carries out or proposes to carry out an undertaking or is the owner or person having charge, management or control of an undertaking.

1. Is there a pre-approved screening checklist, methodology or process in place?

An existing checklist, methodology or process may already be in place for identifying potential cultural heritage resources, including:

- one endorsed by a municipality
- an environmental assessment process e.g. screening checklist for municipal bridges
- one that is approved by the Ministry of Tourism, Culture and Sport (MTCS) under the Ontario government's <u>Standards & Guidelines for Conservation of Provincial Heritage Properties</u> [s.B.2.]

Part A: Screening for known (or recognized) Cultural Heritage Value

2. Has the property (or project area) been evaluated before and found not to be of cultural heritage value?

Respond 'yes' to this question, if all of the following are true:

A property can be considered not to be of cultural heritage value if:

- a Cultural Heritage Evaluation Report (CHER) or equivalent has been prepared for the property with the advice of a qualified person and it has been determined not to be of cultural heritage value and/or
- the municipal heritage committee has evaluated the property for its cultural heritage value or interest and determined that the property is not of cultural heritage value or interest

A property may need to be re-evaluated, if:

- there is evidence that its heritage attributes may have changed
- new information is available
- the existing Statement of Cultural Heritage Value does not provide the information necessary to manage the property
- the evaluation took place after 2005 and did not use the criteria in Regulations 9/06 and 10/06

Note: Ontario government ministries and public bodies [prescribed under Regulation 157/10] may continue to use their existing evaluation processes, until the evaluation process required under section B.2 of the Standards & Guidelines for Conservation of Provincial Heritage Properties has been developed and approved by MTCS.

To determine if your property or project area has been evaluated, contact:

- the approval authority
- the proponent
- the Ministry of Tourism, Culture and Sport
- 3a. Is the property (or project area) identified, designated or otherwise protected under the *Ontario Heritage Act* as being of cultural heritage value e.g.:
- i. designated under the Ontario Heritage Act
 - individual designation (Part IV)
 - part of a heritage conservation district (Part V)

Individual Designation – Part IV

A property that is designated:

- by a municipal by-law as being of cultural heritage value or interest [s.29 of the Ontario Heritage Act]
- by order of the Minister of Tourism, Culture and Sport as being of cultural heritage value or interest of provincial significance [s.34.5]. Note: To date, no properties have been designated by the Minister.

Heritage Conservation District – Part V

A property or project area that is located within an area designated by a municipal by-law as a heritage conservation district [s. 41 of the Ontario Heritage Act].

For more information on Parts IV and V, contact:

- municipal clerk
- Ontario Heritage Trust .
- local land registry office (for a title search)

subject of an agreement, covenant or easement entered into under Parts II or IV of the Ontario Heritage Act ii.

An agreement, covenant or easement is usually between the owner of a property and a conservation body or level of government. It is usually registered on title.

The primary purpose of the agreement is to:

- preserve, conserve, and maintain a cultural heritage resource
- prevent its destruction, demolition or loss

For more information, contact:

- Ontario Heritage Trust for an agreement, covenant or easement [clause 10 (1) (c) of the Ontario Heritage Act]
- municipal clerk for a property that is the subject of an easement or a covenant [s.37 of the Ontario Heritage Act]
- local land registry office (for a title search)

iii. listed on a register of heritage properties maintained by the municipality

Municipal registers are the official lists - or record - of cultural heritage properties identified as being important to the community. Registers include:

- all properties that are designated under the Ontario Heritage Act (Part IV or V)
- properties that have not been formally designated, but have been identified as having cultural heritage value or interest to the community

For more information, contact:

- municipal clerk
- municipal heritage planning staff .
- municipal heritage committee

iv. subject to a notice of:

- intention to designate (under Part IV of the Ontario Heritage Act)
- a Heritage Conservation District study area bylaw (under Part V of the Ontario Heritage Act)

A property that is subject to a **notice of intention to designate** as a property of cultural heritage value or interest and the notice is in accordance with:

- section 29 of the Ontario Heritage Act
- section 34.6 of the Ontario Heritage Act. Note: To date, the only applicable property is Meldrum Bay Inn, Manitoulin Island. [s.34.6]

An area designated by a municipal by-law made under section 40.1 of the Ontario Heritage Act as a heritage conservation district study area.

For more information, contact:

- municipal clerk for a property that is the subject of notice of intention [s. 29 and s. 40.1]
- Ontario Heritage Trust

v. included in the Ministry of Tourism, Culture and Sport's list of provincial heritage properties

Provincial heritage properties are properties the Government of Ontario owns or controls that have cultural heritage value or interest.

The Ministry of Tourism, Culture and Sport (MTCS) maintains a list of all provincial heritage properties based on information provided by ministries and prescribed public bodies. As they are identified, MTCS adds properties to the list of provincial heritage properties.

For more information, contact the MTCS Registrar at registrar@mtc.gov.on.ca.

3b. Is the property (or project area) a National Historic Site (or part of)?

National Historic Sites are properties or districts of national historic significance that are designated by the Federal Minister of the Environment, under the *Canada National Parks Act*, based on the advice of the Historic Sites and Monuments Board of Canada.

For more information, see the National Historic Sites website.

3c. Is the property (or project area) designated under the Heritage Railway Stations Protection Act?

The *Heritage Railway Stations Protection Act* protects heritage railway stations that are owned by a railway company under federal jurisdiction. Designated railway stations that pass from federal ownership may continue to have cultural heritage value.

For more information, see the Directory of Designated Heritage Railway Stations.

3d. Is the property (or project area) designated under the Heritage Lighthouse Protection Act?

The *Heritage Lighthouse Protection Act* helps preserve historically significant Canadian lighthouses. The Act sets up a public nomination process and includes heritage building conservation standards for lighthouses which are officially designated.

For more information, see the Heritage Lighthouses of Canada website.

3e. Is the property (or project area) identified as a Federal Heritage Building by the Federal Heritage Buildings Review Office?

The role of the Federal Heritage Buildings Review Office (FHBRO) is to help the federal government protect the heritage buildings it owns. The policy applies to all federal government departments that administer real property, but not to federal Crown Corporations.

For more information, contact the Federal Heritage Buildings Review Office.

See a directory of all federal heritage designations.

3f. Is the property (or project area) located within a United Nations Educational, Scientific and Cultural Organization (UNESCO) World Heritage Site?

A UNESCO World Heritage Site is a place listed by UNESCO as having outstanding universal value to humanity under the Convention Concerning the Protection of the World Cultural and Natural Heritage. In order to retain the status of a World Heritage Site, each site must maintain its character defining features.

Currently, the Rideau Canal is the only World Heritage Site in Ontario.

For more information, see Parks Canada – World Heritage Site website.

Part B: Screening for potential Cultural Heritage Value

4a. Does the property (or project area) contain a parcel of land that has a municipal, provincial or federal commemorative or interpretive plaque?

Heritage resources are often recognized with formal plaques or markers.

Plaques are prepared by:

- municipalities
- provincial ministries or agencies
- federal ministries or agencies
- local non-government or non-profit organizations

For more information, contact:

- <u>municipal heritage committees</u> or local heritage organizations for information on the location of plaques in their community
- Ontario Historical Society's Heritage directory for a list of historical societies and heritage organizations
- Ontario Heritage Trust for a list of plaques commemorating Ontario's history
- Historic Sites and Monuments Board of Canada for a list of plaques commemorating Canada's history

4b. Does the property (or project area) contain a parcel of land that has or is adjacent to a known burial site and/or cemetery?

For more information on known cemeteries and/or burial sites, see:

- Cemeteries Regulations, Ontario Ministry of Consumer Services for a database of registered cemeteries
- Ontario Genealogical Society (OGS) to locate records of Ontario cemeteries, both currently and no longer in existence; cairns, family plots and burial registers
- Canadian County Atlas Digital Project to locate early cemeteries

In this context, adjacent means contiguous or as otherwise defined in a municipal official plan.

4c. Does the property (or project area) contain a parcel of land that is in a Canadian Heritage River watershed?

The Canadian Heritage River System is a national river conservation program that promotes, protects and enhances the best examples of Canada's river heritage.

Canadian Heritage Rivers must have, and maintain, outstanding natural, cultural and/or recreational values, and a high level of public support.

For more information, contact the Canadian Heritage River System.

If you have questions regarding the boundaries of a watershed, please contact:

- your conservation authority
- municipal staff

4d. Does the property (or project area) contain a parcel of land that contains buildings or structures that are 40 or more years old?

A 40 year 'rule of thumb' is typically used to indicate the potential of a site to be of cultural heritage value. The approximate age of buildings and/or structures may be estimated based on:

- · history of the development of the area
- fire insurance maps
- architectural style
- building methods

Property owners may have information on the age of any buildings or structures on their property. The municipality, local land registry office or library may also have background information on the property.

Note: 40+ year old buildings or structure do not necessarily hold cultural heritage value or interest; their age simply indicates a higher potential.

A building or structure can include:

- residential structure
- farm building or outbuilding
- industrial, commercial, or institutional building
- remnant or ruin
- engineering work such as a bridge, canal, dams, etc.

For more information on researching the age of buildings or properties, see the Ontario Heritage Tool Kit Guide <u>Heritage</u> <u>Property Evaluation</u>.

Part C: Other Considerations

5a. Is there local or Aboriginal knowledge or accessible documentation suggesting that the property (or project area) is considered a landmark in the local community or contains any structures or sites that are important to defining the character of the area?

Local or Aboriginal knowledge may reveal that the project location is situated on a parcel of land that has potential landmarks or defining structures and sites, for instance:

- buildings or landscape features accessible to the public or readily noticeable and widely known
- complexes of buildings
- monuments
- ruins

5b. Is there local or Aboriginal knowledge or accessible documentation suggesting that the property (or project area) has a special association with a community, person or historical event?

Local or Aboriginal knowledge may reveal that the project location is situated on a parcel of land that has a special association with a community, person or event of historic interest, for instance:

- Aboriginal sacred site
- traditional-use area
- battlefield
- birthplace of an individual of importance to the community

5c. Is there local or Aboriginal knowledge or accessible documentation suggesting that the property (or project area) contains or is part of a cultural heritage landscape?

Landscapes (which may include a combination of archaeological resources, built heritage resources and landscape elements) may be of cultural heritage value or interest to a community.

For example, an Aboriginal trail, historic road or rail corridor may have been established as a key transportation or trade route and may have been important to the early settlement of an area. Parks, designed gardens or unique landforms such as waterfalls, rock faces, caverns, or mounds are areas that may have connections to a particular event, group or belief.

For more information on Questions 5.a., 5.b. and 5.c., contact:

- Elders in Aboriginal Communities or community researchers who may have information on potential cultural heritage resources. Please note that Aboriginal traditional knowledge may be considered sensitive.
- municipal heritage committees or local heritage organizations
- Ontario Historical Society's "<u>Heritage Directory</u>" for a list of historical societies and heritage organizations in the province

An internet search may find helpful resources, including:

- historical maps
- historical walking tours
- municipal heritage management plans
- cultural heritage landscape studies
- municipal cultural plans

Information specific to trails may be obtained through Ontario Trails.

Appendix D3 Visual Impact Assessment





HYDRO ONE NETWORKS INC.

Etobicoke Greenway Project (Richview TS to Manby TS)

Visual Impact Assessment

Table of Contents

1.0	Introdu	uction	1			
	1.1	Role of Visual Impact Assessment in the Environmental Assessment	1			
	1.2	Scope of the Visual Assessment	3			
	1.3	Overview of Report Contents	3			
2.0	Metho	ds of Assessment	4			
	2.1	Study Area	4			
	2.2	Data Collection	4			
	2.3	Method of Analysis	4			
3.0	Existing	g Conditions	6			
	3.1	Regional Context	6			
	3.1.1	Study Area Characteristics				
	3.2					
	-	Overview of Visual Landscape				
4.0	Potenti	tial Effects	8			
	4.1	Viewer Visibility Mapping	9			
	4.2	Visual Simulations	12			
5.0	Mitigat	tion Measures	15			
6.0	Conclus	ision	16			
	Figures	S				
	Figure 2	1: Project Location	2			
	Figure 2	2: Visual Study Area	5			
	Figure 3	3: Visibility Mapping 1	9			
	Figure 4	4: Visibility Mapping 2	10			
	Figure 5	Figure 5: Visibility Mapping 311				
	Figure 6	Figure 6: Visibility Simulation: Longbourne Drive Looking South12				
	Figure 7	Figure 7: Visibility Simulation: Martin Grove Looking South13				
	Figure 8	Figure 8: Visibility Simulation: Rathburn Road Looking South14				
	Referer	nces				





1.0 Introduction

Hydro One Networks Inc. (Hydro One) is proposing a rebuild of a non-energized double-circuit 115 kilovolt (kV) transmission line into a double-circuit energized 230 kV line ("the Project"). This 6.5 kilometre (km) line is located on the east side of an existing hydro corridor that extends between the Richview and Manby Transformer Stations (TS) in Etobicoke, Ontario.

The proposed Project has been subject to the Class Environmental Assessment for Minor Transmission Facilities (Hydro One, 2022), an approved planning process under the Environmental Assessment Act (EAA).

This memo presents the results of a Visual Impact Assessment (VIA) of the proposed transmission line and towers between Manby TS and Richview TS, based on the results from a 2022 site survey and Geographic Information System (GIS) 3D analysis. The VIA includes a summary of potential visual impacts and recommended mitigation measures.

1.1 Role of Visual Impact Assessment in the Environmental Assessment

In this VIA of the proposed transmission line, the analysis focuses on the predicted net environmental effects which the Project may have on the visual environment.

The primary objective of this assessment is to address the requirements of Section 6.1(2)(c) and (d) of the EAA, as it pertains to the visual environment; specifically:

- a) a description of,
 - i. the environment that will be affected or that might reasonably be expected to be affected, directly or indirectly,
 - ii. the effects that will be caused or that might reasonably be expected to be caused to the environment,
 - iii. the actions necessary or that may reasonably be expected to be necessary to prevent, change, mitigate or remedy the effects upon or the effects that might reasonably be expected upon the environment,
 - iv. by the undertaking, the alternative methods of carrying out the undertaking and the alternatives to the undertaking; and,
- b) an evaluation of the advantages and disadvantages to the environment of the undertaking.

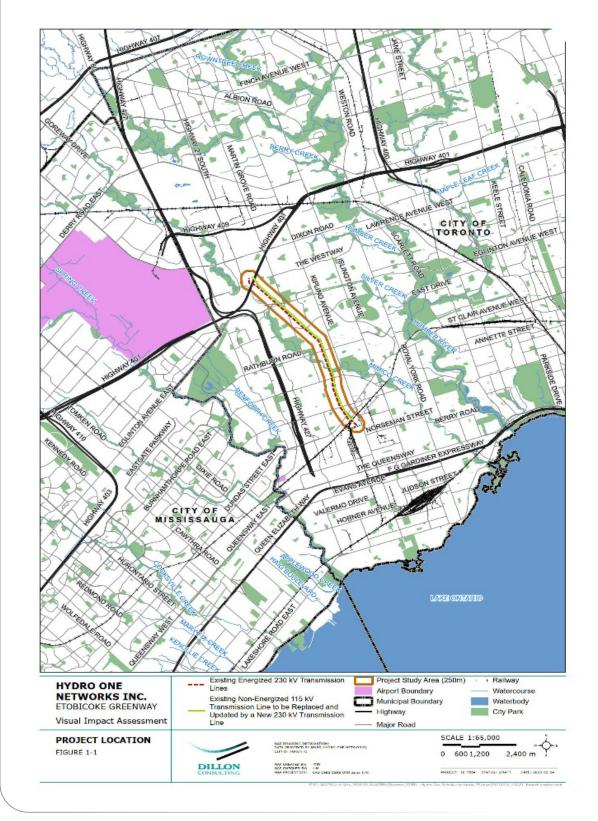
In order to meet these objectives, this VIA will:

- identify the change to visual resources and disturbance (if any) that may occur as a result of the Project;
- describe the baseline visual conditions;
- assess the overall significance of the anticipated net effects and,
- recommend proposed mitigation measures (if warranted) to reduce the visual impact of the Project.

Hydro One Networks Inc.



Figure 1: Project Location





1.2 Scope of the Visual Assessment

The scope of the VIA includes a careful review of background conditions and data collected in the field as well as a review of guidelines and policies. Guidelines and policies reviewed for this report include the following:

- Ministry of Environment and Climate Change Guidelines D1 Land Use Compatibility Guidelines (1995; accessed 2023);
- 2020 Provincial Policy Statement; and,
- City of Toronto Official Plan (2022).

As a result of these policies, visual resources and activities should be protected, where possible. The scope of this assessment is to examine the potential impacts of the Project on the visual environment.

1.3 Overview of Report Contents

This report describes the baseline visual environment in the area surrounding the Project and potential changes to the future environment due to the undertaking. The report consists of the following:

- Section 1 presents an introduction to the study, a description of the site, and the role and scope of the VIA;
- Section 2 describes the study methods for this assessment including: study areas, criteria and indicators, data collection and method analysis;
- Section 3 provides a description of the regional context and the existing visual conditions;
- Section 4 provides an assessment of the potential effects of the Project on the visual environment;
- Section 5 recommends mitigation measures to further minimize effects of the Project on the visual environment; and,
- Section 6 summarizes major conclusions and recommendations of the visual assessment.



2.0 Methods of Assessment

2.1 Study Area

The term "study area" refers to the areas where data was collected and the impact analysis was carried out. The 250 m study area is the Project Area as per the Environmental Study Report. For the purposes the VIA, a 1 km Visual Study Area, representing areas with a higher potential for visual impact, was also used.

2.2 Data Collection

Data for the VIA included a review of the following primary and secondary data sources:

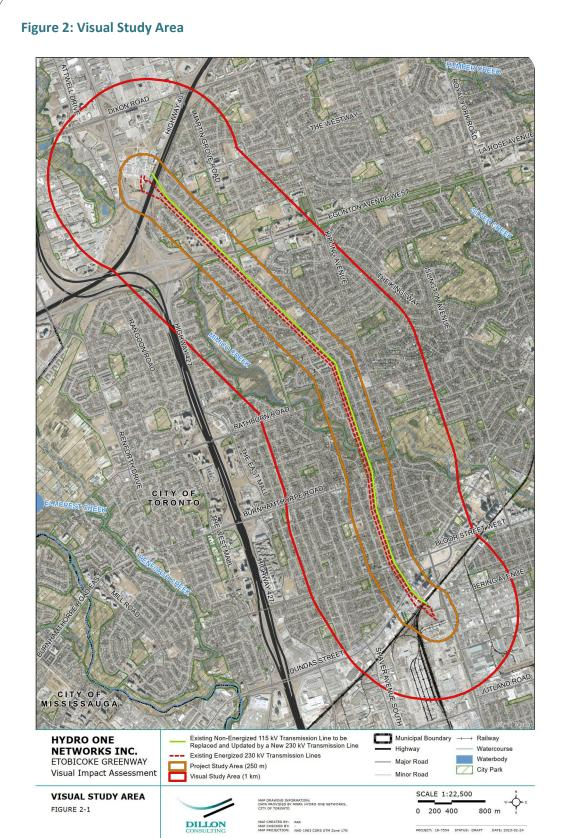
- On-site survey and photography in November 2022;
- Local, Provincial and Federal GIS data;
- Hydro One project GIS data;
- Ministry of Natural Resources and Forestry Ontario Digital Terrain Model and Ontario Digital Surface Model, acquired 2015; and,
- City of Toronto Open Data Portal, 2022.

2.3 Method of Analysis

In order to assess the visual impact of the proposed transmission line and towers on the study area, various methods of analysis were completed including:

- Prepare visibility mapping outwards from the Project footprint;
- Identify areas of concern through field visits, consultation and GIS analysis; and,
- Prepare visual simulations of existing and proposed conditions at street level.





2.0 Methods of Assessment 5

Hydro One Networks Inc.



3.0 **Existing Conditions**

This section provides a description of the existing visual environment within the 1 km visual study area.

3.1 Regional Context

Ontario is characterized by three ecozones; they are the Hudson Bay Lowlands, Ontario Shield and Mixedwood Plains. Southern Ontario, including the Project, is located within the Mixedwood Plains Ecozone. Within the Ecozone, the Project is located within the Lake Erie-Lake Ontario ecoregion (classified as ecoregion 7E). The ecoregion is described as having the greatest diversity of species found in Canada, despite being the most developed in terms of agricultural and urban land uses. The Project site is located within suburban Etobicoke, west of the City of Toronto. The study area sits within the Mimico Creek watershed which flows from Brampton to its mouth located along the shoreline of Lake Ontario.

3.1.1 Study Area Characteristics

Urban Fabric: The study area is dominated by single family dwellings along the length of the hydro corridor between Richview TS and Manby TS. The Hydro One Corridor bisects the residential neighbourhood with houses backing the corridor on both sides. The urban fabric is also composed of higher density multifamily dwellings along major roads such as Dundas Street West and Eglinton Avenue West. Other major roads include the Bloor Street West commercial corridor, Burnhamthorpe Road, Martin Grove Road and the Macdonald Cartier Freeway. There are several institutions within the study area, including schools and religious places of worship. Exceptions to the residential land uses within study area are the areas around Richview TS and Manby TS. North of the Macdonald-Cartier Freeway is Richview TS. The area has mainly commercial-industrial land uses. West of Richview TS is Royal Woodbine Golf Club and Toronto Pearson International Airport. South of Bloor Street West and the Kipling GO Station is Manby TS. The area also mainly consists of commercial-industrial land uses.

Urban Forest Canopy: The study area has a high percentage of urban forest canopy, which is attributed to the tree lined residential streets that make up a large portion of the study area's land use. Homes in this part of Etobicoke are well established so trees planted along streets and within properties are generally mature with full canopies. There is a large portion of deciduous trees and shrubs that makeup the canopy but mature coniferous trees can also be seen on some properties. Along with the residential properties there are also several parks, golf courses and Mimico Creek that are significant to the urban forest canopy.

Natural Heritage: Mimico Creek is a significant tributary of Lake Ontario, which flows from Brampton, to its mouth along the Humber Bay Shoreline. The study area is found within the Mimico Creek Watershed. The hydro corridor crosses Mimico Creek at a single point, west of Echo Valley Park. There are many amenities along the creek including parks connected by a municipal trail system. Parks along the Creek include Echo Valley Park, Hampshire Heights Park, Ravenscrest Park, West Deane Park and Willowridge Park. Although Mimico Creek is highly urbanized and is channelized at certain lengths, it still provides an important ecological function within the urban fabric. The creek has a significant riparian and forest edge that serve as habitat for many creatures as well as capture stormwater runoff from surrounding areas.



3.2 **Overview of Visual Landscape**



Image taken from Residential tower within study area. Extents of urban forest canopy can be seen, even in winter months when deciduous leaves have fallen. Hydro One Towers can be seen towering over the canopy from the high vantage point.

The landscape of the study area is predominantly suburban with single family dwellings. Most of the dwellings are 1 or 2 stories in height. The dense urban forest canopy and natural systems within the study area provides visual screening and visual interest in the suburban landscape. At street level, viewsheds are reduced because of the urban forest canopy. Within the study area there are areas with high density residential buildings, mainly along major corridors. These buildings are vantage points within the landscape as they tower over their surrounding elements. The commercial areas around the Richview TS and Manby TS are within more open areas with little to no vegetation.

Existing vertical elements also include traffic and light standards and existing transmission lines. Within the residential areas, existing trees and other vegetation offer substantial screening and view mitigation. The effect is reduced during winter months when the leaves have fallen, but the branching and structure of the trees also provide some view mitigation. Views are also more apparent along long open viewsheds such as roadways and corridors, as well as open areas such as open green space and industrial parks.



4.0 **Potential Effects**

The potential effects of the Project on the visual environment are assessed by generating visibility mapping to identify areas of land that have views within the 1 km visual study area. This approach uses GIS 3D analysis (ArcGIS Spatial Analyst) to build a viewshed of the proposed route, considering tower locations and a 3D model that represents surface features that may obstruct the visibility of the Project, such as buildings and tree canopies. Data on the various tower heights of the proposed towers, ranging between 142' to 182' along the corridor's length were also applied to the visibility mapping.

The results of the analysis yield a precise dataset, which is utilized to establish the visual context of the study area and identify any potential visual changes caused by the Project. These findings are presented as visibility maps in **Figures 3 through 5**. These figures show an increase in visibility from the proposed towers to the surrounding areas. The increased visibility shown on the maps is measured by calculating the differences between the existing 115 kV transmission line and the new 230 kV transmission line based on an average observer height of 1.5 meters. The proposed towers are set to the most recent digital surface and terrain data (LiDAR) from the Government of Ontario (2015) which enables accurate measurement of surface features that may block or obstruct visibility of the towers, such as tree canopy and high-rise buildings. It is important to note that some areas may have been built up since the capture of that data.

Visibility of the new 230 kv transmission line is greater because of the increased tower heights. New towers range from 142 to 182 feet, representing an approximate increase in height over the existing towers of 10 to 40 feet. It is noted that near Echo Valley Park the higher tower height is designed to allow the preservation of mature vegetation.

The greatest visual impact can be seen in areas with less obstruction to the human view, including open areas such as larger roadway openings, commercial-industrial areas and open parks. This includes areas around Manby TS and Richview TS, areas around institutions (e.g., Martingrove Collegiate Institute, Princess Margaret Junior High and John G Althouse Middle School) which have open fields adjacent to the transmission corridor, and around the Eglington Avenue West and Martin Grove Road intersection.

For residential areas immediately adjacent to the corridor and for those using the corridor, visibility impact will also increase because of the greater tower heights.

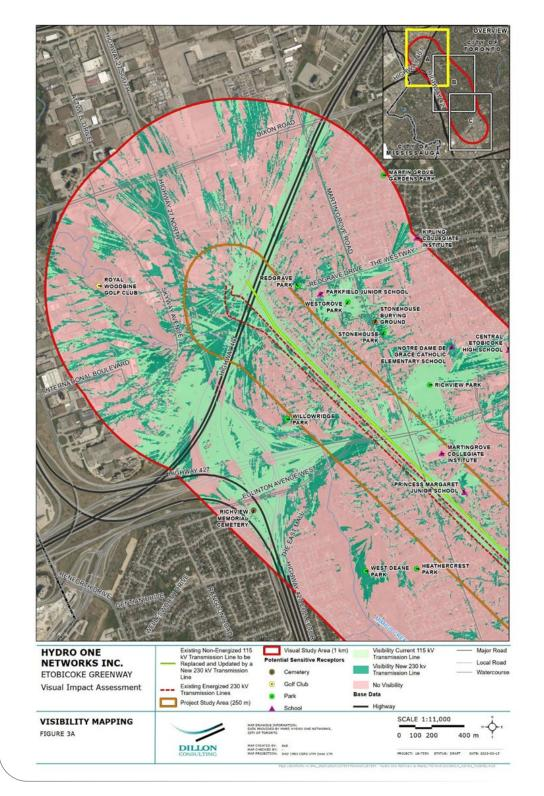
The proposed existing towers will also be larger at the base and in some locations the construction of these towers will result in the removal of existing vegetation within the transmission corridor that previously offered the viewer mitigation at a street level.

Figures 6 through 8 are before and after simulations of proposed towers at three sites; Longbourne Drive, Martin Grove Road and Rathburn Road. The visuals are based on on-site photography. The visual simulations illustrate the increase height of the proposed towers. Figure 5 (Longbourne Drive) and Figure 6 (Martin Grove Drive) show the 142 foot towers, while Figure 7 at Rathburn Road shows the 182 foot tower height beside the existing adjacent towers. The illustrations all depict vegetation removal and/or trimming in order to accommodate for the installation of the new towers. Residents adjacent to the corridor and those moving within the corridor or along intersecting roads will notice the change in the tower heights demonstrated by these simulations.



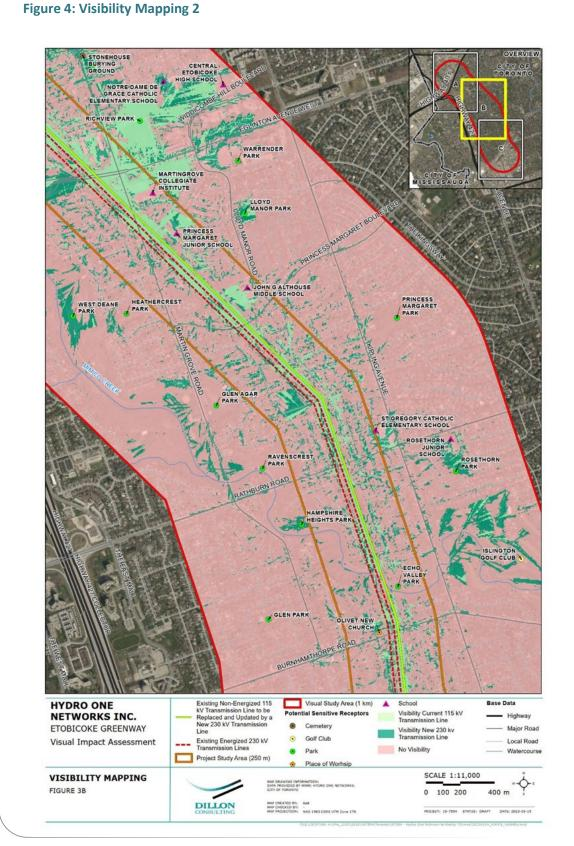
4.1 Viewer Visibility Mapping

Figure 3: Visibility Mapping 1





Hydro One Networks Inc.



Hydro One Networks Inc.



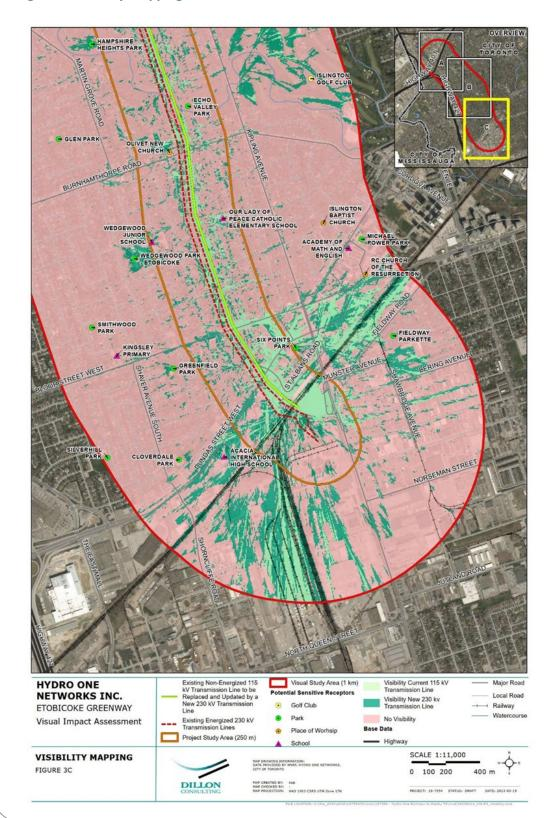



Figure 5: Visibility Mapping 3

Hydro One Networks Inc.




4.2 Visual Simulations

Figure 6: Visibility Simulation: Longbourne Drive Looking South



Fropsed Conditions








Proposed Conditions





Proposed Conditions

Hydro One Networks Inc.



5.0 Mitigation Measures

While the urban forest canopy within the study area offers great visual mitigation to the transmission corridor, the proposed rebuilt line and significantly taller towers will result in a greater visibility for the surrounding areas. Although the towers will have a greater visibility, the impact is reduced because the proposed rebuilt line will be constructed within an existing transmission corridor, adjacent to existing towers and lines.

Hydro One will be adding naturalize meadows and pollinator plantings at key locations within the corridor. These low plantings can offer residents and the surrounding community visual interest helping to draw attention away from the towers as well as adding biodiversity to the area. Hydro One may also choose to plant vegetation screening to in some instances. Should plantings occur, the most effective screening is plantings at the lot level, as close to the sensitive receptor as possible. When selecting plant material, there should be consideration for species with visual screen potential. Deciduous trees will lose leaves in winter and their ability to mitigate views will be reduced. The architecture of the species including branching and canopy density will also impact visual mitigation. Species with multi-seasonal visual interest characteristics should also be considered. Native vegetation is preferred as they will thrive and grow better than specimens grown in a different geographic region.



6.0 Conclusion

Overall, the proposed upgrade of the 115 kv line between Richview TS and Manby TS to the new 230 kv double circuit transmission line results in a greater visibility to the surrounding areas.

When at street level in the surrounding community, the existing urban forest canopy offers mitigation of the view of the proposed rebuilt line especially at farther distances away from the transmission corridor. The proposed towers will be more visible within the corridor, immediately adjacent to the corridor, in open areas such as schools abutting the corridor, along roadways, and areas with commercial-industrial land uses with open vantages and minimal screening.

The tower bases will also have a larger footprint which will be noticed by people at a street level. Proposed naturalized meadows and pollinator plantings will assist in offering both visual interest and ecological benefit to the surrounding community.



References

Ministry of Environment and Climate Change. (1995). Guidelines D1: Land Use Compatibility Guidelines. Retrieved from <u>https://www.ontario.ca/laws/regulation/950285</u>

Government of Ontario. (2020). Provincial Policy Statement. Retrieved from <u>https://www.ontario.ca/laws/regulation/200097</u>

Gh3*. (2023). Proposed Tower 3D Model, Rhino 3dm.

City of Toronto. (2015). Official Plan. Retrieved from <u>https://www.toronto.ca/city-government/planning-development/planning-policy-research/official-plan/</u>

Government of Ontario. (2015). Ontario Digital Surface Model (LiDAR-derived). Retrieved from <u>https://geohub.lio.gov.on.ca/maps/mnrf::ontario-digital-surface-model-lidar-derived/</u>

Government of Ontario. (2015). Ontario Digital Terrain Model (LiDAR-derived). Retrieved from https://geohub.lio.gov.on.ca/maps/mnrf::ontario-digital-terrain-model-lidar-derived/

Government of Ontario. (2022). Ontario GeoHub. Retrieved from https://geohub.lio.gov.on.ca/

City of Toronto. (2022). Open Data Portal. Retrieved from <u>https://www.toronto.ca/city-government/data-research-maps/open-data/</u>

Toronto and Region Conservation Authority (TRCA). (2023). Etobicoke-Mimico Creek. Retrieved from https://trca.ca/conservation/watershed-management/etobicoke-mimico-creek/

Government of Ontario. (2023). Ecosystems in Ontario: Part 1 - Ecozones and Ecoregions. Retrieved from <u>https://www.ontario.ca/page/ecosystems-ontario-part-1-ecozones-and-ecoregions</u>

Government of Ontario. (2023). Forest Regions. Retrieved from <u>https://www.ontario.ca/page/forest-regions</u>



Appendix E1 Plant Species List



September 2018

Appendix A: Plant Species Observed in the Study Area

Scientific Name	Common Name	SARA ¹	ESA ²	SRank ³	Native	CC ⁴	CW ⁵
Alliaria petiolata	Garlic Mustard			SNA	Ν		0
Ambrosia artemisiifolia	Annual Ragweed			S5	Y	0	3
Amelanchier laevis	Smooth Serviceberry			S5	Y	5	5
Arctium minus	Common Burdock			SNA	Ν		5
Arisaema triphyllum	Jack-in-the-pulpit			S5	Y	5	-2
Aruncus dioicus	Common Goatsbeard			SNA	Ν		3
Asclepias syriaca	Common Milkweed			S5	Y	0	5
Barbarea vulgaris	Bitter Wintercress			SNA	Ν		0
Bromus inermis	Awnless Brome			SNA	Ν		5
Carya ovata	Shagbark Hickory			S5	Y	6	3
Cichorium intybus	Chicory			SNA	Ν		5
Cirsium arvense	Canada Thistle			SNA	Ν		3
Cirsium vulgare	Bull Thistle			SNA	Ν		4
Cornus racemosa	Gray Dogwood			S5	Y	2	-2
Cornus sericea ssp sericea	Red-osier Dogwood			S5	Y	2	-3
Dactylis glomerata	Orchard Grass			SNA	Ν		3
Daucus carota	Wild Carrot			SNA	Ν		5
Dipsacus laciniatus	Cut-leaf Teasel			SNA	Ν		5
Elaeagnus angustifolia	Russian Olive			SNA	Ν		4
Euonymus europaeus	European Euonymus			SNA	Ν		5
Fallopia japonica	Japanese Knotweed			SNA	Ν		3
Galium mollugo	Smooth Bedstraw			SNA	Ν		5
Geranium robertianum	Herb-Robert			S5	Ν		5
Geum aleppicum	Yellow Avens			S5	Y	2	-1
Glechoma hederacea	Ground Ivy			SNA	Ν		3



September 2018

Scientific Name	Common Name	SARA ¹	ESA ²	SRank ³	Native	CC ⁴	CW ⁵
Hesperis matronalis	Dame's Rocket			SNA	N		5
Juglans cinerea	Butternut	END	END	S3?	Y	6	2
Juglans nigra	Black Walnut			S4	Y	5	3
Juniperus virginiana	Eastern Red Cedar			S5	Y	4	3
Linaria vulgaris	Butter-and-eggs			SNA	Ν		5
Lonicera maackii	Amur Honeysuckle			SNA	Ν		5
Lonicera tatarica	Tartarian Honeysuckle			SNA	Ν		3
Lotus corniculatus	Garden Bird's-foot Trefoil			SNA	Ν		1
Lythrum salicaria	Purple Loosestrife			SNA	Ν		-5
Malus pumila	Common Apple			SNA	Ν		5
Matricaria discoidea	Pineapple-weed Chamomile			SE5	Ν		
Medicago lupulina	Black Medic			SNA	Ν		1
Melilotus albus	White Sweet-clover			SNA	Ν		3
Parthenocissus quinquefolia	Virginia Creeper			S4?	Y	6	1
Phalaris arundinacea	Reed Canary Grass			S5	Y	0	-4
Phleum pratense	Common Timothy			SNA	Ν		3
Picea glauca	White Spruce			S5	Y	6	3
Plantago lanceolata	English Plantain			SNA	Ν		0
Plantago major	Common Plantain			S5	Ν		-1
Poa pratensis ssp. pratensis	Kentucky Bluegrass			S5	Y	0	1
Populus balsamifera	Balsam Poplar			S5	Y	4	-3
Populus tremuloides	Trembling Aspen			S5	Y	2	0
Prunus virginiana	Choke Cherry			S5	Y	2	1
Quercus rubra	Northern Red Oak			S5	Y	6	3
Rhamnus cathartica	Common Buckthorn			SNA	Ν		3
Rhus hirta	Staghorn Sumac			S5	Y	1	5



September 2018

Scientific Name	Common Name	SARA ¹	ESA ²	SRank ³	Native	CC ⁴	CW ⁵
Robinia pseudoacacia	Black Locust			SNA	N		4
Rubus allegheniensis	Alleghany Blackberry or Common Blackberry			S5	Y	2	2
Rubus idaeus ssp. idaeus	Common Red Raspberry			SNA	Ν		5
Rubus illecebrosus	Strawberry Raspberry			SNA	Ν		
Rubus odoratus	Purple-flowering Raspberry			S5	Y	3	5
Solidago altissima ssp. altissima	Eastern Late Goldenrod			S5	Y	1	3
Solidago canadensis var. canadensis	Canada Goldenrod			S5	Y	1	3
Symphyotrichum lanceolatum ssp. lanceolatum	Panicled Aster			S5	Y	3	-3
Symphyotrichum novae-angliae	New England Aster			S5	Y	2	-3
Symphyotrichum pilosum var. pilosum	Old Field Aster			S5	Y	4	2
Taraxacum officinale	Common Dandelion			SNA	N		3
Thuja occidentalis	Eastern White Cedar			S5	Y	4	-3
Tilia americana	American Basswood			S5	Y	4	3
Trifolium pratense	Red Clover			SNA	Ν		2
Trifolium repens	White Clover			SNA	N		2
Typha angustifolia	Narrow-leaved Cattail			SNA	Y	3	-5
Ulmus americana	American Elm			S5	Y	3	-2
Viburnum lentago	Nannyberry			S5	Y	4	-1
Vicia cracca	Tufted Vetch			SNA	N		5
Vitis riparia	Riverbank Grape			S5	Y	0	-2

¹ Federal Species at Risk Act (2002).

² Provincial Endangered Species Act (2007).

³ Provincial Conservation Ranking (SRank).



September 2018

⁴ Coefficient of Conservation: Each native taxon is assigned a rank of 0 to 10 ("coefficient of conservatism") based on its degree of fidelity to a range of synecological parameters. Plants found in a wide variety of plant communities, including disturbed sites, are assigned ranks of 0 to 3. Taxa that typically are associated with a specific plant community, but tolerate moderate disturbance, are assigned ranks of 4 to 6. Rankings of 7 to 8 were applied to those taxa associated with a plant community in an advanced successional stage that has undergone minor disturbance. Those plants with high degrees of fidelity to a narrow range of synecological parameters are assigned a value of 9 to 10.

⁵ Coefficient of Wetness: The wetness index gives an indication of where plant species are typically found. A wetness value (coefficient of wetness) between -5 and 5. A value of -5 was assigned to Obligate Wetland (OBL) species and a value of 5 to Obligate Upland species (UPL), with intermediate values assigned to the remaining categories.



Appendix E2 Tree Inventory



The following tree inventory was completed by Dillon Consulting in 2018. Since this time, Hydro One has updated the forestry data based on field work conducted during the summer of 2022. It is noted that Hydro One conducts maintenance in all its corridors and some tree removals may have taken place since the 2018 inventory was completed, or differences in classification of vegetation for maintenance and operational purposes may cause specific vegetation assessments to vary.

2Creen AshFraxinus pernsylvanica388814 YesDead3Norway MapleAcer platanoides ssp. Monilijera2113 NoFair4Plains CottonwoodPopulus deltoides ssp. Monilijera2113 NoFair6Manitoba MapleAcer negundo2913 NoFair7Norway MapleAcer negundo2015 NoFair8Manitoba MapleAcer negundo3013 NoGood10 Norway MapleAcer platanoides3812 NoGood11 Norway MapleAcer platanoides3013 NoGood12 Uttle-leaf LindenTila cordata2912 NoGood13 Norway MapleAcer platanoides4015 NoGood14 White SpracePicea glaca2912 NoGood15 Norway MapleAcer platanoides5016 NoGood16 Norway MapleAcer platanoides5015 NoGood17 Uttle-leaf LindenTila cordata3514 NoGood18 Norway MapleAcer platanoides5015 NoGood19 Norway MapleAcer platanoides5015 NoGood19 Norway MapleAcer platanoides5015 NoGood19 Norway MapleAcer platanoides5015 NoGood19 Norway MapleAcer platanoides5015 NoGood20 Norway MapleAcer platanoides5015 NoGood21 White SpracePi	Tree ID	Common Name	Scientific Name	DBH (cm) Heig	ht (m) Hazard	Condition
4Plains CottonwoodPaguus detroides ssp. Monilifera2113NoFair5Manitoba MapleAcer negundo2913NoFair7Norway MapleAcer negundo5015NoFair8Manitoba MapleAcer negundo5015NoFair9Norway MapleAcer platanoides3812NoGood11Little-leaf LindenTilia cordata2913NoGood12Little-leaf LindenTilia cordata2912NoGood13Norway MapleAcer platanoides4015NoGood14White SprucePice a glouca2912NoGood15Norway MapleAcer platanoides4416NoGood16Norway MapleAcer platanoides5016NoGood17Little-leaf LindenTilia cordata3514NoGood18Norway MapleAcer platanoides5016NoGood19Norway MapleAcer platanoides5016NoGood20Norway MapleAcer platanoides5016NoGood21Nortle SprucePicea glouca4515NoGood22White SprucePicea glouca4515NoGood23White SprucePicea glouca2514NoFair24	2	Green Ash	Fraxinus pennsylvanica	38	14 Yes	Dead
5 Manitoba Maple Acer negundo 45 14 No Fair 6 Manitoba Maple Acer negundo 29 13 No Fair 8 Manitoba Maple Acer negundo 50 15 No Fair 9 Norway Maple Acer platanoides 38 12 No Fair 10 Norway Maple Acer platanoides 30 13 No Good 11 Little-laf Linden Tilia cordata 29 12 No Good 12 Little-laf Linden Tilia cordata 29 12 No Good 13 Norway Maple Acer platanoides 40 15 No Good 14 White Spruce Picea glatanoides 44 16 No Good 15 Norway Maple Acer platanoides 50 15 No Excellent 16 Norway Maple Acer platanoides 50 16 No Excellent 18 Norway Maple Acer platanoides 50 16 No Excellent 20 Norway Maple Acer platanoides 50 15 No Excellent 21 Norway Maple Acer platanoides 50 16 No Excellent 22 Norway Maple	3	Norway Maple	Acer platanoides	22	13 No	Fair
6 Manitoba MapleAcer negundo2913 NoFair7 Norway MapleAcer regundo5015 NoFair9 Norway MapleAcer reglatanoides3812 NoGood10 Norway MapleAcer platanoides3013 NoGood11 Little-leaf LindenTilia cordota4516 NoGood12 Little-leaf LindenTilia cordota2912 NoGood13 Norway MapleAcer platanoides4015 NoGood14 White SprucePicea glouca2912 NoGood15 Little-leaf LindenTilia cordota3414 NoGood16 Norway MapleAcer platanoides4416 NoGood17 Little-leaf LindenTilia cordata3514 NoGood18 Norway MapleAcer platanoides5015 NoEood19 Norway MapleAcer platanoides5015 NoEood19 Norway MapleAcer platanoides5015 NoEood20 Norway MapleAcer platanoides5015 NoEood21 White SprucePicea glouca2215 NoGood22 White SprucePicea glouca2215 NoGood23 White SprucePicea glouca2215 NoFair24 Sippery ElmUlrus urbra2515 NoFair25 Norway MapleAcer negundo248 NoFair26 Plains CotonwoodPopulus detoides ssp. Monilifera2212 NoFair27 Manitoba Map	4	Plains Cottonwood	Populus deltoides ssp. Monilifera	21	13 No	Fair
7 Norway Maple Acer platanoides 22 12 No Fair 8 Manitoba Maple Acer platanoides 38 12 No Fair 9 Norway Maple Acer platanoides 38 12 No Good 11 Little-leaf Linden Tillo cordata 45 16 No Good 12 Little-leaf Linden Tillo cordata 29 12 No Good 13 Norway Maple Acer platanoides 40 15 No Good 14 White Spruce Picca glauca 29 12 No Good 15 Little-leaf Linden Tilic cordata 34 14 No Good 17 Little-leaf Linden Tilic cordata 35 14 No Good 18 Norway Maple Acer platanoides 50 15 No Excellent 20 Norway Maple Acer platanoides 50 15 No Excellent 21 White Spruce Picca glauca 42 15 No Good 22 White Spruce Picca glauca 22 15 No Good 23 White Spruce Picca glauca 22 12 No Fair 24 Sippery Elm Que g	5	Manitoba Maple	Acer negundo	45	14 No	Fair
8 Manitoba Maple Acer negundo 50 15 No Fair 9 Norway Maple Acer platanoides 38 12 No Godd 10 Norway Maple Acer platanoides 30 13 No Godd 11 Little-leaf Linden Tilic cordata 45 16 No Good 12 Little-leaf Linden Tilic cordata 29 12 No Good 13 Norway Maple Acer platanoides 40 15 No Good 14 White Spruce Picea glauca 29 12 No Good 15 Norway Maple Acer platanoides 44 16 No Good 16 Norway Maple Acer platanoides 50 16 No Good 17 Little-leaf Linden Tilic cordata 35 14 No Good 18 Norway Maple Acer platanoides 50 15 No Excellent 10 Norway Maple Acer platanoides 50 15 No Good 19 Norway Maple Acer platanoides 50 15 No Good 21 White Spruce Pice glauca 25 15 No Good 22 White Spruce Pice glau	6	Manitoba Maple	Acer negundo	29	13 No	Fair
9 Norway Maple Acer platanoides 38 12 No Fair 10 Norway Maple Acer platanoides 30 13 No Good 11 Little-last Linden Tilia cordata 29 12 No Good 13 Norway Maple Acer platanoides 40 15 No Good 14 White Spruce Picea glauca 29 12 No Good 15 Little-last Linden Tila cordata 34 14 No Good 16 Norway Maple Acer platanoides 44 16 No Good 17 Little-last Linden Tila cordata 35 14 No Good 18 Norway Maple Acer platanoides 50 16 No Excellent 20 Norway Maple Acer platanoides 50 16 No Excellent 21 White Spruce Picea glauca 42 15 No Good 22 White Spruce Picea glauca 42 15 No Good 23 White Spruce Picea glauca 25 15 No Good 24 Sinpery Elm Ulmus rubra <td< td=""><td>7</td><td>Norway Maple</td><td>Acer platanoides</td><td>22</td><td>12 No</td><td>Fair</td></td<>	7	Norway Maple	Acer platanoides	22	12 No	Fair
10Norway MapleAccr platanoides3013NoGood11Little-leaf LindenTilia cordata4516NoGood12Little-leaf LindenTilia cordata2912NoGood13Norway MapleAccr platanoides4015NoGood14White SprucePice glauca2912NoGood15Little-leaf LindenTilia cordata3414NoGood16Norway MapleAccr platanoides3015NoGood17Little-leaf LindenTilia cordata3514NoGood18Norway MapleAccr platanoides5015NoExcellent20Norway MapleAccr platanoides5015NoExcellent21White SprucePicea glauca4515NoGood22White SprucePicea glauca2915NoGood23White SprucePicea glauca2515NoGood24Shopey ElmUmus rubra2515NoGood25Norway MapleAccr negundo2114NoFair26Paintoba MapleAccr negundo2212NoFair25Norway MapleAccr negundo2111NoFair26Nanitoba MapleAccr negundo2212NoGood27Manitoba Maple <td>8</td> <td>Manitoba Maple</td> <td>Acer negundo</td> <td>50</td> <td>15 No</td> <td>Fair</td>	8	Manitoba Maple	Acer negundo	50	15 No	Fair
11Little-leaf LindenTilic cordata4516 NoGood12Little-leaf LindenTilic cordata2912 NoGood13Norway MapleAcer platnoides4015 NoGood14White SprucePice a glauca2912 NoGood15Little-leaf LindenTilic cordata3414 NoGood16Norway MapleAcer platnoides4416 NoGood18Norway MapleAcer platnoides5016 NoGood19Norway MapleAcer platnoides5016 NoExcellent20Norway MapleAcer platnoides5016 NoExcellent21White SprucePicea glauca4215 NoGood23White SprucePicea glauca2915 NoGood24SiprucePicea glauca2915 NoGood24SiprucePicea glauca2214 NoGood24SiprucePicea glauca2214 NoGood24SiprucePicea glauca5214 NoGood25Norway MapleAcer negundo7414 NoFair26Pinis CottonwoodPopulus deltoides sp. Monilifera2212 NoFair27Manitoba MapleAcer negundo248 NoFair28Manitoba MapleAcer negundo248 NoFair29Manitoba MapleAcer negundo2111 No<	9	Norway Maple	Acer platanoides	38	12 No	Fair
12Little-leaf LindenTilia cordata2912NoGood13Norway MapleAcer platanoides4015NoGood14White SprucePicea glauca2912NoGood15Little-leaf LindenTilia cordata3414NoGood17Little-leaf LindenTilia cordata3514NoGood18Norway MapleAcer platanoides5016NoExcellent20Norway MapleAcer platanoides5016NoExcellent21White SprucePicea glauca4215NoGood22White SprucePicea glauca2215NoGood23White SprucePicea glauca2214NoGood24Slippery ElmUlmus rubra2215NoFair25Norway MapleAcer platanoides5214NoGood26Plains CottonwoodPopulus deltoides ssp. Monilifera2212NoFair27Manitoba MapleAcer negundo5212NoFair28Manitoba MapleAcer negundo2111NoFair30Norway MapleAcer negundo2111NoFair31English Hybrid HawthornCratogas monogyna x punctata248NoFair32Manitoba MapleAcer negundo2111NoFair	10	Norway Maple	Acer platanoides	30	13 No	Good
13Norway MapleAcer platanoides4015NoGood14White SprucePicea glauca2912NoGood15Little-leaf LindenTilia cordata3414NoGood16Norway MapleAcer platanoides4416NoGood17Little-leaf LindenTilia cordata3514NoGood18Norway MapleAcer platanoides5015NoExcellent20Norway MapleAcer platanoides5015NoExcellent21White SprucePicea glauca4215NoGood22White SprucePicea glauca2915NoGood23White SprucePicea glauca2215NoFair25Norway MapleAcer platanoides5214NoGood24Stippery ElmUlmus rubra2515NoFair25Norway MapleAcer negundo7414NoFair26Plains CottonwoodPopulus deltoides ssp. Monilifera2212NoFair27Manitoba MapleAcer negundo248NoFair28Manitoba MapleAcer negundo2111NoFair30Norway MapleAcer negundo2212NoGood31English Hybrid HawthornCrateagus monogyna x punctata3112NoGood <td>11</td> <td>Little-leaf Linden</td> <td>Tilia cordata</td> <td>45</td> <td>16 No</td> <td>Good</td>	11	Little-leaf Linden	Tilia cordata	45	16 No	Good
14 White SprucePicea glauca2912 NoGood15 Little-leaf LindenTifia cordata3414 NoGood16 Norway MapleAcer platnoides4416 NoGood17 Little-leaf LindenTifia cordata3514 NoGood18 Norway MapleAcer platnoides5016 NoExcellent20 Norway MapleAcer platnoides5016 NoExcellent20 Norway MapleAcer platnoides5016 NoExcellent21 White SprucePicea glauca4515 NoGood22 White SprucePicea glauca2915 NoGood23 White SprucePicea glauca2015 NoGood24 Sippery ElmUlmus rubra2515 NoFair25 Norway MapleAcer negundo7414 NoFair26 Plains CottonwoodPopulus deltoides sp. Monilifera2212 NoFair29 Manitoba MapleAcer negundo248 NoFair29 Manitoba MapleAcer negundo2111 NoFair30 Norway MapleAcer negundo2111 NoFair31 Anitoba MapleAcer negundo2111 NoFair32 Manitoba MapleAcer negundo2212 NoGood34 White MulberryMorus alba3510 NoGood35 Little-leaf LindenTifia cordata3112 NoGood36 Crab AppleAcer negundo2212 NoGood37 Ornamental Honeysuc	12	Little-leaf Linden	Tilia cordata	29	12 No	Good
15Little-leaf LindenTilia cordata3414NoGood16Norway MapleAcer platanoides4416NoGood17Little-leaf LindenTila cordata3514NoGood18Norway MapleAcer platanoides5016NoExcellent20Norway MapleAcer platanoides5015NoExcellent21White SprucePicea glauca4515NoGood22White SprucePicea glauca4215NoGood23White SprucePicea glauca2515NoFair25Norway MapleAcer platanoides5214NoGood24Sippery ElmUlmus rubra2515NoFair25Norway MapleAcer negundo7414NoFair26Nanitoba MapleAcer negundo248NoFair29Manitoba MapleAcer negundo248NoFair30Norway MapleAcer negundo248NoFair31English Hybrid HawthornCrategus mongyna x punctata248NoFair32Manitoba MapleAcer negundo2111NoFair33White MulberryMorus alba2212NoGood34White MulberryMorus alba2212NoGood33Uhite-lea	13	Norway Maple	Acer platanoides	40	15 No	Good
16Norway MapleAcer platanoides4416NoGood17Little-leaf LindenTilla cordata3514NoGood18Norway MapleAcer platanoides5015NoExcellent20Norway MapleAcer platanoides5015NoExcellent21White SprucePicea glauca4515NoGood22White SprucePicea glauca4215NoGood23White SprucePicea glauca2915NoGood24Slippery ElmUlmus rubra2515NoGood25Norway MapleAcer platonoides5214NoFair26Pains CottonwoodPopulus deitoides ssp. Monilifera2212NoFair27Manitoba MapleAcer negundo7414NoFair28Manitoba MapleAcer negundo5212NoFair29Manitoba MapleAcer negundo2111NoFair30Norway MapleAcer negundo2111NoFair32Manitoba MapleAcer negundo2111NoGood34White MulberryMorus alba3510NoGood35Uther MulberryMorus alba3212NoGood36Crab AppleAcer negundo1211NoFair35Uther Mulbe	14	White Spruce	Picea glauca	29	12 No	Good
17Little-leaf LindenTilia cordata3514NoGood18Norway MapleAcer platanoides5015NoGood19Norway MapleAcer platanoides5015NoExcellent20Norway MapleAcer platanoides5015NoGood21White SprucePice a glauca4215NoGood22White SprucePice a glauca2915NoGood23White SprucePice a glauca2515NoGood24Slippery ElmUlmus rubra2515NoGood25Piains CottonwoodPopulus deltoides ssp. Monilifera2212NoFair27Manitoba MapleAcer negundo248NoFair28Manitoba MapleAcer negundo21NoFair29Manitoba MapleAcer negundo21NoFair30Norway MapleAcer negundo2111NoFair33White MulberryMorus alba3510NoGood34White MulberryMorus alba3212NoGood35Little-leaf LindenTilia cordata3112NoGood34White MulberryMorus alba208NoGood35JoneAcer negundo12NoGoodGood36Crab AppleMalus sargentii<	15	Little-leaf Linden	Tilia cordata	34	14 No	Good
18 Norway MapleAcer platanoides5016 NoGood19 Norway MapleAcer platanoides5015 NoExcellent20 Norway MapleAcer platanoides5016 NoExcellent21 White SprucePicea glauca4515 NoGood23 White SprucePicea glauca2915 NoGood24 Shipery ElmUlmus rubra2515 NoFair25 Norway MapleAcer platanoides5214 NoGood26 Plains CottonwoodPopulus deltoides ssp. Monilifera2212 NoFair27 Manitoba MapleAcer negundo248 NoFair28 Manitoba MapleAcer negundo248 NoFair29 Manitoba MapleAcer negundo248 NoFair30 Norway MapleAcer negundo248 NoFair31 English Hybrid HawthornCrataegus monogyna x punctata248 NoFair32 Manitoba MapleAcer negundo2111 NoFair33 White MulberryMorus alba3510 NoGood34 White MulberryMorus alba3212 NoGood35 Uttle-leaf LindenTilia cordata3112 NoGood36 Crab AppleMalus sargentii4012 NoGood37 Ornamental HoneysuckleLonicera chrysantha208 NoGood38 Norway MapleAcer negundo12 NoGoodGood39 Norway MapleAcer negundo12 NoGoodGood <td>16</td> <td>Norway Maple</td> <td>Acer platanoides</td> <td>44</td> <td>16 No</td> <td>Good</td>	16	Norway Maple	Acer platanoides	44	16 No	Good
19 Norway MapleAcer platanoides5015 NoExcellent20 Norway MapleAcer platanoides5016 NoExcellent21 White SprucePicea glauca4515 NoGood22 White SprucePicea glauca4215 NoGood23 White SprucePicea glauca2915 NoGood24 Slippery ElmUlmus rubra2515 NoFair25 Norway MapleAcer platanoides5214 NoGood26 Plains CottonwoodPopulus deltoides ssp. Monilifera2212 NoFair27 Manitoba MapleAcer negundo7414 NoFair28 Manitoba MapleAcer negundo248 NoFair30 Norway MapleAcer negundo2111 NoFair30 Norway MapleAcer negundo2111 NoFair31 English Hybrid HawthornCrataegus monagyna x punctata248 NoFair32 Manitoba MapleAcer negundo3510 NoGood34 White MulberryMorus alba3510 NoGood35Uttle-leaf LindenTilia cordata3112 NoGood36 Crab AppleMalus sargentii4012 NoGood37 Ornamental HoneysuckleLonicera chrysontha208 NoGood36 Crab AppleAcer negundo7012 NoGood37 Ornamental HoneysuckleAcer negundo7012 NoGood38 Uttle-leaf LindenTilia cordata3212 No <td>17</td> <td>Little-leaf Linden</td> <td>Tilia cordata</td> <td>35</td> <td>14 No</td> <td>Good</td>	17	Little-leaf Linden	Tilia cordata	35	14 No	Good
20 Norway MapleAcer platanoides5016 NoExcellent21 White SprucePicea glauca4515 NoGood22 White SprucePicea glauca2215 NoGood23 White SprucePicea glauca2915 NoGood24 Slippery ElmUlmus rubra2515 NoFair25 Norway MapleAcer platanoides5214 NoGood26 Plains CottonwoodPopulus deltoides ssp. Monilifera2212 NoFair27 Manitoba MapleAcer negundo7414 NoFair28 Manitoba MapleAcer negundo5212 NoFair29 Manitoba MapleAcer negundo5212 NoFair30 Norway MapleAcer negundo2111 NoFair32 Manitoba MapleAcer negundo2111 NoFair33 White MulberryMorus alba3510 NoGood34 White MulberryMorus alba3510 NoGood35 Crab AppleMalus sargentii4012 NoGood36 Crab AppleAcer negundo12016 NoFair37 Ornamental HoneysuckleLonicera chrysantha208 NoGood39 Norway MapleAcer platnoides2012 NoGood37 Ornamental HoneysuckleLonicera chrysantha208 NoGood39 Norway MapleAcer negundo12 NoFair41 Monitoba MapleAcer negundo12 NoFair41 Manitoba MapleAcer negundo <t< td=""><td>18</td><td>Norway Maple</td><td>Acer platanoides</td><td>50</td><td>16 No</td><td>Good</td></t<>	18	Norway Maple	Acer platanoides	50	16 No	Good
21White SprucePicea glauca4515NoGood22White SprucePicea glauca2915NoGood23White SprucePicea glauca2915NoFair24Slippery ElmUlmus rubra2515NoFair25Norway MapleAcer platanoides5214NoGood26Plains CottonwoodPopulus deltoides ssp. Monilifera2212NoFair27Manitoba MapleAcer negundo248NoFair28Manitoba MapleAcer negundo5212NoFair30Norway MapleAcer negundo248NoFair31Inglish Hybrid HawthornCrataegus monogyna x punctata248NoFair32Manitoba MapleAcer negundo2111NoFair33White MulberryMorus alba3510NoGood34White MulberryMorus alba3212NoGood35Little-leaf LindenTilia cordata3212NoGood36Crab AppleMalus sargentii4012NoGood39Norway MapleAcer negundo12016NoFair41Manitoba MapleAcer negundo12016NoGood37Ornamental HoneysuckleLonicera chrysantha2012NoGood<	19	Norway Maple	Acer platanoides	50	15 No	Excellent
22 White SprucePice glauca4215 NoGood23 White SprucePice glauca2915 NoGood24 Slippery ElmUlmus rubra2515 NoFair25 Norway MapleAcer platanoides5214 NoGood26 Plains CottonwoodPopulus detoides ssp. Monilifera2212 NoFair27 Manitoba MapleAcer negundo7414 NoFair28 Manitoba MapleAcer negundo248 NoFair30 Norway MapleAcer negundo248 NoFair30 Norway MapleAcer negundo2111 NoFair31 English Hybrid HawthornCrataegus monogyna x punctata248 NoFair32 Manitoba MapleAcer negundo2111 NoFair33 White MulberryMorus alba3510 NoGood34 White MulberryMorus alba2212 NoGood35 Little-leaf LindenTilia cordata3112 NoGood36 Crab AppleMalus sargentii4012 NoGood37 Ornamental HoneysuckleLonicera chrysantha3212 NoGood39 Norway MapleAcer negundo12016 NoFair41 Manitoba MapleAcer negundo12016 NoFair43 White MulberryMarus alba2212 NoGood36 Crab AppleAcer negundo12016 NoFair41 Manitoba MapleAcer negundo12016 NoFair42 Manitob	20	Norway Maple	Acer platanoides	50	16 No	Excellent
23White SprucePice glauca2915NoGood24Slippery ElmUlmus rubra2515NoFair25Norway MapleAcer platanoides5214NoGood26Plains CottonwoodPopulus deltoides ssp. Monilifera2212NoFair27Manitoba MapleAcer negundo7414NoFair28Manitoba MapleAcer negundo248NoFair30Norway MapleAcer negundo248NoFair30Norway MapleAcer platanoides4412NoGood31English Hybrid HawthornCrataegus monogyna x punctata248NoFair32Manitoba MapleAcer negundo2111NoFair33White MulberryMorus alba3510NoGood34White MulberryMorus alba3112NoGood35Little-leaf LindenTilia cordata3112NoGood36Crab AppleMalus sargentii4012NoGood37Ornamental HoneysuckleLonicera chrysantha2022NoGood38Little-leaf LindenTilia cordata3212NoGood39Norway MapleAcer negundo7012NoFair41Manitoba MapleAcer negundo7012NoFair </td <td>21</td> <td>White Spruce</td> <td>Picea glauca</td> <td>45</td> <td>15 No</td> <td>Good</td>	21	White Spruce	Picea glauca	45	15 No	Good
24 Slippery ElmUlmus rubra2515 NoFair25 Norway MapleAcer platanoides5214 NoGood26 Plains CottonwoodPopulus deltoides ssp. Monilifera2212 NoFair27 Manitoba MapleAcer negundo7414 NoFair28 Manitoba MapleAcer negundo5212 NoFair29 Manitoba MapleAcer negundo5212 NoFair30 Norway MapleAcer negundo5211 NoFair31 English Hybrid HawthornCrateagus monogyna x punctata248 NoFair32 Manitoba MapleAcer negundo2111 NoFair33 White MulberryMorus alba3510 NoGood34 White MulberryMorus alba2212 NoGood35 Little-leaf LindenTilia cordata3112 NoGood36 Crab AppleMalus sargentii4012 NoGood37 Ornamental HoneysuckleLonicera chrysantha208 NoGood38 Little-leaf LindenTilia cordata3212 NoGood39 Norway MapleAcer negundo12016 NoFair40 Manitoba MapleAcer negundo12016 NoFair41 Manitoba MapleAcer negundo12016 NoFair42 Manitoba MapleAcer negundo1012 NoGood43 Eastern White CedarThuja occidentalis2812 NoGood44 Black WalnutJuglans nigra4016 NoFa	22	White Spruce	Picea glauca	42	15 No	Good
25 Norway MapleAcer platanoides5214 NoGood26 Plains CottonwoodPopulus deltoides ssp. Monilifera2212 NoFair27 Manitoba MapleAcer negundo7414 NoFair28 Manitoba MapleAcer negundo248 NoFair29 Manitoba MapleAcer negundo5212 NoFair30 Norway MapleAcer negundo5212 NoFair30 Norway MapleAcer negundo2111 NoFair31 English Hybrid HawthornCrataegus monogyna x punctata248 NoFair32 Manitoba MapleAcer negundo2111 NoFair33 White MulberryMorus alba3510 NoGood34 Uhitle-leaf LindenTilia cordata3112 NoGood35 Little-leaf LindenTilia cordata3212 NoGood36 Crab AppleMalus sargentii4012 NoGood37 Ornamental HoneysuckleLonicera chrysantha208 NoGood38 Little-leaf LindenTilia cordata3212 NoGood39 Norway MapleAcer negundo12016 NoFair41 Manitoba MapleAcer negundo2812 NoGood43 Eastern White CedarThuja occidentalis2812 NoGood44 Black WalnutJuglans nigra4016 NoFair45 Bastern White CedarThuja occidentalis28 <nul>NoGood46 Eastern White CedarThuja occidentalis</nul>	23	White Spruce	Picea glauca	29	15 No	Good
26 Plains CottonwoodPopulus deltoides ssp. Monilifera2212 NoFair27 Manitoba MapleAcer negundo7414 NoFair28 Manitoba MapleAcer negundo248 NoFair29 Manitoba MapleAcer negundo5212 NoFair30 Norway MapleAcer platanoides4412 NoGood31 English Hybrid HawthornCrataegus monogyna x punctata248 NoFair32 Manitoba MapleAcer negundo2111 NoFair33 White MulberryMorus alba3510 NoGood34 White MulberryMorus alba2212 NoGood35 Little-leaf LindenTilia cordata3112 NoGood36 Crab AppleMalus sargentii4012 NoGood37 Ornamental HoneysuckleLonicera chrysantha208 NoGood38 Little-leaf LindenTilia cordata3212 NoGood39 Norway MapleAcer negundo12 NoGood6040 Manitoba MapleAcer negundo12 NoFair41 Manitoba MapleAcer negundo12 NoFair43 Eastern White CedarThuja occidentalis28 <nul>NoGood44 Black WalnutJuglans nigra4016 NoGood45 Manitoba MapleAcer negundo6014 NoFair46 Eastern White CedarThuja occidentalis28 <nul>NoGood47 Eastern White CedarThuja occidentalis148 No</nul></nul>	24	Slippery Elm	Ulmus rubra	25	15 No	Fair
27Manitoba MapleAcer negundo7414NoFair28Manitoba MapleAcer negundo248NoFair29Manitoba MapleAcer negundo5212NoFair30Norway MapleAcer platanoides4412NoGood31English Hybrid HawthornCrataegus monogyna x punctata248NoFair32Manitoba MapleAcer negundo2111NoFair33White MulberryMorus alba3510NoGood34White MulberryMorus alba2212NoGood35Little-leaf LindenTilia cordata3112NoGood36Crab AppleMalus sargentii4012NoGood37Ornamental HoneysuckleLonicera chrysantha208NoGood38Little-leaf LindenTilia cordata3212NoGood39Norway MapleAcer negundo12016NoFair41Manitoba MapleAcer negundo7012NoFair42Manitoba MapleAcer negundo7012NoGood43Eastern White CedarThuja occidentalis2812NoGood44Black WalnutJuglans nigra4016NoGood45Manitoba MapleAcer negundo6014NoFair <tr< td=""><td>25</td><td>Norway Maple</td><td>Acer platanoides</td><td>52</td><td>14 No</td><td>Good</td></tr<>	25	Norway Maple	Acer platanoides	52	14 No	Good
28Manitoba MapleAcer negundo248NoFair29Manitoba MapleAcer negundo5212NoFair30Norway MapleAcer platanoides4412NoGood31English Hybrid HawthornCrataegus monogyna x punctata248NoFair32Manitoba MapleAcer negundo2111NoFair33White MulberryMorus alba3510NoGood34White MulberryMorus alba2212NoGood35Little-leaf LindenTilia cordata3112NoGood36Crab AppleMalus sargentii4012NoGood37Ornamental HoneysuckleLonicera chrysantha208NoGood38Little-leaf LindenTilia cordata3212NoGood39Norway MapleAcer negundo12016NoFair40Manitoba MapleAcer negundo12016NoFair41Manitoba MapleAcer negundo7012NoGood43Eastern White CedarThuja occidentalis2812NoGood44Black WalnutJuglans nigra4016NoGood45Manitoba MapleAcer negundo6014NoFair46Eastern White CedarThuja occidentalis28NullNoGood	26	Plains Cottonwood	Populus deltoides ssp. Monilifera	22	12 No	Fair
29 Manitoba MapleAcer negundo5212 NoFair30 Norway MapleAcer platanoides4412 NoGood31 English Hybrid HawthornCrataegus monogyna x punctata248 NoFair32 Manitoba MapleAcer negundo2111 NoFair33 White MulberryMorus alba3510 NoGood34 White MulberryMorus alba2212 NoGood35 Little-leaf LindenTilia cordata3112 NoGood36 Crab AppleMalus sargentii4012 NoGood37 Ornamental HoneysuckleLonicera chrysantha208 NoGood39 Norway MapleAcer negundo12016 NoFair40 Manitoba MapleAcer negundo12016 NoFair41 Manitoba MapleAcer negundo7012 NoGood42 Manitoba MapleAcer negundo2812 NoGood43 Eastern White CedarThuja occidentalis2812 NoGood44 Black WalnutJuglans nigra4016 NoFair45 Manitoba MapleAcer negundo6014 NoFair46 Eastern White CedarThuja occidentalis28 <null>NoGood47 Eastern White CedarThuja occidentalis15.58 NoGood48 Eastern White CedarThuja occidentalis148 NoGood</null>	27	Manitoba Maple	Acer negundo	74	14 No	Fair
30Norway MapleAcer platanoides4412NoGood31English Hybrid HawthornCrataegus monogyna x punctata248NoFair32Manitoba MapleAcer negundo2111NoFair33White MulberryMorus alba3510NoGood34White MulberryMorus alba2212NoGood35Little-leaf LindenTilia cordata3112NoGood36Crab AppleMalus sargentii4012NoGood37Ornamental HoneysuckleLonicera chrysantha208NoGood38Little-leaf LindenTilia cordata3212NoGood39Norway MapleAcer negundo12016NoFair40Manitoba MapleAcer negundo7012NoFair41Manitoba MapleAcer negundo4614NoFair42Manitoba MapleAcer negundo4614NoFair43Eastern White CedarThuja occidentalis2828NoGood45Manitoba MapleAcer negundo6014NoFair46Eastern White CedarThuja occidentalis28NoGood45Manitoba MapleAcer negundo6014NoFair46Eastern White CedarThuja occidentalis28NoGood <t< td=""><td>28</td><td>Manitoba Maple</td><td>Acer negundo</td><td>24</td><td>8 No</td><td>Fair</td></t<>	28	Manitoba Maple	Acer negundo	24	8 No	Fair
31 English Hybrid HawthornCrataegus monogyna x punctata248 NoFair32 Manitoba MapleAcer negundo2111 NoFair33 White MulberryMorus alba3510 NoGood34 White MulberryMorus alba2212 NoGood35 Little-leaf LindenTilia cordata3112 NoGood36 Crab AppleMalus sargentii4012 NoGood37 Ornamental HoneysuckleLonicera chrysantha208 NoGood38 Little-leaf LindenTilia cordata3212 NoGood39 Norway MapleAcer negundo2012 NoGood40 Manitoba MapleAcer negundo12016 NoFair41 Manitoba MapleAcer negundo7012 NoFair42 Manitoba MapleAcer negundo4614 NoFair43 Eastern White CedarThuja occidentalis28 <null>NoGood45 Manitoba MapleAcer negundo6014 NoFair46 Eastern White CedarThuja occidentalis28 <null>NoGood45 Manitoba MapleAcer negundo6014 NoFair46 Eastern White CedarThuja occidentalis28 <null>NoGood47 Eastern White CedarThuja occidentalis15.58 NoGood48 Eastern White CedarThuja occidentalis148 NoGood</null></null></null>	29	Manitoba Maple	Acer negundo	52	12 No	Fair
32 Manitoba MapleAcer negundo2111 NoFair33 White MulberryMorus alba3510 NoGood34 White MulberryMorus alba2212 NoGood35 Little-leaf LindenTilia cordata3112 NoGood36 Crab AppleMalus sargentii4012 NoGood37 Ornamental HoneysuckleLonicera chrysantha208 NoGood38 Little-leaf LindenTilia cordata3212 NoGood39 Norway MapleAcer platanoides2012 NoGood40 Manitoba MapleAcer negundo12016 NoFair41 Manitoba MapleAcer negundo7012 NoGood42 Manitoba MapleAcer negundo4614 NoFair43 Eastern White CedarThuja occidentalis2812 NoGood44 Black WalnutJuglans nigra4016 NoFair46 Eastern White CedarThuja occidentalis28 <null>NoGood47 Eastern White CedarThuja occidentalis28 <null>NoGood48 Eastern White CedarThuja occidentalis15.58 NoGood48 Eastern White CedarThuja occidentalis148 NoGood</null></null>	30	Norway Maple	Acer platanoides	44	12 No	Good
33White MulberryMorus alba3510NoGood34White MulberryMorus alba2212NoGood35Little-leaf LindenTilia cordata3112NoGood36Crab AppleMalus sargentii4012NoGood37Ornamental HoneysuckleLonicera chrysantha208NoGood38Little-leaf LindenTilia cordata3212NoGood39Norway MapleAcer platanoides2012NoGood40Manitoba MapleAcer negundo12016NoFair41Manitoba MapleAcer negundo7012NoFair42Manitoba MapleAcer negundo4614NoFair43Eastern White CedarThuja occidentalis2812NoGood44Black WalnutJuglans nigra4016NoFair45Manitoba MapleAcer negundo6014NoFair46Eastern White CedarThuja occidentalis28NoGood47Eastern White CedarThuja occidentalis15.58NoGood48Eastern White CedarThuja occidentalis15.58NoGood48Eastern White CedarThuja occidentalis148NoGood	31	English Hybrid Hawthorn	Crataegus monogyna x punctata	24	8 No	Fair
34 White MulberryMorus alba2212 NoGood35 Little-leaf LindenTilia cordata3112 NoGood36 Crab AppleMalus sargentii4012 NoGood37 Ornamental HoneysuckleLonicera chrysantha208 NoGood38 Little-leaf LindenTilia cordata3212 NoGood39 Norway MapleAcer platanoides2012 NoGood40 Manitoba MapleAcer negundo12016 NoFair41 Manitoba MapleAcer negundo7012 NoFair42 Manitoba MapleAcer negundo4614 NoFair43 Eastern White CedarThuja occidentalis2812 NoGood44 Black WalnutJuglans nigra4016 NoGood45 Manitoba MapleAcer negundo6014 NoFair46 Eastern White CedarThuja occidentalis28 <null>NoGood47 Eastern White CedarThuja occidentalis15.58 NoGood48 Eastern White CedarThuja occidentalis148 NoGood</null>	32	Manitoba Maple	Acer negundo	21	11 No	Fair
35 Little-leaf LindenTilia cordata3112 NoGood36 Crab AppleMalus sargentii4012 NoGood37 Ornamental HoneysuckleLonicera chrysantha208 NoGood38 Little-leaf LindenTilia cordata3212 NoGood39 Norway MapleAcer platanoides2012 NoGood40 Manitoba MapleAcer negundo12016 NoFair41 Manitoba MapleAcer negundo7012 NoFair42 Manitoba MapleAcer negundo4614 NoFair43 Eastern White CedarThuja occidentalis2812 NoGood44 Black WalnutJuglans nigra4016 NoFair46 Eastern White CedarThuja occidentalis28 <null>NoGood47 Eastern White CedarThuja occidentalis28 <null>NoGood48 Eastern White CedarThuja occidentalis15.58 NoGood47 Eastern White CedarThuja occidentalis15.58 NoGood48 Eastern White CedarThuja occidentalis148 NoGood</null></null>	33	White Mulberry	Morus alba	35	10 No	Good
36 Crab AppleMalus sargentii4012 NoGood37 Ornamental HoneysuckleLonicera chrysantha208 NoGood38 Little-leaf LindenTilia cordata3212 NoGood39 Norway MapleAcer platanoides2012 NoGood40 Manitoba MapleAcer negundo12016 NoFair41 Manitoba MapleAcer negundo7012 NoFair42 Manitoba MapleAcer negundo4614 NoFair43 Eastern White CedarThuja occidentalis2812 NoGood44 Black WalnutJuglans nigra4016 NoGood45 Manitoba MapleAcer negundo6014 NoFair46 Eastern White CedarThuja occidentalis28 <null>NoGood47 Eastern White CedarThuja occidentalis28 NoNoGood48 Eastern White CedarThuja occidentalis15.58 NoGood48 Eastern White CedarThuja occidentalis148 NoGood</null>	34	White Mulberry	Morus alba	22	12 No	Good
37 Ornamental HoneysuckleLonicera chrysantha208 NoGood38 Little-leaf LindenTilia cordata3212 NoGood39 Norway MapleAcer platanoides2012 NoGood40 Manitoba MapleAcer negundo12016 NoFair41 Manitoba MapleAcer negundo7012 NoFair42 Manitoba MapleAcer negundo4614 NoFair43 Eastern White CedarThuja occidentalis2812 NoGood44 Black WalnutJuglans nigra4016 NoGood45 Manitoba MapleAcer negundo6014 NoFair46 Eastern White CedarThuja occidentalis28 <null>NoGood47 Eastern White CedarThuja occidentalis28 <null>NoGood47 Eastern White CedarThuja occidentalis15.58 NoGood48 Eastern White CedarThuja occidentalis148 NoGood</null></null>	35	Little-leaf Linden	Tilia cordata	31	12 No	Good
38 Little-leaf LindenTilia cordata3212 NoGood39 Norway MapleAcer platanoides2012 NoGood40 Manitoba MapleAcer negundo12016 NoFair41 Manitoba MapleAcer negundo7012 NoFair42 Manitoba MapleAcer negundo4614 NoFair43 Eastern White CedarThuja occidentalis2812 NoGood44 Black WalnutJuglans nigra4016 NoGood45 Manitoba MapleAcer negundo6014 NoFair46 Eastern White CedarThuja occidentalis28 <null>NoGood47 Eastern White CedarThuja occidentalis28 <null>NoGood47 Eastern White CedarThuja occidentalis15.58 NoGood48 Eastern White CedarThuja occidentalis148 NoGood</null></null>	36	Crab Apple	Malus sargentii	40	12 No	Good
39 Norway MapleAcer platanoides2012 NoGood40 Manitoba MapleAcer negundo12016 NoFair41 Manitoba MapleAcer negundo7012 NoFair42 Manitoba MapleAcer negundo4614 NoFair43 Eastern White CedarThuja occidentalis2812 NoGood44 Black WalnutJuglans nigra4016 NoGood45 Manitoba MapleAcer negundo6014 NoFair46 Eastern White CedarThuja occidentalis28 <null>NoGood47 Eastern White CedarThuja occidentalis15.58 NoGood48 Eastern White CedarThuja occidentalis148 NoGood</null>	37	Ornamental Honeysuckle	Lonicera chrysantha	20	8 No	Good
40 Manitoba MapleAcer negundo12016 NoFair41 Manitoba MapleAcer negundo7012 NoFair42 Manitoba MapleAcer negundo4614 NoFair43 Eastern White CedarThuja occidentalis2812 NoGood44 Black WalnutJuglans nigra4016 NoGood45 Manitoba MapleAcer negundo6014 NoFair46 Eastern White CedarThuja occidentalis28 <null>NoGood47 Eastern White CedarThuja occidentalis15.58 NoGood48 Eastern White CedarThuja occidentalis148 NoGood</null>	38	Little-leaf Linden	Tilia cordata	32	12 No	Good
41 Manitoba MapleAcer negundo7012 NoFair42 Manitoba MapleAcer negundo4614 NoFair43 Eastern White CedarThuja occidentalis2812 NoGood44 Black WalnutJuglans nigra4016 NoGood45 Manitoba MapleAcer negundo6014 NoFair46 Eastern White CedarThuja occidentalis28 <null>NoGood46 Eastern White CedarThuja occidentalis28 <null>NoGood47 Eastern White CedarThuja occidentalis15.58 NoGood48 Eastern White CedarThuja occidentalis148 NoGood</null></null>	39	Norway Maple	Acer platanoides	20	12 No	Good
42 Manitoba MapleAcer negundo4614 NoFair43 Eastern White CedarThuja occidentalis2812 NoGood44 Black WalnutJuglans nigra4016 NoGood45 Manitoba MapleAcer negundo6014 NoFair46 Eastern White CedarThuja occidentalis28 <null>NoGood47 Eastern White CedarThuja occidentalis15.58 NoGood48 Eastern White CedarThuja occidentalis148 NoGood</null>	40	Manitoba Maple	Acer negundo	120	16 No	Fair
43 Eastern White CedarThuja occidentalis2812 NoGood44 Black WalnutJuglans nigra4016 NoGood45 Manitoba MapleAcer negundo6014 NoFair46 Eastern White CedarThuja occidentalis28 <null>NoGood47 Eastern White CedarThuja occidentalis15.58 NoGood48 Eastern White CedarThuja occidentalis148 NoGood</null>	41	Manitoba Maple	Acer negundo	70	12 No	Fair
44 Black WalnutJuglans nigra4016 NoGood45 Manitoba MapleAcer negundo6014 NoFair46 Eastern White CedarThuja occidentalis28 <null>NoGood47 Eastern White CedarThuja occidentalis15.58 NoGood48 Eastern White CedarThuja occidentalis148 NoGood</null>	42	Manitoba Maple	Acer negundo	46	14 No	Fair
45 Manitoba MapleAcer negundo6014 NoFair46 Eastern White CedarThuja occidentalis28 <null>NoGood47 Eastern White CedarThuja occidentalis15.58 NoGood48 Eastern White CedarThuja occidentalis148 NoGood</null>	43	Eastern White Cedar	Thuja occidentalis	28	12 No	Good
46 Eastern White CedarThuja occidentalis28 <null>NoGood47 Eastern White CedarThuja occidentalis15.58 NoGood48 Eastern White CedarThuja occidentalis148 NoGood</null>	44	Black Walnut	Juglans nigra	40	16 No	Good
47 Eastern White CedarThuja occidentalis15.58 NoGood48 Eastern White CedarThuja occidentalis148 NoGood	45	Manitoba Maple	Acer negundo	60	14 No	Fair
48 Eastern White Cedar Thuja occidentalis 14 8 No Good	46	Eastern White Cedar	Thuja occidentalis		ll> No	Good
	47	Eastern White Cedar	-	15.5	8 No	Good
49 Eastern White CedarThuja occidentalis2010 NoGood			-			
	49	Eastern White Cedar	Thuja occidentalis	20	10 No	Good

50	Siberian Elm	Ulmus pumila		10	3	No	Fair
51	Siberian Elm	Ulmus pumila		3	2	No	Fair
52	Siberian Elm	Ulmus pumila		15	8	No	Fair
53	Siberian Elm	Ulmus pumila		4	2	No	Fair
54	Siberian Elm	Ulmus pumila		41		No	Fair
55	Siberian Elm	Ulmus pumila		34	16	No	Fair
56	Siberian Elm	Ulmus pumila		40	18	No	Fair
57	Siberian Elm	Ulmus pumila		36	16	No	Fair
58	Siberian Elm	Ulmus pumila		92	18	No	Fair
59	Siberian Elm	Ulmus pumila		42	18	No	Fair
60	Siberian Elm	Ulmus pumila	<null></null>	<nu< td=""><td>ull></td><td>No</td><td>Dead</td></nu<>	ull>	No	Dead
61	Siberian Elm	Ulmus pumila		27	16	No	Fair
62	Siberian Elm	Ulmus pumila		45	20	No	Fair
63	Siberian Elm	Ulmus pumila		28	16	No	Fair
64	Siberian Elm	Ulmus pumila		58	20	No	Fair
65	Siberian Elm	Ulmus pumila	<null></null>	<nu< td=""><td>ull></td><td>No</td><td>Dead</td></nu<>	ull>	No	Dead
66	Thornless Honey-locust	Gleditsia triacanthos inermis		34	18	No	Good
67	Norway Maple	Acer platanoides		28	17	No	Good
68	Norway Maple	Acer platanoides		22	14	No	Good
69	Thornless Honey-locust	Gleditsia triacanthos inermis		29	15	No	Good
70	Thornless Honey-locust	Gleditsia triacanthos inermis		31	15	No	Good
71	Thornless Honey-locust	Gleditsia triacanthos inermis		31	17	No	Good
72	Thornless Honey-locust	Gleditsia triacanthos inermis		30	16	No	Good
73	Thornless Honey-locust	Gleditsia triacanthos inermis		30	16	No	Good
74	Norway Maple	Acer platanoides		20	10	No	Good
75	Norway Maple	Acer platanoides		12	8	No	Good
76	Norway Maple	Acer platanoides		20	9	No	Good
77	Norway Maple	Acer platanoides		28	11	No	Good
78	Thornless Honey-locust	Gleditsia triacanthos inermis		29	11	No	Good
79	Thornless Honey-locust	Gleditsia triacanthos inermis		29	12	No	Good
80	Thornless Honey-locust	Gleditsia triacanthos inermis		30	12	No	Good
81	Thornless Honey-locust	Gleditsia triacanthos inermis		27	12	No	Good
82	Thornless Honey-locust	Gleditsia triacanthos inermis		28	11	No	Good
83	Thornless Honey-locust	Gleditsia triacanthos inermis		20	9	No	Fair
84	Thornless Honey-locust	Gleditsia triacanthos inermis		32	11	No	Good
85	Norway Maple	Acer platanoides		21	10	No	Good
86	Norway Maple	Acer platanoides		29	11	No	Good
87	Thornless Honey-locust	Gleditsia triacanthos inermis		20	10	No	Good
88	Norway Maple	Acer platanoides		32	12	No	Fair
89	Norway Maple	Acer platanoides		12	8	No	Dead
90	Norway Maple	Acer platanoides		20	10	No	Good
91	Norway Maple	Acer platanoides		19	8	No	Fair
92	Manitoba Maple	Acer negundo		45	12	No	Fair
93	Crab Apple	Malus sargentii		29	12	No	Fair
94	Norway Maple	Acer platanoides		31	14	No	Fair
95	Norway Maple	Acer platanoides		37	14	No	Fair
96	Manitoba Maple	Acer negundo		49	16	No	Fair
97	Manitoba Maple	Acer negundo		42	15	No	Fair
98	Manitoba Maple	Acer negundo		52	16	No	Fair
99	Manitoba Maple	Acer negundo		36	14	No	Poor
100	Siberian Elm	Ulmus pumila		63	15	No	Fair
101	Manitoba Maple	Acer negundo		90	16	No	Fair
102	Manitoba Maple	Acer negundo		22	12	No	Fair
103	Manitoba Maple	Acer negundo		44	14	No	Poor

104 Manitoba Maple	Acer negundo	28	12 No	Fair
105 Manitoba Maple	Acer negundo	32	14 No	Fair
106 Black Walnut	Juglans nigra	47	18 No	Good
107 Manitoba Maple	Acer negundo	28	4 No	Poor
108 Manitoba Maple	Acer negundo	20	4 No	Poor
109 Manitoba Maple	Acer negundo	36	12 No	Fair
110 Eastern White Cedar	Thuja occidentalis	24	12 No	Good
111 Manitoba Maple	Acer negundo	20	10 No	Poor
112 Manitoba Maple	Acer negundo	72	12 No	Poor
113 Bitternut Hickory	Carya cordiformis	100	14 No	Good
114 Eastern White Cedar	Thuja occidentalis	33	13 No	Good
115 Eastern White Cedar	Thuja occidentalis	64	12 No	Good
116 Siberian Elm	Ulmus pumila	53	18 No	Good
117 Manitoba Maple	Acer negundo	50	17 No	Fair
118 Eastern White Cedar	Thuja occidentalis	50	15 No	Good
119 Manitoba Maple	Acer negundo	21	8 No	Poor
120 Manitoba Maple	Acer negundo	39	8 No	Poor
121 Norway Maple	Acer platanoides	31	11 No	Fair
122 Norway Maple	Acer platanoides	36	12 No	Good
123 Norway Maple	Acer platanoides	18	8 No	Poor
124 Norway Maple	Acer platanoides	22	10 No	Good
125 Norway Maple	Acer platanoides	29	12 No	Good
126 Norway Maple	Acer platanoides	30	12 No	Good
127 Norway Maple	Acer platanoides	30	12 No	Good
128 Norway Maple	Acer platanoides	30	12 No	Good
129 Norway Maple	Acer platanoides	28	12 No	Good
130 Norway Maple	Acer platanoides	38	13 No	Good
131 Norway Maple	Acer platanoides	29	11 No	Good
132 Norway Maple	Acer platanoides	28	11 No	Good
133 Norway Maple	Acer platanoides	28	11 No	Good
134 Norway Maple	Acer platanoides	31	12 No	Fair
135 Amur Maple	Acer ginnala	40	8 No	Good
136 Amur Maple	Acer ginnala	38	7 No	Good
137 Amur Maple	Acer ginnala	42	8 No	Good
138 Amur Maple	Acer ginnala	20	7 No	Fair
139 Siberian Crabapple	Malus baccata	32	8 No	Good
140 Little-leaf Linden	Tilia cordata	106	15 No	Good
141 White Mulberry	Morus alba	22	6 No	Fair
142 Manitoba Maple	Acer negundo	22	8 No	Fair
143 Manitoba Maple	Acer negundo	31	6 No	Poor
144 Norway Maple	Acer platanoides	33	10 No	Fair
145 Norway Maple	Acer platanoides	33	10 No	Good
146 White Mulberry	Morus alba	22	10 No	Good
147 White Mulberry	Morus alba	21	10 No	Good
148 White Spruce	Picea glauca	40	14 No	Good
149 White Spruce	Picea glauca	41	16 No	Good
150 White Spruce	Picea glauca	35	14 No	Fair
151 White Spruce	Picea glauca	33	12 No	Fair
152 Little-leaf Linden	Tilia cordata	31	12 No 12 No	Good
153 Little-leaf Linden	Tilia cordata	38	12 No 12 No	Fair
154 Sweet Cherry	Prunus avium	33	12 NO 14 No	Good
155 Norway Maple	Acer platanoides	33	14 NO 12 No	Good
156 White Spruce	Picea glauca	45	12 NO 15 No	Good
157 White Spruce	Picea glauca	22	13 NO 12 No	Good
	i iccu giuucu	22	12 110	0000

158 White Spruce	Picea glauca	35	13 No	Good
159 White Spruce	Picea glauca	38	13 No	Good
160 White Spruce	Picea glauca	34	13 No	Good
161 Norway Maple	Acer platanoides	22	12 No	Good
162 Norway Maple	Acer platanoides	42	16 No	Good
163 Manitoba Maple	Acer negundo	95	14 No	Fair
164 Norway Maple	Acer platanoides	70	18 No	Poor
165 Norway Maple	Acer platanoides	49	15 No	Good
166 Manitoba Maple	Acer negundo	32	7 No	Fair
167 Siberian Elm	Ulmus pumila	60	18 No	Good
168 Manitoba Maple	Acer negundo	20	12 No	Fair
169 Manitoba Maple	Acer negundo	30	13 No	Fair
170 Manitoba Maple	Acer negundo	34	14 No	Fair
171 Manitoba Maple	Acer negundo	42	16 No	Fair
172 Manitoba Maple	Acer negundo	58	13 No	Fair
173 Manitoba Maple	Acer negundo	70	18 No	Poor
174 Manitoba Maple	Acer negundo	92	16 No	Fair
175 Manitoba Maple	Acer negundo	91	14 No	Fair
176 Little-leaf Linden	Tilia cordata	30	12 No	Good
177 White Spruce	Picea glauca	44	15 No	Good
178 Manitoba Maple	Acer negundo	29	15 No	Fair
179 White Spruce	Picea glauca	30	15 No	Good
180 White Spruce	Picea glauca	38	15 No	Good
181 White Spruce	Picea glauca	40	14 No	Fair
182 White Spruce	Picea glauca	42	16 No	Good
183 White Spruce	Picea glauca	30	15 No	Good
184 White Mulberry	Morus alba	28	15 No	Good
185 Common Apple	Malus pumila	32	14 No	Good
186 Manitoba Maple	Acer negundo	21	14 No	Fair
187 Manitoba Maple	Acer negundo	40	15 No	Fair
188 White Mulberry	Morus alba	50	16 No	Excellent
189 Sweet Crabapple	Malus coronaria	38	15 No	Good
190 Little-leaf Linden	Tilia cordata	30	14 No	Good
191 Sweet Crabapple	Malus coronaria	25	12 No	Good
192 Little-leaf Linden	Tilia cordata	32	14 No	Good
193 Manitoba Maple	Acer negundo	55	14 No	Fair
194 Norway Maple	Acer platanoides	39	14 No	Good
195 Manitoba Maple	Acer negundo	32	12 No	Fair
196 Norway Maple	Acer platanoides	35	14 No	Good
197 Manitoba Maple	Acer negundo	21	2 No	Poor
198 Manitoba Maple	Acer negundo	22	5 No	Poor
199 Manitoba Maple	Acer negundo	21	6 No	Poor
200 Manitoba Maple	Acer negundo	28	5 No	Poor
201 Manitoba Maple	Acer negundo	45	15 No	Fair
202 Manitoba Maple	Acer negundo	75	11 No	Poor
203 White Spruce	Picea glauca	28	12 No	Fair
204 Beautiful Serviceberry	Amelanchier amabilis	38	8 No	Good
205 Beautiful Serviceberry	Amelanchier amabilis	28	8 No	Good
206 Beautiful Serviceberry	Amelanchier amabilis	38	8 No	Good
207 Little-leaf Linden	Tilia cordata	34	15 No	Good
208 Little-leaf Linden	Tilia cordata	38	16 No	Good
209 Bur Oak	Quercus macrocarpa	40	16 No	Good
210 Norway Maple	Acer platanoides	40	15 No	Good
211 Norway Maple	Acer platanoides	29	15 No	Fair
, ,	,			

212 Norway Maple	Acer platanoides	40	16 No	Fair
213 Manitoba Maple	Acer negundo	33	15 No	Fair
214 Norway Maple	Acer platanoides	21	12 No	Good
215 Norway Maple	Acer platanoides	29	12 No	Good
216 Norway Maple	Acer platanoides	50	15 No	Fair
217 Amur Maple	Acer ginnala	42	8 No	Fair
218 Amur Maple	Acer ginnala	31	8 No	Good
219 Norway Maple	Acer platanoides	24	12 No	Good
220 Amur Maple	Acer ginnala	35	10 No	Fair
221 Norway Maple	Acer platanoides	30	12 No	Good
222 Norway Maple	Acer platanoides	34	12 No	Good
223 Common Apple	Malus pumila	45	10 No	Poor
224 Common Apple	Malus pumila	32	10 No	Fair
225 Green Ash	Fraxinus pennsylvanica	48	16 No	Poor
226 Green Ash	Fraxinus pennsylvanica	47	15 No	Poor
227 Green Ash	Fraxinus pennsylvanica	40	15 No	Poor
228 Thornless Honey-locust	Gleditsia triacanthos inermis	36	10 No	Good
229 Thornless Honey-locust	Gleditsia triacanthos inermis	30	10 No	Good
230 Thornless Honey-locust	Gleditsia triacanthos inermis	40	10 No	Good
231 Thornless Honey-locust	Gleditsia triacanthos inermis	50	15 No	Good
232 Scotch Pine	Pinus sylvestris	18	5 No	Fair
233 Scotch Pine	Pinus sylvestris	26	7 No	Poor
234 Scotch Pine	Pinus sylvestris	14	3 No	Poor
235 Scotch Pine	Pinus sylvestris	30	9 No	Fair
236 Scotch Pine	Pinus sylvestris	30	10 No	Fair
237 Scotch Pine	Pinus sylvestris	39	10 No	Fair
238 Scotch Pine	Pinus sylvestris	15	9 No	Fair
239 Scotch Pine	Pinus sylvestris	30	10 No	Fair
240 Scotch Pine	Pinus sylvestris	26	9 No	Fair
241 Scotch Pine	Pinus sylvestris	25	10 No	Fair
242 Siberian Elm	Ulmus pumila	67	19 No	Good
243 Siberian Elm	Ulmus pumila	60	19 No	Fair
244 American Basswood	Tilia americana	44	17 No	Good
245 Norway Maple	Acer platanoides	30	12 No	Good
246 Black Walnut	Juglans nigra	74	14 No	Good
247 Black Walnut	Juglans nigra	60	19 No	Good
248 Norway Maple	Acer platanoides	23	11 No	Good
249 Black Walnut	Juglans nigra	500	16 No	Good
250 Manitoba Maple	Acer negundo	35	12 No	Fair
251 Common Apple	Malus pumila	36	11 No	Fair
252 Siberian Elm	Ulmus pumila	20	11 No	Good
253 Silver Maple	Acer saccharinum	23	12 No	Good
254 Manitoba Maple	Acer negundo	24	12 No	Fair
255 Black Walnut	Juglans nigra	45	16 No	Good
256 Silver Maple	Acer saccharinum	26	12 No	Good
257 Norway Maple	Acer platanoides	23	14 No	Good
258 Manitoba Maple	Acer negundo	40	15 No	Good
259 Manitoba Maple	Acer negundo	28	13 No	Fair
260 Bur Oak	Quercus macrocarpa	28	14 No	Good
261 Manitoba Maple	Acer negundo	42	14 No	Fair
262 Manitoba Maple	Acer negundo	37	14 No	Fair
263 Norway Maple	Acer platanoides	26	12 No	Good
264 Black Walnut	Juglans nigra	40	15 No	Good
265 Black Walnut	Juglans nigra	35	14 No	Good
			1.110	0000

266	Black Walnut	Juglans nigra	28	14 No	Good
267	Tree-of-heaven	Ailanthus altissima	30	12 No	Good
268	Tree-of-heaven	Ailanthus altissima	50	14 No	Fair
269	Norway Spruce	Picea abies	36	13 No	Good
	Norway Maple	Acer platanoides	22	12 No	Good
	Norway Maple	, Acer platanoides	30	14 No	Good
	Black Walnut	, Juglans nigra	30	15 No	Good
	Black Walnut	Juglans nigra	33	15 No	Good
_	Black Walnut	Juglans nigra	46	17 No	Good
	Black Walnut	Juglans nigra	33	14 No	Good
-	Butternut	Juglans cinerea	20	12 No	Excellent
	Black Walnut	Juglans nigra	22	11 No	Good
	Manitoba Maple	Acer negundo	25	8 No	Fair
	Manitoba Maple	Acer negundo	52	8 NO 8 No	Fair
	Black Walnut		52	16 No	Good
	Black Walnut	Juglans nigra	22	10 NO 12 No	Good
		Juglans nigra			
	Black Walnut	Juglans nigra	26	13 No	Good
	Black Walnut	Juglans nigra	32	14 No	Good
	Black Walnut	Juglans nigra	30	14 No	Good
	Black Walnut	Juglans nigra	20	12 No	Good
	Black Walnut	Juglans nigra	40	16 No	Good
_	Black Walnut	Juglans nigra	38	14 No	Good
	Manitoba Maple	Acer negundo	25	8 No	Fair
	Butternut	Juglans cinerea	3	2 No	Excellent
290	Manitoba Maple	Acer negundo	20	12 No	Fair
291	Manitoba Maple	Acer negundo	28	10 No	Fair
292	Crack Willow	Salix fragilis	130	20 No	Fair
293	Manitoba Maple	Acer negundo	62	12 No	Fair
294	Manitoba Maple	Acer negundo	37	12 No	Fair
295	Black Walnut	Juglans nigra	79	22 No	Good
296	Black Walnut	Juglans nigra	84	14 No	Good
297	Black Walnut	Juglans nigra	27	12 No	Good
298	Black Walnut	Juglans nigra	12	14 No	Good
299	Black Walnut	Juglans nigra	33	14 No	Good
300	Butternut	Juglans cinerea	69	15 No	Good
301	Crack Willow	Salix fragilis	135	20 No	Fair
302	Black Walnut	Juglans nigra	58	14 No	Good
303	Butternut	Juglans cinerea	22	12 No	Fair
304	Black Walnut	Juglans nigra	40	15 No	Good
305	Common Apple	Malus pumila	20	8 No	Fair
	Black Walnut	Juglans nigra	36	14 No	Good
	Black Walnut	Juglans nigra	102	15 No	Good
	Black Walnut	Juglans nigra	32	14 No	Good
	Black Walnut	Juglans nigra	48	14 No	Good
	Black Walnut	Juglans nigra	37	10 No	Good
	Butternut	Juglans cinerea	2	1 No	Good
	Manitoba Maple	Acer negundo	21	12 No	Fair
	Manitoba Maple	Acer negundo	39	12 NO 15 No	Fair
	White Mulberry	Morus alba	26	13 NO 12 No	Good
	Crack Willow	Salix fragilis	28 64	12 NO 25 No	
					Fair
	Black Walnut	Juglans nigra	24	12 No	Good
	Crack Willow	Salix fragilis	61 22	20 No	Fair
	Manitoba Maple	Acer negundo	23	12 Yes	Poor
319	Black Walnut	Juglans nigra	24	12 No	Fair

320 Black Walnut	Juglans nigra	25	12 No	Fair
321 Manitoba Maple	Acer negundo	22	12 No	Fair
322 Black Walnut	Juglans nigra	22	10 No	Good
323 Black Walnut	Juglans nigra	21	12 No	Good
324 Black Walnut	Juglans nigra	21	15 No	Good
325 Black Walnut	Juglans nigra	24	15 No	Good
326 Black Walnut	Juglans nigra	25	15 No	Good
327 Siberian Elm	Ulmus pumila	23	12 No	Fair
328 Siberian Elm	Ulmus pumila	38	15 No	Fair
329 Black Walnut	Juglans nigra	38	25 No	Good
330 Black Walnut	Juglans nigra	28	25 No	Good
331 Black Walnut	Juglans nigra	23	20 No	Good
332 Black Walnut	Juglans nigra	30	25 No	Good
333 Black Walnut	Juglans nigra	32	15 No	Good
334 Manitoba Maple	Acer negundo	45	25 No	Fair
335 Black Walnut	Juglans nigra	22	20 No	Good
336 Black Walnut	Juglans nigra	25	20 No	Good
337 Black Walnut	Juglans nigra	39	25 No	Good
338 Manitoba Maple	Acer negundo	27	15 No	Fair
339 Manitoba Maple	Acer negundo	28	15 No	Fair
340 Black Walnut	Juglans nigra	25	15 No	Good
341 Norway Maple	Acer platanoides	38	12 No	Good
342 Norway Maple	Acer platanoides	38	15 No	Good
343 Norway Maple	Acer platanoides	31	12 Yes	Poor
344 Black Walnut	Juglans nigra	24	12 No	Good
345 Black Pine	Pinus nigra	50	20 No	Fair
346 Common Apple	Malus pumila	26	10 No	Good
347 Trembling Aspen	Populus tremuloides	26	11 Yes	Poor
348 White Spruce	Picea glauca	20	10 No	Fair
349 Black Walnut	Juglans nigra	26	15 No	Good
350 Black Walnut	Juglans nigra	38	20 No	Good
351 Norway Maple	Acer platanoides	42	15 No	Good
352 Norway Maple	Acer platanoides	29	15 No	Good
353 Norway Maple	Acer platanoides	40	20 No	Fair
354 Common Apple	Malus pumila	25	15 No	Fair
355 English Walnut	Juglans regia	23	20 Yes	Good
356 Eastern White Cedar	Thuja occidentalis	20	8 No	Fair
357 Common Apple	Malus pumila	33	12 No	Good
358 Common Apple	Malus pumila	22	10 No	Fair
359 Black Pine	Pinus nigra	44	12 No	Fair
360 Black Pine	Pinus nigra	38	12 No	Fair
361 Common Apple	Malus pumila	25	10 No	Good
362 Black Pine	Pinus nigra	54	12 No	Fair
363 Norway Maple	Acer platanoides	28	11 No	Good
364 European Mountain-ash	Sorbus aucuparia	51	8 Yes	Poor
365 Common Apple	Malus pumila	25	10 No	Fair
366 Eastern White Cedar	Thuja occidentalis	25	12 No	Good
367 Norway Maple	Acer platanoides	40	12 NO 15 No	Good
368 Black Walnut	Juglans nigra	23	13 NO 10 No	Good
369 Siberian Elm	Ulmus pumila	23 56	20 No	Fair
370 Black Walnut		50	20 110	i all
	-	21	20 No	Good
	Juglans nigra	34 25	20 No 10 No	Good
371 Downy Hawthorn	Juglans nigra Crataegus mollis	25	10 No	Good
	Juglans nigra			

374 Sweet Cherry	Prunus avium	25	15 Yes	Good
375 Thornless Honey-locust	Gleditsia triacanthos inermis	28	20 No	Good
376 Thornless Honey-locust	Gleditsia triacanthos inermis	28	15 No	Good
377 Norway Maple	Acer platanoides	22	15 No	Good
378 Black Walnut	Juglans nigra	46	25 No	Good
379 Norway Maple	Acer platanoides	37	20 No	Good
380 Norway Maple	Acer platanoides	22	15 No	Good
381 Weeping Birch	Betula pendula	33	10 Yes	Dead
382 Siberian Elm	Ulmus pumila	60	25 No	Fair
383 Siberian Elm	Ulmus pumila	42	12 No	Fair
384 Siberian Elm	Ulmus pumila	69	20 No	Fair
385 Hedge Maple	Acer campestre	35	12 No	Fair
386 English Hawthorn	Crataegus monogyna	33	10 No	Good
387 English Hawthorn	Crataegus monogyna	35	10 No	Good
388 English Hawthorn	Crataegus monogyna	31	10 No	Good
389 Blue-beech	Carpinus caroliniana	25	12 No	Good
390 Blue-beech	Carpinus caroliniana	22	12 No	Good
391 Blue-beech	Carpinus caroliniana	30	12 No	Good
392 English Hawthorn	Crataegus monogyna	30	8 No	Good
393 Eastern White Cedar	Thuja occidentalis	22	8 No	Good
394 Eastern White Cedar	Thuja occidentalis	30	10 No	Good
395 Eastern White Cedar	Thuja occidentalis	25	10 NO 10 No	Good
396 Eastern White Cedar	Thuja occidentalis	23	10 NO 8 No	Fair
397 Eastern White Cedar	-	30	12 No	Good
398 Eastern White Cedar	Thuja occidentalis	35	12 NO 1 No	Good
	Thuja occidentalis			
399 English Hawthorn	Crataegus monogyna	33	10 No	Good
400 English Hawthorn	Crataegus monogyna	29	8 No	Good
401 Eastern White Cedar	Thuja occidentalis	25	8 No	Good
402 Downy Hawthorn	Crataegus mollis	30	10 No	Good
403 Downy Hawthorn	Crataegus mollis	30	10 No	Good
404 Downy Hawthorn	Crataegus mollis	35	10 No	Good
405 Downy Hawthorn	Crataegus mollis	35	10 No	Good
406 Downy Hawthorn	Crataegus mollis	22	10 No	Good
407 Downy Hawthorn	Crataegus mollis	30	10 No	Good
408 Downy Hawthorn	Crataegus mollis	30	10 No	Good
409 Downy Hawthorn	Crataegus mollis	35	10 No	Good
410 Hedge Maple	Acer campestre	25	8 No	Fair
411 Hedge Maple	Acer campestre	28	8 No	Fair
412 Hedge Maple	Acer campestre	28	8 No	Good
413 English Hawthorn	Crataegus monogyna	32	8 No	Good
414 English Hawthorn	Crataegus monogyna	20	8 No	Good
415 English Hawthorn	Crataegus monogyna	30	8 No	Good
416 Downy Hawthorn	Crataegus mollis	20	8 No	Good
417 Hedge Maple	Acer campestre	27	8 No	Good
418 White Spruce	Picea glauca	53	20 No	Good
419 White Spruce	Picea glauca	47	15 No	Good
420 White Mulberry	Morus alba	21	10 No	Good
421 Norway Maple	Acer platanoides	36	10 No	Fair
422 White Spruce	Picea glauca	38	15 No	Good
423 White Spruce	Picea glauca	32	15 No	Good
424 Norway Maple	Acer platanoides	33	12 No	Good
425 Norway Maple	Acer platanoides	45	15 No	Fair
426 Norway Maple	Acer platanoides	50	12 No	Good
427 Norway Maple	Acer platanoides	57	20 No	Good
		27	_00	

428 Thornless Honey-locust	Gleditsia triacanthos inermis	42	15 No	Good
429 Thornless Honey-locust	Gleditsia triacanthos inermis	38	12 No	Good
430 Norway Maple	Acer platanoides	28	10 No	Good
431 Norway Maple	Acer platanoides	43	15 No	Good
432 Common Apple	Malus pumila	20	8 No	Fair
433 Common Apple	Malus pumila	25	6 No	Good
434 White Mulberry	Morus alba	49	12 No	Good
435 Common Apple	Malus pumila	36	10 No	Good
436 Little-leaf Linden	Tilia cordata	43	12 No	Good
437 Norway Maple	Acer platanoides	32	10 No	Good
438 Norway Maple	Acer platanoides	28	10 No	Good
439 Norway Maple	Acer platanoides	44	15 No	Good
440 Norway Spruce	Picea abies	30	10 No	Good
441 Norway Spruce	Picea abies	40	15 No	Good
442 White Spruce	Picea glauca	35	12 No	Good
443 Sweet Cherry	Prunus avium	37	12 No	Fair
444 Manitoba Maple	Acer negundo	23	10 No	Fair
445 Norway Maple	Acer platanoides	34	12 No	Fair
446 Norway Maple	Acer platanoides	30	12 No	Fair
447 Norway Maple	Acer platanoides	21	10 No	Good
448 Norway Maple	Acer platanoides	24	8 No	Fair
449		27	10 No	Fair
450 Manitoba Maple	Acer negundo	24	10 No	Good
451 Manitoba Maple	Acer negundo	33	10 No	Good
452 Norway Maple	Acer platanoides	29	10 No	Good
453 Black Pine	Pinus nigra	34	12 No	Good
454 Black Pine	Pinus nigra	30	10 No	Good
455 Little-leaf Linden	Tilia cordata	45	12 No	Good
456 White Mulberry	Morus alba	22	10 No	Fair
457 Little-leaf Linden	Tilia cordata	26	10 No	Good
458 White Mulberry	Morus alba	28	10 No	Fair
459 White Mulberry	Morus alba	24	10 No	Good
460 Norway Maple	Acer platanoides	25	15 No	Fair
461 Norway Maple	Acer platanoides	25	12 No	Good
462 Blue Spruce	Picea pungens	24	8 No	Fair
463 Norway Maple	Acer platanoides	39	12 No	Good
464 Blue Spruce	, Picea pungens	22	6 No	Good
465 Silver Maple	Acer saccharinum	29	15 No	Good
466 Common Apple	Malus pumila	53	10 No	Good
467 English Hawthorn	Crataegus monogyna	22	8 No	Good
468 Norway Maple	Acer platanoides	43	12 No	Good
469 Norway Maple	Acer platanoides	67	15 No	Fair
470 Norway Maple	Acer platanoides	43	12 No	Good
471 Common Apple	Malus pumila	25	8 No	Good
472 Thornless Honey-locust	Gleditsia triacanthos inermis	38	10 No	Good
473 Thornless Honey-locust	Gleditsia triacanthos inermis	33	10 No	Good
474 Thornless Honey-locust	Gleditsia triacanthos inermis	38	10 No	Good
475 Norway Maple	Acer platanoides	42	12 No	Good
476 White Spruce	Picea glauca	36	12 No	Good
477 White Spruce	Picea glauca	27	12 NO 10 No	Fair
478 White Spruce	Picea glauca	36	10 No 10 Yes	Dead
479 White Spruce	Picea glauca	36	10 No	Good
479 White Spruce	Picea glauca	36	10 NO 10 No	Good
480 White Spruce 481	r iecu graaca	25	10 NO 10 No	Good
101		23	TO NO	0000

482 Common Apple	Malus pumila	33	8 No	Fair
483 Northern Catalpa	Catalpa speciosa	53	12 No	Good
484 Russian Olive	Elaeagnus angustifolia	33	8 No	Good
485 Russian Olive	Elaeagnus angustifolia	37	8 No	Good
486 Russian Olive	Elaeagnus angustifolia	20	6 No	Good
487 Russian Olive	Elaeagnus angustifolia	28	6 No	Fair
488 Russian Olive	Elaeagnus angustifolia	41	8 Yes	Poor
489 White Spruce	Picea glauca	28	6 No	Good
490 White Spruce	Picea glauca	26	6 No	Fair
491 White Spruce	Picea glauca	30	6 No	Fair
492 White Spruce	Picea glauca	31	8 No	Good
493 Thornless Honey-locust	Gleditsia triacanthos inermis	30	8 No	Good
494 Thornless Honey-locust	Gleditsia triacanthos inermis	25	6 No	Good
495 Black Pine	Pinus nigra	40	8 No	Good
496 Black Pine	Pinus nigra	40	8 No	Fair
497 English Hawthorn	Crataegus monogyna	20	6 No	Good
498 Black Pine	Pinus nigra	40	8 No	Good
499 White Spruce	Picea glauca	40	8 No	Good
500 Common Apple	Malus pumila	32	8 No	Fair
501 Thornless Honey-locust	Gleditsia triacanthos inermis	31	8 No	Good
502 Thornless Honey-locust	Gleditsia triacanthos inermis	30	8 No	Good
503 Thornless Honey-locust	Gleditsia triacanthos inermis	39	8 No	Good
504 Thornless Honey-locust	Gleditsia triacanthos inermis	25	6 No	Good
505 Thornless Honey-locust	Gleditsia triacanthos inermis	36	8 No	Good
506 Russian Olive	Elaeagnus angustifolia	30	6 No	Fair
507 Thornless Honey-locust	Gleditsia triacanthos inermis	20	4 No	Poor
508 Thornless Honey-locust	Gleditsia triacanthos inermis	30	8 No	Good
509 Thornless Honey-locust	Gleditsia triacanthos inermis	21	7 No	Good
510 Thornless Honey-locust	Gleditsia triacanthos inermis	23	8 No	Good
511 Thornless Honey-locust	Gleditsia triacanthos inermis	30	8 No	Good
512 Thornless Honey-locust	Gleditsia triacanthos inermis	32	6 No	Good
513 Thornless Honey-locust	Gleditsia triacanthos inermis	35	8 No	Good
514 Thornless Honey-locust	Gleditsia triacanthos inermis	32	8 No	Good
515 Thornless Honey-locust	Gleditsia triacanthos inermis	29	8 Yes	Poor
516 Thornless Honey-locust	Gleditsia triacanthos inermis	40	8 No	Good
517 Thornless Honey-locust	Gleditsia triacanthos inermis	40	8 No	Good
518 Thornless Honey-locust	Gleditsia triacanthos inermis	25	6 No	Fair
519 Thornless Honey-locust	Gleditsia triacanthos inermis	34	8 No	Good
520 Thornless Honey-locust	Gleditsia triacanthos inermis	39	8 No	Good
521 Thornless Honey-locust	Gleditsia triacanthos inermis	42	10 No	Good
522 Thornless Honey-locust	Gleditsia triacanthos inermis	26	8 No	Good
523 Thornless Honey-locust	Gleditsia triacanthos inermis	38	10 No	Good
524 Thornless Honey-locust	Gleditsia triacanthos inermis	30	8 No	Good
525 Thornless Honey-locust	Gleditsia triacanthos inermis	38	8 No	Good
526 Thornless Honey-locust	Gleditsia triacanthos inermis	34	8 No	Good
527 Thornless Honey-locust	Gleditsia triacanthos inermis	34	8 No	Good
528 Thornless Honey-locust	Gleditsia triacanthos inermis	33	8 No	Good
529 Thornless Honey-locust	Gleditsia triacanthos inermis	20	8 No	Good
530		27	8 No	Good
531 Russian Olive	Elaeagnus angustifolia	30	8 No	Poor
532 Hedge Maple	Acer campestre	33	10 No	Good
533 White Spruce	Picea glauca	38	12 No	Good
534 White Spruce	Picea glauca	38	12 No	Good
535 European Mountain-ash	Sorbus aucuparia	28	8 No	Poor

F2C Fundadan Mauntain ash	Carlos and an in	25	C N -	Deen
536 European Mountain-ash	Sorbus aucuparia	35	6 No	Poor
537 Common Apple	Malus pumila	30	8 No	Good
538 Norway Maple	Acer platanoides	50	12 No	Fair
539 European Mountain-ash	Sorbus aucuparia	20	6 Yes	Poor
540 Norway Maple	Acer platanoides	33	12 No	Fair
541 Norway Maple	Acer platanoides	47	12 No	Good
542 Norway Maple	Acer platanoides	40	12 Yes	Poor
543 Common Apple	Malus pumila	25	8 No	Good
544 Common Apple	Malus pumila	34	8 No	Good
545 English Oak	Quercus robur	29	10 No	Good
546 Norway Maple	Acer platanoides	21	10 No	Fair
547 Norway Maple	Acer platanoides	21	8 No	Good
548 Common Apple	Malus pumila	25	8 No	Good
549 Thornless Honey-locust	Gleditsia triacanthos inermis	45	12 No	Good
550 Thornless Honey-locust	Gleditsia triacanthos inermis	21	10 No	Fair
551 Thornless Honey-locust	Gleditsia triacanthos inermis	39	12 No	Good
552 Thornless Honey-locust	Gleditsia triacanthos inermis	29	10 No	Good
553 Thornless Honey-locust	Gleditsia triacanthos inermis	40	12 No	Good
554 Thornless Honey-locust	Gleditsia triacanthos inermis	35	12 No	Good
555 Thornless Honey-locust	Gleditsia triacanthos inermis	32	10 No	Good
556 White Spruce	Picea glauca	31	10 No	Good
557 White Spruce	Picea glauca	29	8 No	Fair
558 White Spruce	Picea glauca	30	12 No	Good
559 Russian Olive	Elaeagnus angustifolia	34	10 No	Fair
560 Russian Olive	Elaeagnus angustifolia	44	12 No	Good
561 Russian Olive	Elaeagnus angustifolia	33	10 No	Fair
562 White Spruce	Picea glauca	28	10 No	Good
563 White Spruce	Picea glauca	23	10 No 10 Yes	Dead
564 White Spruce	Picea glauca	30	10 No	Fair
565 White Spruce	Picea glauca	30	10 NO 10 No	Good
566 Black Pine	Pinus nigra	38	10 NO 12 No	Good
567 Black Pine	-	44	12 NO 12 No	Fair
568 Black Pine	Pinus nigra Binus nigra	44 42	12 NO 12 NO	Good
	Pinus nigra			
569 Black Pine	Pinus nigra	35	12 No	Fair
570 Black Pine	Pinus nigra	36	10 No	Good
571 Black Pine	Pinus nigra	40	12 No	Good
572 White Willow	Salix alba	30	10 No	Good
573 Norway Maple	Acer platanoides	40	12 No	Fair
574 Norway Maple	Acer platanoides	36	12 No	Good
575 Balsam Fir	Abies balsamea	21	10 No	Fair
576 Eastern White Pine	Pinus strobus	32	12 No	Good
577 Eastern White Pine	Pinus strobus	35	12 No	Good
578 Eastern White Pine	Pinus strobus	26	10 No	Good
579 Little-leaf Linden	Tilia cordata	76	15 No	Fair
580 Black Walnut	Juglans nigra	66	15 No	Good
581 Black Walnut	Juglans nigra	108	20 No	Good
582 Black Pine	Pinus nigra	39	10 No	Fair
583 White Ash	Fraxinus americana	35	12 Yes	Dead
584 Little-leaf Linden	Tilia cordata	39	15 No	Good
585 Bur Oak	Quercus macrocarpa	47	15 No	Fair
586 Silver Maple	Acer saccharinum	99	20 No	Good
587 Manitoba Maple	Acer negundo	58	15 No	Fair
588 White Ash	Fraxinus americana	30	12 No	Fair

Appendix E3 List of Birds Heard and Observed



September 2018

Appendix C: Bird Species Observed in the Study Area

Scientific Name	Common Name	SARA ¹	ESA ²	SRank ³	Breeding Evidence ⁴
Agelaius phoeniceus	Red-winged Blackbird			S4	P
Bombycilla cedrorum	Cedar Waxwing			S5B	S
Buteo jamaicensis	Red-tailed Hawk			S5	S
Cardinalis cardinalis	Northern Cardinal			S5	S
Carduelis tristis	American Goldfinch			S5B	S
Cyanocitta cristata	Blue Jay			S5	S
Dumetella carolinensis	Gray Catbird			S4B	H/S
Hirundo rustica	Barn Swallow	THR	SC	S4B	Х
lcterus galbula	Baltimore Oriole			S4B	H/S
Larus delawarensis	Ring-billed Gull			S5B,S4N	F/O
Melospiza melodia	Song Sparrow			S5B	S
Molothrus ater	Brown-headed Cowbird			S4B	S
Passer domesticus	House Sparrow			SNA	H/S
Picoides pubescens	Downy Woodpecker			S5	S
Poecile atricapillus	Black-capped Chickadee			S5	S
Quiscalus quiscula	Common Grackle			S5B	Х
Setophaga petechia	Yellow Warbler			S5B	S
Sturnus vulgaris	European Starling			SNA	H/S
Turdus migratorius	American Robin			S5B	S
Zenaida macroura	Mourning Dove			S5	H/S

¹Federal Species at Risk Act (2002).

² Provincial Endangered Species Act (2007).

³ Provincial Conservation Ranking (SRank).

⁴ Breeding Evidence (Cadman et al. 2007): X = observed; H = observed in suitable breeding habitat; S = singing male; P = pair; F/O = flyover.



Appendix E4 Species at Risk



January 2023

Appendix D: Species at Risk and Species of Conservation Concern with the Potential to Occur within the Study Area

Appendix D: Species at R	isk and species (i within the study Area	1		1		
Common Name	Scientific Name	SARA Status ¹	ESA Status ²	SRank ³	Information Source ⁴	Observed in the Field	Habitat Requirements ²	Potential Habitat in the Study Area	Rationale for Potential to Occur	Potential Impact of Project on Species and/or Habitat
Birds			•		1					
Bank Swallow	Riparia riparia	THR	THR	S4B	OBBA, eBird	No	It nests in a wide variety of naturally and anthropogenically created vertical banks, which often erode and change over time including aggregate pits and the shores of large lakes and rivers.	No	N/A	No potential impacts to the species. Suitable habitat was not observed within the Study Areas.
Barn Owl	Tyto alba	END	END	S1	OBBA	No	Open areas such as fields, agricultural lands with scattered woodlots, buildings and/or orchards; grasslands, sedge meadows, marshes; snow-cover limits ability to catch prey; species has intolerance to severe cold; nests in hollow trees and live trees >46 cm dbh; also nests in barns, abandoned buildings.	No	N/A	No potential impacts to the species. Suitable habitat was not observed within the Study Areas.
Barn Swallow	Hirundo rustica	THR	SC	S4B	OBBA, eBird, iNaturalist	Yes	Farmlands or rural areas; cliffs, caves, rock niches; buildings or other man-made structures for nesting; open country near bodies of water.	Yes	Man-made structures	Potential for impacts to the species if present. Minimal potential for impacts if mitigation measures are implemented.
Bobolink	Dolichonyx oryzivorus	THR	THR	S4B	OBBA, eBird	No	Generally prefers open grasslands and hay fields. In migration and in winter uses freshwater marshes and grasslands.	No	N/A	No potential impacts to the species. Suitable habitat was not observed within the Study Areas.
Chimney Swift	Chaetura pelagica	THR	THR	S4B,S4N	OBBA, eBird	Yes	Commonly found in urban areas near buildings; nests in hollow trees, crevices of rock cliffs, chimneys; highly gregarious; fees over open water.	Yes	Chimneys, buildings	Potential for impacts to the species if present. Minimal potential for impacts if mitigation measures are implemented.
Common Nighthawk	Chordeiles minor	THR	SC	S4B	OBBA, eBird	No	Open ground; clearings in dense forests; ploughed fields; gravel beaches or barren areas with rocky soils; open woodlands; flat gravel roofs.	No	N/A	No potential impacts to the species. Suitable habitat was not observed within the Study Areas.
Eastern Meadowlark	Sturnella magna	THR	THR	S4B	OBBA, eBird	No	Generally prefers grassy pastures, meadows and hay fields. Nests are always on the	No	N/A	No potential impacts to the species. Suitable habitat was not

18-7554



January 2023

Common Name	Scientific Name	SARA Status ¹	ESA Status ²	SRank ³	Information Source ⁴	Observed in the Field	Habitat Requirements ²	Potential Habitat in the Study Area	Rationale for Potential to Occur	Potential Impact of Project on Species and/or Habitat
							ground and usually hidden in or under grass clumps.			observed within the Study Areas.
Eastern Wood-pewee	Contopus virens	SC	SC	S4B	OBBA, eBird	No	Open, deciduous, mixed or coniferous forest; predominated by oak with little understory; forest clearing, edges; farm woodlots, parks.	No	N/A	No potential impacts to the species. Suitable habitat was not observed within the Study Areas.
Peregrine Falcon	Falco peregrinus	SC	SC	S3B	OBBA, eBird, iNaturalist	No	Rock cliffs, crags, especially situated near water; tall buildings in urban centres; threatened by chemical contamination; reintroduction efforts have been attempted in numerous locations throughout Ontario.	No	N/A	No potential impacts to the species. Suitable habitat was not observed within the Study Areas.
Wood Thrush	Hylocichla mustelina	THR	SC	S4B	OBBA, eBird	No	Nests mainly in second-growth and mature deciduous and mixed forests, with saplings and well-developed understory layers. Prefers large forest mosaics, but may also nest in small forest fragments.	No	N/A	No potential impacts to the species. Suitable habitat was not observed within the Study Areas.
Fish										
Redside Dace	Clinostomus elongatus	END	END	S2	City	No	Pools and slow-moving areas of small streams and headwaters with gravel bottoms. Generally in areas with overhanging grasses and shrubs.	No	N/A	No potential impacts to the species. Suitable habitat was not observed within the Study Areas.
Insects	μ <u></u>		<u></u>	<u></u>	-	<u>.</u>	•			
Monarch	Danaus plexippus	SC	SC	S2N,S4B	City, iNaturalist	No	Monarch are commonly found in meadow habitats, abandoned farmland and roadsides where milkweed and wildflowers (such as goldenrods, asters and purple loosestrife) are abundant.	No	N/A	No potential impacts to the species. Suitable habitat was not observed within the Study Areas.
Mammals										
Eastern Small-footed Myotis	Myotis leibii		END	\$2\$3	MWH	No	Overwintering habitat: Caves and mines that remain above 0 degrees Celsius Maternal Roosts: primarily under loose rocks on exposed rock outcrops, crevices and cliffs,	Yes	Deciduous forest	Potential for impacts to the species if present. Minimal potential for impacts if mitigation measures are implemented.



January 2023

Common Name	Scientific Name	SARA Status ¹	ESA Status ²	SRank ³	Information Source ⁴	Observed in the Field	Habitat Requirements ²	Potential Habitat in the Study Area	Rationale for Potential to Occur	Potential Impact o Project on Species and/or Habitat
							and occasionally in buildings, under bridges and highway overpasses and under tree bark.			
Gray Fox	Urocyon cinereoargenteus	THR	THR	S1	MWH	No	Hardwood forests with a mix of fields and woods; swamps; wooded, brushy or rocky habitats; woodland farmland edge; old fields with thickets; dens in hollow log or tree; individual has numerous winter dens throughout its range which is > 40 ha.	No	N/A	No potential impacts the species. Suitabl habitat was not observed within the Study Areas.
Little Brown Myotis	Myotis lucifugus	END	END	S4	MWH	No	Uses caves, quarries, tunnels, hollow trees or buildings for roosting; winters in humid caves; maternity sites in dark warm areas such as attics and barns; feeds primarily in wetlands, forest edges.	Yes	Deciduous forest	Potential for impacts the species if presen Minimal potential for impacts if mitigation measures are implemented.
Northern Myotis	Myotis septentrionalis	END	END	\$3	MWH	No	Hibernates during winter in mines or caves; during summer males roost alone and females form maternity colonies of up to 60 adults; roosts in houses, manmade structures but prefers hollow trees or under loose bark; hunts within forests, below canopy.	Yes	Deciduous forest	Potential for impacts the species if preser Minimal potential fo impacts if mitigatio measures are implemented.
Tri-colored Bat	Pipistrellus subflavus	END	END	\$3?	MWH	No	Can be found in a variety of forested habitats. They form day roosts and maternity colonies in older forest and occasionally in barns or other structures, and overwinter in caves. They forage over water and along streams in the forest.	Yes	Deciduous forest	Potential for impacts the species if presen Minimal potential for impacts if mitigation measures are implemented.
S	_,		<u>I</u>	1	1	1	1	ıl		1
Butternut	Juglans cinerea	END	END	\$3?	iNaturalist		Usually grows alone or in small groups in deciduous forests. It prefers moist, well-drained soil and is often found along streams. It is also found on	Yes	Deciduous forest	Potential for impacts the species if presen Minimal potential fo impacts if mitigation measures are



January 2023

Common Name	Scientific Name	SARA Status ¹	ESA Status ²	SRank ³	Information Source ⁴	Observed in the Field	Habitat Requirements ²	Potential Habitat in the Study Area	Rationale for Potential to Occur	Potential Impact of Project on Species and/or Habitat
							well-drained gravel sites and rarely on dry rocky soil. This species does not do well in the shade, and often grows in sunny openings and near forest edges.			implemented.
Herptiles			<u>+</u>			4	•			-
Blanding's Turtle	Emydoidea blandingii	THR	THR	S3	OHA, City	No	Shallow water marshes, bogs, ponds or swamps, or coves in larger lakes with soft muddy bottoms and aquatic vegetation; basks on logs, stumps, or banks; surrounding natural habitat is important in summer as they frequently move from aquatic habitat to terrestrial habitats; hibernates in bogs; not readily observed.	No	N/A	No potential impacts to the species. Suitable habitat was not observed within the Study Areas.
Eastern Musk Turtle	Sternotherus odoratus	THR	SC	S3	OHA, City	No	Aquatic, except when laying eggs; shallow slow moving water of lakes, streams, marshes and ponds; hibernate in underwater mud, in banks or in muskrat lodges; eggs are laid in debris or under stumps or fallen logs at water's edge; often share nest sites; sometimes congregate at hibernation sites; not readily observed.	No	N/A	No potential impacts to the species. Suitable habitat was not observed within the Study Areas.
Northern Map Turtle	Graptemys geographica	SC	SC	S3	City	No	This species is found in rivers and lakeshores, with a preference for slow moving currents, muddy bottoms, and abundant aquatic vegetation. Through spring and summer, it needs suitable basking sites on emergent rocks and fallen trees, with an unobstructed view from which it can drop immediately into the water if startled. Northern Map Turtle require high-quality water that supports the female's mollusc prey. In winter, individuals hibernate on the bottom of deep, slow-moving sections of river.		N/A	No potential impacts to the species. Suitable habitat was not observed within the Study Areas.



January 2023

Common Name	Scientific Name	SARA Status ¹	ESA Status ²	SRank ³	Information Source ⁴	Observed in the Field	Habitat Requirements ²	Potential Habitat in the Study Area	Rationale for Potential to Occur	Potential Impact of Project on Species and/or Habitat
Snapping Turtle	Chelydra serpentina	SC	SC	S3	City, iNaturalist	No	Permanent, semi-permanent fresh water; marshes, swamps or bogs; rivers and streams with soft muddy banks or bottoms; often uses soft soil or clean dry sand on south-facing slopes for nest sites; may nest at some distance from water; often hibernate together in groups in mud under water; home range size ~28 ha.	No	N/A	No potential impacts to the species. Suitable habitat was not observed within the Study Areas.

¹Federal Species at Risk Act (SARA), 2002

² Provincial Endangered Species Act, 2007

³ Provincial Conservation Ranking (Srank): S1 - Critically imperilled, S2 – Imperiled, S3 – Vulnerable, S4 - Apparently secure; B – Breeding.

⁴Information Source: OBBA = Ontario Breeding Bird Atlas; MWH = Mammals Atlas; OHA = Ontario Herpetofaunal Atlas; City = City of Toronto; eBird = eBird Canada species maps; iNaturalist = iNaturalist species maps.



Appendix F1 Etobicoke Greenway Trail





Etobicoke Greenway Reimagining the Corridor Summary Memo

March 2023



Table of Contents

PART 1: INTRODUCTION	3
Overview	3
Purpose	3
Design Process, Stakeholders and References	3
NEXT STEPS	4
PART 2: COMMUNITY ENGAGEMENT	5
Community Engagement Overview	5
Community Open House Round #1	5
Community Walks	5
Reimagining the Corridor Design Workshops	6
Community Open House Round #2	6
Public Input and Comments	6
What We Asked	
What We Heard	
PART 3: DESIGN OVERVIEW	8
Design Context	8
DESIGN PRINCIPLES	8
TECHNICAL PARAMETERS	9
Corridor Design Concept	10
Path	
Naturalized Meadows	
Pollinators	
Mown Areas: Meadow Rooms and Buffers	
Amenities	



Part 1: Introduction

Overview

The Etobicoke Greenway project is approximately 6.5 km long and connects Richview Transmission Station (TS) at the north to Manby TS at the south end. Hydro One is developing a shared vision to reimagine this corridor as part of the Project. Hydro One is exploring the possibility of investing in the corridor as a publicly accessible asset that can be enjoyed by the community once the project is complete.

The preliminary design concept for the Etobicoke Greenway balances public input with Hydro One's technical and safety considerations. The preliminary 10% design of the corridor features approximately 4.5 kilometers of trails with meadows, pollinator plantings, trail amenities and five frequently mown spaces for recreational activities within the 70-hectare greenspace. Please see Appendix A Individual Segment Maps and Appendix B Etobicoke Greenway Concept Map for additional details.

Purpose

The purpose of this summary report is to outline the process as well as the public and technical inputs that contributed to the 10% design concept for the Etobicoke Greenway. It introduces the preliminary design concept and key features, and how these features are located in each of the eighteen individual segments of the corridor.

Design Process, Stakeholders and References

Community engagement for the design process leading to the Etobicoke Greenway Design Concept (10%) was undertaken by Hydro One, Beth Kapusta, gh3 architects and Dillon Consulting Ltd. Information gathering from the following sources shaped the design principles, the technical parameters, the overall preliminary design concept, choice, and placement of amenities:

- Hydro One Technical Review Subject Matter Experts;
- Toronto Region Conservation Authority (TRCA);
- City of Toronto Parks, Forestry and Recreation; City of Toronto Transportation Services;
- Community Members & Advocacy Groups;
- Infrastructure Ontario (IO);
- Elected officials; and,
- Toronto and District School Board (TDSB).

The following documents, standards, studies, and sources have been referenced to shape the 10% design of the Etobicoke Greenway:



- Hydro One Secondary Land Use Requirements/Property Management Process (SLU);
- Toronto Multi-use Trail Design Guidelines (January 2015);
- Crime Prevention Through Environmental Design (CPTED, <u>https://cptedcanada.com/cpted-principles/</u>);
- Accessibility for Ontarians with Disabilities Act (AODA Policy Guidelines for the Design of Public Spaces, April 2014);
- Hydro One Compatible Species List; and,
- Hydro One internal engineering documentation.

Next Steps

The concept design will continue to evolve through ongoing conversation with key stakeholders as well as Hydro One and technical consulting experts. A more refined version of the corridor design will be presented to the public when the design process has advanced sufficiently. The following are the most significant issues that will shape the next stage of design:

- Achieving a more detailed understanding of the partnership with TRCA around Mimico Creek, along with development of path and planting plans;
- An understanding of City of Toronto pathway standards and partnership opportunities;
- Path refinement in specific areas to meet detailed technical requirements with input from City of Toronto depending on the desire for Multi Use Pathway (MUP) standards;
- Resolution of City of Toronto interface issues such curb cuts, road crossings, signage, etc.;
- Impact of grounding studies on path/amenity location and materials;
- Seeking traditional and cultural input and feedback from Mississaugas of the Credit First Nation's cultural committee;
- Design development of individual segments that may adjust location of paths/buffers due to site-specific features such as vegetation, technical considerations, and other factors;
- Considerations for signage, including orientation/trailhead signs, trail etiquette/regulation/warning signs, route markers/trail direction signs, and interpretive signs;
- Continuing discussions with TDSB staff for amenities near schools; and,
- Confirmation of maintenance strategy for overall corridor.



Part 2: Community Engagement

Community Engagement Overview

A series of in-person and virtual community events invited input from the public on how they imagined using the corridor. The summary of these engagement sessions and the collected feedback can be found in the Etobicoke Greenway ESR Record of Consultation.

Community Open House Round #1

Community Open House #1 involved two in-person sessions, one in the south and one in the north part of the corridor, as well as a virtual presentation. The south session had 40 attendees, the north session 30 attendees, and the virtual session had 1138 participants. These sessions introduced the proposed project, the Class EA process, the idea of reimagining the corridor and invited preliminary community feedback.

St. Andrew's Presbyterian Church Islington 3819 Bloor Street West July 6, 2022, 6:00 – 8:00 p.m.

Martin Grove Baptist Church 35 Hedges Boulevard July 14, 2022, 6:00 – 8:00 p.m.

Virtual Community Open House July 21, 2022, 7:00 – 8:00 p.m.

Community Walks

Community walks in August 2022 provided opportunities for interested citizens to walk the corridor and draw attention to specific opportunities and challenges that might inform design. Walks took place on August 15 and August 17, with between 25 and 30 participants taking part on each day.

Walk #1 (from Dundas Street to Mattice Avenue) August 15, 2022, 6:00 to 7:00 p.m.

Walk #2 (from Mattice Avenue to Echo Valley Park) August 15, 2022, 7:00 to 8:00 p.m.

Walk #3 (from Echo Valley Park to North Heights Road) August 17, 2022, 6:00 to 7:00 p.m.

Walk #4 (from North Heights Road to Eglinton Avenue) August 17, 2022, 7:00 to 8:00 p.m.

Walk #5 (from Eglinton Avenue to Highway 401)



August 17, 2022, 6:00 to 7:00 PM

Reimagining the Corridor Design Workshops

St. Andrew's Presbyterian Church Islington 3819 Bloor Street West August 29, 2022, 2:00 to 4:00 p.m.; 6:00 to 8:00 p.m.

Members of the community participated in two workshops led by Beth Kapusta/gh3* architects on the Reimagining the Corridor design. The 27 community participants were introduced to design principles and technical parameters and invited to participate in a facilitated design exercise that saw the path and amenities placed on the corridor. The workshops resulted in a concept plan that validated the proposed location of the path and the main amenities.

Community Open House Round #2

St. Andrew's Presbyterian Church Islington 3819 Bloor Street West November 16, 2022, 1:00 to 3:00 p.m. November 17, 2022, 5:30 to 7:30 p.m.

Community Open House #2 involved afternoon and evening in-person public sessions, with 25 attendees at the first session, and 27 at the second. The purpose of these sessions was to provide stakeholders with an opportunity to receive an overall update on the project, including: the Class EA process, proposed line design, construction activities, potential project impacts and proposed mitigations. The preliminary concept of the shared vision for Reimagining the Corridor once the project has been completed was also shared.

For the Reimagining the Corridor component, a large Concept Map incorporating public input from the Design Workshop, as well as overhead and eye-level renderings of the design were presented, and attendees given the opportunity to ask questions of the project team. One outcome of this meeting was strong public endorsement for the substance of the plan and the accompanying engagement process.

Public Input and Comments

What We Asked

Members of the public, agency staff, elected officials and other interested parties provided input into reimagining the corridor at four in-person community open houses, a virtual open house, five corridor walks, two interactive design workshops, as well as surveys. At each, participants addressed these questions:

- 1. What activities do you currently do in the corridor?
- 2. Do you support making the Etobicoke Greenway publicly accessible?
- 3. What activities would you support if the Etobicoke Greenway were publicly accessible?
- 4. What landscape elements and amenities would you most like to see on the corridor?
- 5. Are there any specific design challenges you would like to identify?

Etobicoke Greenway Reimagining the Corridor Summary Memo Beth Kapusta/gh3* architects



What We Heard

The following is a summary of key observations that have translated into the preliminary design concept. For further detail on public comments, please reference the Record of Consultation.

Current Uses	The corridor is currently used for walking, running, dog walking, birdwatching, and recreational enjoyment	
Support for Public Access	There is strong interest in making the corridor publicly accessible	
Supported Activities	There is support for a design that includes trails, open spaces, and	
	other amenities	
Key Considerations and	Locating the trail in the middle of the corridor is preferable to	
Design Challenges	being close to adjacent properties	
	Placing amenities and activities near roads is preferable	
	Planting pollinators to provide more privacy is an innovative idea	
	Garbage pick-up and long-term maintenance should be considered	



Part 3: Design Overview

Design Context

While public access to corridor is currently not permitted, Hydro One sees the opportunity to use the project to provide safe public access to the corridor. Imagining the space of the corridor as an open greenspace and public path has the potential to complement the City of Toronto's network of existing and planned multi-use and dedicated cycling paths and green spaces. The corridor is located just north of a rapidly densifying area to the south along Dundas, and a dense residential neighbourhood on Eglinton, with mostly single-family residential homes in between.

TRCA Protected Areas

The future publicly accessible portion, now known as the Etobicoke Greenway, passes through two TRCA regulated areas, which offers the opportunity to increase biodiversity and meadow habitat near Mimico Creek near the middle of the corridor, and at the north end near Willowridge Park. Protecting the ecologically sensitive area at Mimico Creek at Echo Valley Park has been taken into consideration and informs the design of two TRCA areas. Hydro One is working closely with TRCA to mitigate environmental impacts, identify restoration priorities in Mimico Creek, and advance the design concept. This includes:

- Embankment stabilization, erosion control, shade planting
- Biodiversity enhancement including native species and pollinator planting, invasive species control
- Opportunities to connect to adjacent green space, landforms, features
- Stormwater runoff mitigation through plantings
- Additional opportunities for this part of the site that may include inputs from Indigenous communities.

Design Principles

The following principles inform the Etobicoke Greenway design at the highest level:

- **Safety:** design according to safety and technical parameters provided by HONI for maintenance and operations, as well as optimal human safety and security (CPTED) for those who use it;
- Accessibility and enjoyment: enhance the qualities of the corridor that permit more people to access, use, and enjoy it, including introducing accessibility features;
- **Equity and utility:** corridor amenities are distributed to provide the most value to the greatest number of users throughout the corridor;
- **Ease of maintenance:** simple, durable design with long-term ease of maintenance in mind; and,
- **Climate-forward thinking:** focus on biodiversity, naturalization, pollinator and wetlands enhancement at natural heritage feature areas, invasive species control.



Technical Parameters

The following technical parameters for the design were provided by Hydro One. They inform the selection, placement, and materials of amenities for the concept design. The preliminary concept was reviewed and revised through a September 8, 2022, workshop, and weekly meetings.

- General
 - No built, temporary, or planted elements shall project into the sway zone of wires;
 - All construction shall be properly grounded, preferably with no metal elements;
 - Build on Hydro One best practices for corridor user security, with considerations such as CPTED (Crime Prevention Through Environmental Design) and AODA where applicable;
 - There is a general preference for uses that encourage movement and passage through corridor, and public traffic under towers is not permitted; and
 - No additional lighting or water features.
- Path Design
 - Where possible, locate paths in the largest gap between towers and where no lines are located overhead, equidistant between towers;
 - Locate trail access threshold, curb cuts and trail separate from access road and access road curb cuts;
 - Introduce switchbacks to achieve gentler grades for paths on hills (max 5% grade); and
 - Locate paths to consider drainage conditions and avoid wet areas where possible. Where not possible, path may be built up and drainage introduced.
- Amenity Design
 - Compatible Secondary Land Uses are outlined in a HONI reference document but are still subject to technical review;
 - Public amenities preferably located at least 15m from tower base (less may be possible subject to location-specific review);
 - Augment typical post and chain barriers and service gates with trail demarcators at corridor thresholds/road right-of-way crossings; and
 - Amenities that require programs to be set up may be possible in the future depending on maintenance agreement.

Maintenance Concept

Several aspects of the design concept grow out the principle calling for "ease of maintenance: simple, durable design with long-term ease of maintenance in mind." A pragmatic mowing plan provides for differing mowing frequencies:

- Mown buffers next to paths and on the corridor perimeter areas are subject to more frequent mowing for vegetation control. Detailed mowing and maintenance plans will work around retained vegetation where applicable.
- The meadow rooms for dog walking and casual recreation are also subject to more frequent mowing.
- The main meadow areas require less frequent mowing, to discourage walking in areas other than designated paths.



- Pollinator planting areas near Mimico Creek and under towers will not require mowing, however they will require regular maintenance to discourage invasive species and encourage pollinators/biodiversity, subject to further TRCA and subject matter expert input.
- Additional measures to keep the corridor free of garbage include garbage cans located near roads for ease of pickup.

Corridor Design Concept

The five major design features of the corridor—paths, meadows, pollinators, mown areas, and amenities such as possible seating and signage—align with the primary features favoured by the public and comply with Hydro One's Secondary Land Use Requirements.

Path

The most significant feature of the proposed concept plan is an approximately 3m wide compacted limestone or asphalt path, which will be located along approximately 4.5 kilometers of the corridor. Much of the corridor's open greenspace is currently used by local residents for recreational purposes, with a number of "desire line" paths through the mown fields. Designated paths ensure that public use of the corridor will occur in the safest areas from a technical perspective.

The path will typically be located between the existing 230 kV lines on the west side of the corridor, which both optimizes the distance of the path from tower bases and provides the highest degree of privacy to adjacent properties. In keeping with the principle of accessibility, a firm and stable surface of compacted limestone or asphalt is intended to provide multi-use accessibility for pedestrians of all abilities as well as casual cyclists, with sufficient width provided for all users.

The concept design also indicates an "optional" trail on the steep hillsides north at south of Mimico Creek at Echo Valley Park. Further collaboration with TRCA on environmental impact and analysis of accessibility feasibility will shape the final design for this part of the corridor. Strong community support has been expressed for a path in this area, with the opportunity to create a connection to the City of Toronto multi-use trail that runs along Mimico Creek for pedestrians and cyclists alike. Figure 1 shows a sample path rendering. All renderings are for illustrative purposes only and implementation may differ.





Figure 1 Path Rendering



Naturalized Meadows Open meadows will be located along the path to encourage a more naturalized landscape through seeding with a native species "meadow mix" to enhance biodiversity and habitat. Naturalized meadows will feature low-maintenance species including native grasses, plants, and wildflowers.



Figure 2 Naturalized Meadows



Pollinators

Two areas near Mimico Creek will be planted with native wildflowers and pollinator plants, which attract insects and animals fundamental to pollination. These areas include and extend beyond the TRCA areas to enhance biodiversity, and to function as privacy buffer to adjacent properties since the hydro corridor is narrow near Mimico Creek. Pollinators will also be planted under tower bases next to paths to keep pedestrians from walking under the towers but still permit maintenance access when required.



Figure 3 Pollinator buffer renderings



Mown Areas: Meadow Rooms and Buffers

Five 'meadow rooms' consisting of frequently mown areas that encourage a variety of recreational uses—from dog areas to casual sports—will be located along the path. The meadow rooms are located near the areas of highest use (north and south ends of the corridor, near highest residential density) and where current uses by dog walkers and residents indicate current and future need, including south of Burnhamthorpe where a new meadow room anticipates significant density/population increase in the next few years with new towers on Dundas Street and Jopling Avenue. These areas are located where they are most buffered and isolated from adjacent residences. Some meadow rooms may be levelled in order to facilitate use for recreational sports, particularly those located near local schools, subject to consultation with local school boards. Mown buffers will be introduced, taking the form of 3m wide, frequently mown strips located beside trails and 5m wide strips at the corridor perimeter next to adjacent properties.



Figure 4 Rendering of bird's eye view of meadow rooms



Amenities

Trail markers and signage may be located at thresholds where the path meets the sidewalk/road right-of-way. Seating and garbage cans may also be located primarily near road crossings for ease of maintenance, with some potentially also located near meadow rooms.

Adherence to the principle of "low maintenance" means that some amenities put forth by the public have not been included in the 10% Concept Plan. This includes amenities that generally require ongoing programming, with maintenance that goes beyond different heights and frequency of mowing and includes amenities such as fenced dog off-leash areas and allotment (community) gardens. Figure 5 is a bird's eye view of the northern section of the corridor that shows the low maintenance approach.

In the future, uses that appear in Hydro One's list of approved Secondary Land Uses and whose location has been vetted by internal Hydro One technical review may be considered. However, these uses do not appear on the concept design since it is not confirmed at this early stage of design how these programs would be set up and maintained. The public has been advised that it may be possible to organize and approach Hydro One in the next few years with program ideas for consideration, particularly in the case of allotment gardens. Since these gardens are generally found in corridors where City of Toronto is responsible for licensing the corridor, this amenity may depend on the maintenance agreement that ultimately applies to this corridor.





Figure 5 Bird's eye rendering of northern section



Appendix A

Individual Segment Maps

Segment 1: Dundas St W to Bloor St W Segment 2: Bloor St W to Mervyn Ave Segment 3: Mervyn Ave to Mattice Ave Segment 4: Mattice Ave to Goswell Rd Segment 5: Goswell Rd to Burnhamthorpe Rd Segment 6: Burnhamthorpe Rd to Rivercove Dr Segment 7: Rivercove Dr to Rathburn Road Segment 8: Rathburn Road to Beaverbrook Ave Segment 9: Beaverbrook Ave to North Heights Rd Segment 10: North Heights Road to Firwood Cres Segment 11: Firwood Cres to Princess Margaret Blvd Segment 12: Princess Margaret Blvd to Hedges Blvd Segment 13: Hedges Blvd to Martin Grove Rd/Winterton Dr Segment 14: Martin Grove Rd to Nottinghill Gate Segment 15: Nottinghill Gate to Eglinton Ave W Segment 16: Eglinton Ave W to Richgrove Drive Segment 17: Richgrove Drive to Longbourne Drive Segment 18: Longbourne Drive to 401

 \square

AUKLAND RD

0

7

 \Box

JOPLING AVES

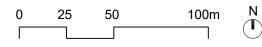
Dunda ST W

- PATH
- NATURALIZED MEADOW

BLOORSTW

ACORNAUE

- MEADOW ROOM
- 11, **3M MOWN BUFFER**
- **5M MOWN BUFFER** :::
- TRCA POLLINATOR AREA
- POLLINATOR PLANTING
- POLLINATOR RING
- TRAIL MARKER
- SEATING
- GARBAGE CAN (G.C)
- CURB CUT (C.C)
- **15M TOWER CLEARNANCE** \bigcirc
- HYDRO LINES ABOVE



SEGMENT 1 Dundas St W to Bloor St W

G

TYRE AVE

ASHBOURNEDR

JOPLING AVEN

 \square 1

RVYNAV

MEADOW ROOM

BLOOR ST W

ACORN AVE

5

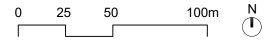
 \Box

JOPLIN

AUKLAND RO

DAVE

- PATH
- NATURALIZED MEADOW
- MEADOW ROOM
- 11, **3M MOWN BUFFER**
- **5M MOWN BUFFER** :::
- TRCA POLLINATOR AREA
- POLLINATOR PLANTING
- POLLINATOR RING
- TRAIL MARKER
- SEATING
- GARBAGE CAN (G.C)
- CURB CUT (C.C)
- **15M TOWER CLEARNANCE** Ο
- HYDRO LINES ABOVE



SEGMENT 2 Bloor St W to Mervyn Ave

- PATH
- NATURALIZED MEADOW

 \Box

ASHBOURNE DR

~ ~ OUR LADY OF PEACE CATHOLIC SCHOOL

 \Box

C

JOPLING AVEN

INN AVE

MEADON ROOM

ME

MATTICE AVE

EX.C.C

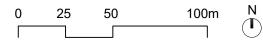
TYREAVE

]

ASHBOURNE DR

 \Box

- MEADOW ROOM
- 3M MOWN BUFFER
- 5M MOWN BUFFER
- TRCA POLLINATOR AREA
- POLLINATOR PLANTING
- POLLINATOR RING
- TRAIL MARKER
- SEATING
- GARBAGE CAN (G.C)
- CURB CUT (C.C)
- 15M TOWER CLEARNANCE
- HYDRO LINES ABOVE



SEGMENT 3 Mervyn Ave to Mattice Ave

- PATH
- NATURALIZED MEADOW

ASHBOURNE DR

TONW

C.C

LOCHWAY CR1

EX.C.C

FATING

GOSWELL RD

MATTICE AVE

EX.C.C

750

SOOR AVE N

z

OUR LADY OF PEACE CATHOLIC SCHOOL

BURNHAMHALL CRT

Jun Ling

- MEADOW ROOM
- 11, **3M MOWN BUFFER**
- **5M MOWN BUFFER** :::
- TRCA POLLINATOR AREA
- POLLINATOR PLANTING
- POLLINATOR RING
- TRAIL MARKER
- SEATING
- GARBAGE CAN (G.C)
- CURB CUT (C.C)
- **15M TOWER CLEARNANCE** Ο
- HYDRO LINES ABOVE

0	25	50	100m	N
				(\mathbf{I})

5]

SEGMENT 4 Mattice Ave to Goswell Rd



- LEGEND
- PATH
- NATURALIZED MEADOW

URTON AVE

RCF

 \square

WINGROVE HILL

ECHO VALLEY PARK

ECHO VALLEY RD

BURNHAMTHORPE RD

ALTERNATINE TRAL

CJC

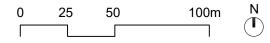
RIVERCOVE DR

SED C.C

TRC

TRCA LLINATOR AREA

- MEADOW ROOM
- 🥢 3M MOWN BUFFER
- 5M MOWN BUFFER
- TRCA POLLINATOR AREA
- POLLINATOR PLANTING
- POLLINATOR RING
- TRAIL MARKER
- SEATING
- GARBAGE CAN (G.C)
- CURB CUT (C.C)
- 15M TOWER CLEARNANCE
- HYDRO LINES ABOVE



SEGMENT 6 Burnhamthorpe Rd to Rivercove Dr

- LEGEND
- PATH
- NATURALIZED MEADOW

HAMPSHIRE HTS

RATHBURNRD

HALIBURTON AVE

RANDOM ST

HILLOROFT DR

0

TAS

5

HALIBURTON AVE

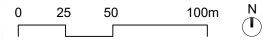
RIVERCOVEDR

TRCA

MEADOW ROOM

EDENWOOD DR

- 🥢 3M MOWN BUFFER
- 5M MOWN BUFFER
- TRCA POLLINATOR AREA
- POLLINATOR PLANTING
- POLLINATOR RING
- TRAIL MARKER
- SEATING
- GARBAGE CAN (G.C)
- CURB CUT (C.C)
- 15M TOWER CLEARNANCE
- HYDRO LINES ABOVE



SEGMENT 7 Rivercove Dr to Rathburn Rd

- PATH
- NATURALIZED MEADOW

GASTLEGATE PL

EX.C.C.

SHADOWBROOKDR

1

EDENWOOD DR

HAMPSHIE

BEAVERBROOKAVE

LLOYD MANOR RD

RATHBURN RD

TC D D D C C C

HHL

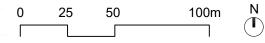
CITY G.C

- MEADOW ROOM
- 11, **3M MOWN BUFFER**

BEAVERBROOK AVE

5 GLEN AGAR DR

- ::: **5M MOWN BUFFER**
- TRCA POLLINATOR AREA
- POLLINATOR PLANTING
- POLLINATOR RING
- TRAIL MARKER
- SEATING
- GARBAGE CAN (G.C)
- CURB CUT (C.C)
- **15M TOWER CLEARNANCE**
- HYDRO LINES ABOVE



12

SEGMENT 8 Rathburn Rd to Beaverbrook Ave

NORTH HEIGHTS RD

OOD CRES

- PATH
- NATURALIZED MEADOW

BEAVERBROOKAVE

E GLEN AGAR DR

LESMA

NORTH HEIGHTS RD

LIOYO MANOR RD

SHADONBROOK DR

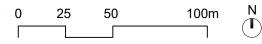
Ď

ASTLEGATE PL

BEA

EX.C.C.

- MEADOW ROOM
- 🧰 3M MOWN BUFFER
- 5M MOWN BUFFER
- TRCA POLLINATOR AREA
- POLLINATOR PLANTING
- POLLINATOR RING
- TRAIL MARKER
- SEATING
- GARBAGE CAN (G.C)
- CURB CUT (C.C)
- 15M TOWER CLEARNANCE
- HYDRO LINES ABOVE



SEGMENT 9 Beaverbrook Ave to N Heights Rd

N

THN ACAR DR

- PATH
- NATURALIZED MEADOW

ASHLAND AVE

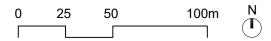
FIRWOOD CRES

NORTH HEIGHTS RD

4

BEAVERBROOKAVE

- MEADOW ROOM
- 🧰 3M MOWN BUFFER
- 5M MOWN BUFFER
- TRCA POLLINATOR AREA
- POLLINATOR PLANTING
- POLLINATOR RING
- TRAIL MARKER
- SEATING
- GARBAGE CAN (G.C)
- CURB CUT (C.C)
- 15M TOWER CLEARNANCE
- HYDRO LINES ABOVE



SEGMENT 10 N Heights Rd to Firwood Cres PRINCESS MARGARET BLVD

FATING

GIER REAR DR

[]

ASHLAND AVE

LIOTO MENOR BO

PRINCESS NARCARET BUD

FIRWOOD CRES

NORTH HEIGHTS RD

5

LEGEND

- PATH
- NATURALIZED MEADOW
- MEADOW ROOM
- 🧰 3M MOWN BUFFER
- 5M MOWN BUFFER
- TRCA POLLINATOR AREA
- POLLINATOR PLANTING
- POLLINATOR RING
- TRAIL MARKER
- SEATING
- GARBAGE CAN (G.C)
- CURB CUT (C.C)
- 15M TOWER CLEARNANCE
- HYDRO LINES ABOVE



SEGMENT 11 Firwood Cres to Princess Margaret Blvd

- PATH
- NATURALIZED MEADOW

EX.C.C

EX

HEDGES BLVD

G.C

Ω

JOHN G ALTHO

c.C

GLER AGAR DR

PRINCESS MARGARET BLVD

PENTLATOPL

- MEADOW ROOM
- 🧰 3M MOWN BUFFER
- 5M MOWN BUFFER
- TRCA POLLINATOR AREA
- POLLINATOR PLANTING
- POLLINATOR RING
- TRAIL MARKER
- SEATING
- GARBAGE CAN (G.C)
- CURB CUT (C.C)
- 15M TOWER CLEARNANCE
- HYDRO LINES ABOVE



SEGMENT 12 Princess Margaret Blvd to Hedges Blvd

- PATH
- NATURALIZED MEADOW

MARTIN GROVE RD

T

MEADOW ROOM

CIT

ROUNEL OF

EX.C.C

HEDGES BLVD

G.O

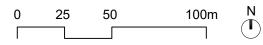
PRINCESS OF WALES CI

ARINGESS MARGARE

MARTIN GROVE RD

G.C.

- 3M MOWN BUFFER
- 5M MOWN BUFFER
- TRCA POLLINATOR AREA
- POLLINATOR PLANTING
- POLLINATOR RING
- TRAIL MARKER
- SEATING
- GARBAGE CAN (G.C)
- CURB CUT (C.C)
- 15M TOWER CLEARNANCE
- HYDRO LINES ABOVE



SEGMENT 13 Hedges Blvd to Martin Grove Rd/ Winterton Dr

୦

Ł

DALLEROX CRES

- PATH
- NATURALIZED MEADOW

PUMP

NOTINGHILL

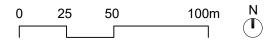
>

GT

STREATHAMPL

MARTIN GROVE RD

- MEADOW ROOM
- 🧰 3M MOWN BUFFER
- 5M MOWN BUFFER
- TRCA POLLINATOR AREA
- POLLINATOR PLANTING
- POLLINATOR RING
- TRAIL MARKER
- SEATING
- GARBAGE CAN (G.C)
- CURB CUT (C.C)
- 15M TOWER CLEARNANCE
- HYDRO LINES ABOVE



SEGMENT 14 Martin Grove Rd to Nottinghill Gate



Nottinghill Gate to Eglinton Ave W



5

D'OTE

- PATH
- NATURALIZED MEADOW

LONGBOURNE DR

 \diamond

92

REDGRANEDR

MILLOWROCK

 \diamond

- MEADOW ROOM
- 🧰 3M MOWN BUFFER
- 5M MOWN BUFFER
- TRCA POLLINATOR AREA
- IN DR 📕 POLLINATOR PLANTING
 - POLLINATOR RING
 - TRAIL MARKER
 - SEATING
 - GARBAGE CAN (G.C)
 - CURB CUT (C.C)
 - 15M TOWER CLEARNANCE
 - HYDRO LINES ABOVE

0 25 50 100m N

SEGMENT 17 Richgrove Dr to Longbourne Dr WILLOWRIE

RICHGROVEDR

TING

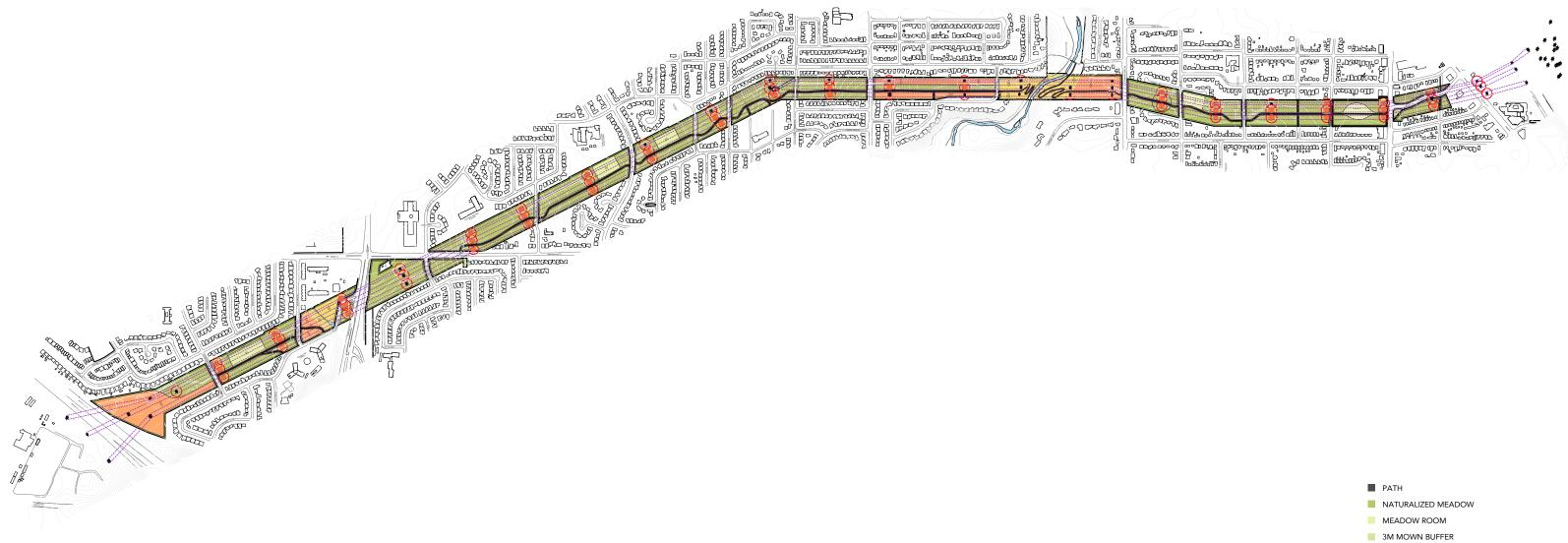
BIRCHLEAF





Appendix B

Etobicoke Greenway Concept Map



Etobicoke Greenway Concept Plan



200

100

 \mathbf{igodol}

500m