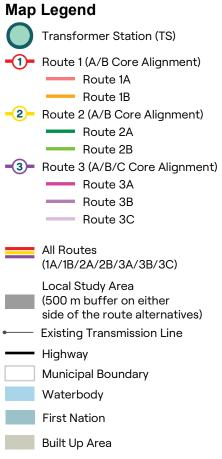
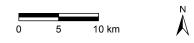
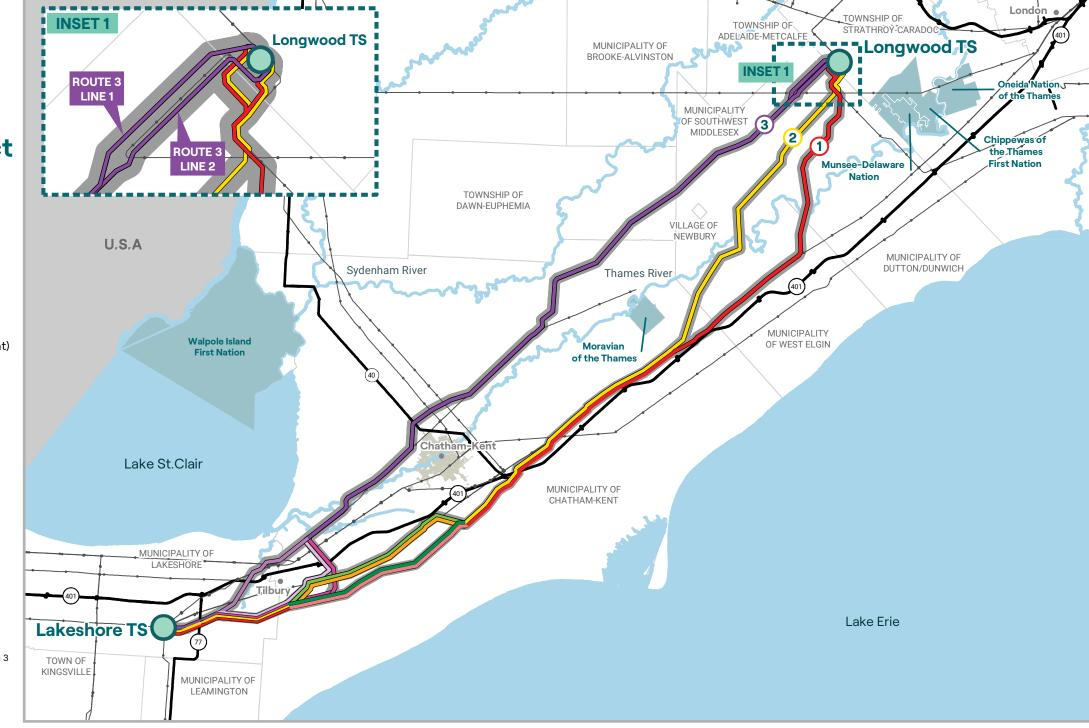


Longwood to Lakeshore Project



Note: With the exception of the section of Route 3 shown in inset 1, each route represents two transmission lines with parallel alignments. Each line has an assumed 60m right of way, pending detailed engineering.





Note: Please visit our online interactive map for a more detailed view and to provide your feedback: HydroOne.com/Longwood-to-Lakeshore.