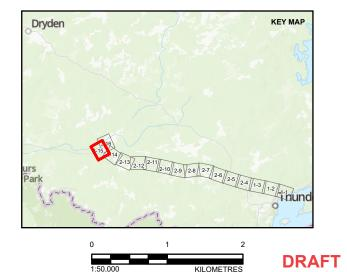


LEGEND

- GRAY FOX TARGETS
- ALTERNATIVE ROUTE 1
- ALTERNATIVE ROUTE 1C
- ALTERNATIVE ROUTE 2A
- ALTERNATIVE ROUTE 2B
- ALTERNATIVE ROUTE 2C
- LOCAL ROAD
- SECONDARY HIGHWAY
- ---- RAILWAY
- TRAIL
- WATERCOURSE
- LOCAL STUDY AREA
- WATERBODY



REFERENCE(S) BASE DATA COURTESY OF LAND INFORMATION ONTAIRO MNRF. IMAGERY COPYRIGHT © ESRI AND ITS LICENSORS. USED UNDER LICENSE, ALL RIGHTS RESERVED. PROJECTION: CSRS UTM ZONE 15 DATUM: NAD 83

CLIENT

HYDRO ONE NETWORKS INC.

PROJECT

WAASIGAN TRANSMISSION LINE

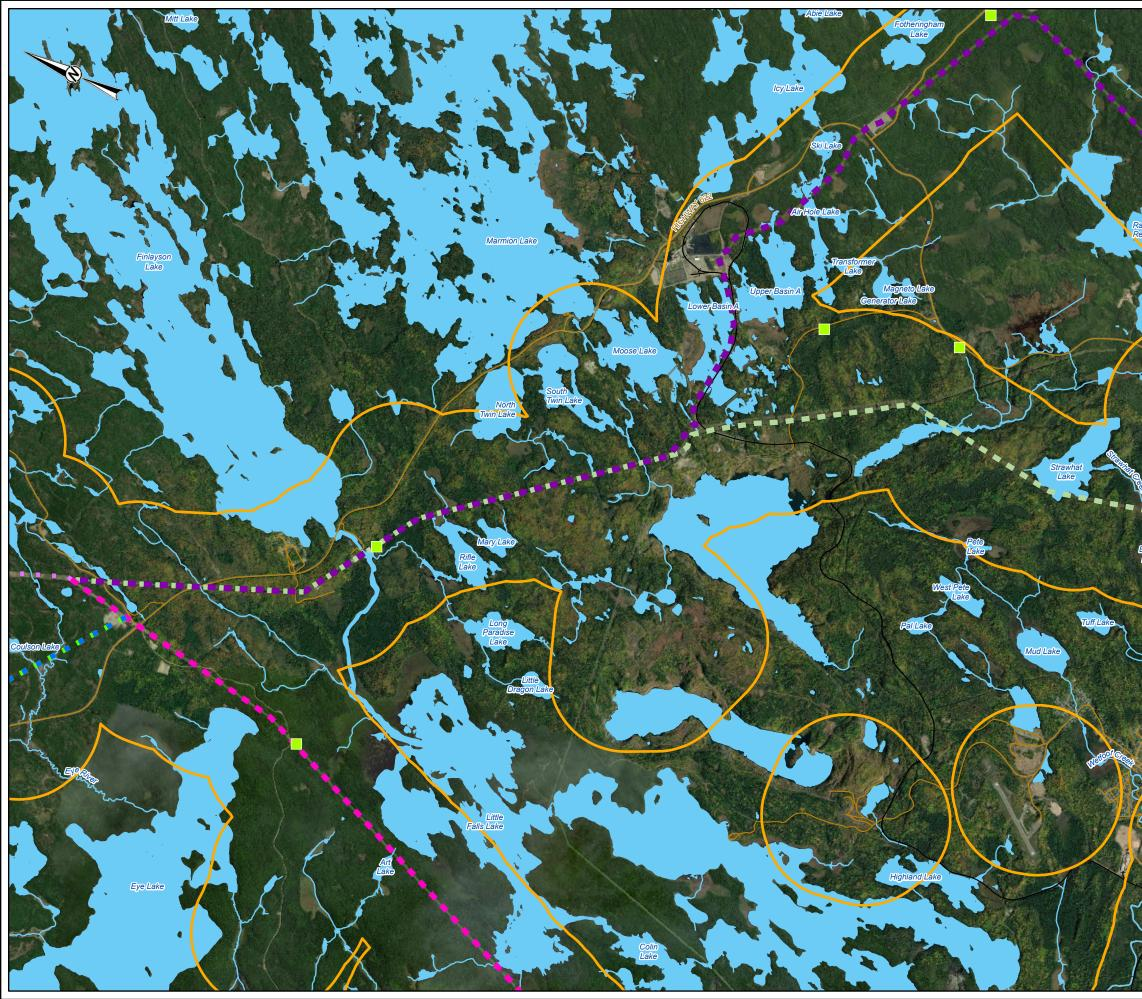
TITLE

GRAY FOX SURVEY LOCATIONS – ATIKOKAN

CONSULTANT

PROJECT NO. 20137728

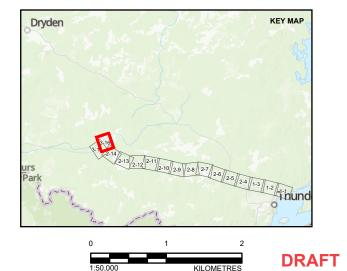
CONSULTANT		YYYY-MM-DD	YYYY-MM-DD 2022-06-09	
		DESIGNED	EG	
1121	GOLDE	R PREPARED	DB	
		REVIEWED		
		APPROVED		
PROJECT NO.	CONTROL	RE	EV.	FIGURE
20137728	0015	A		3-15



 FG	EN	п
 EG	EN	υ

	GRAY FOX TARGETS

- ALTERNATIVE ROUTE 2A
- ALTERNATIVE ROUTE 2B
- ALTERNATIVE ROUTE 2C
- ALTERNATIVE ROUTE 3A
- ALTERNATIVE ROUTE 3B
- ALTERNATIVE ROUTE 3C
- LOCAL ROAD
- RAILWAY
- ----TRAIL
- WATERCOURSE
- LOCAL STUDY AREA
- WATERBODY



REFERENCE(S) BASE DATA COURTESY OF LAND INFORMATION ONTAIRO MNRF. IMAGERY COPYRIGHT © ESRI AND ITS LICENSORS. USED UNDER LICENSE, ALL RIGHTS RESERVED. PROJECTION: CSRS UTM ZONE 15 DATUM: NAD 83

CLIENT

HYDRO ONE NETWORKS INC.

PROJECT WAASIGAN TRANSMISSION LINE

TITLE

GRAY FOX SURVEY LOCATIONS – ATIKOKAN

CONTROL

PROJECT NO. 20137728

CONSULTANT		YYYY-MM-DD	YYYY-MM-DD 2022-06-09	
		DESIGNED	EG	
1121	GOLDE	R PREPARED	DB	
		REVIEWED		
		APPROVED		
PROJECT NO.	CONTROL	F	REV.	FIGURE
20137728	0015	1	4	3-16