

VISUAL ASSESSMENT POTENTIAL SURVEY LOCATION

■ ■ ALTERNATIVE ROUTE 1

ALTERNATIVE ROUTE 1C

ALTERNATIVE ROUTE 2A

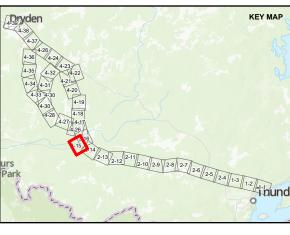
ALTERNATIVE ROUTE 2B

■ | ALTERNATIVE ROUTE 2C

LOCAL ROAD

SECONDARY HIGHWAY

WATERCOURSE



DRAFT

REFERENCE(S)
BASE DATA COURTESY OF LAND INFORMATION ONTAIRO MNRF. IMAGERY COPYRIGHT © ESRI AND ITS LICENSORS. USED UNDER LICENSE, ALL RIGHTS RESERVED.
PROJECTION: CSRS UTM ZONE 15 DATUM: NAD 83

HYDRO ONE NETWORKS INC.

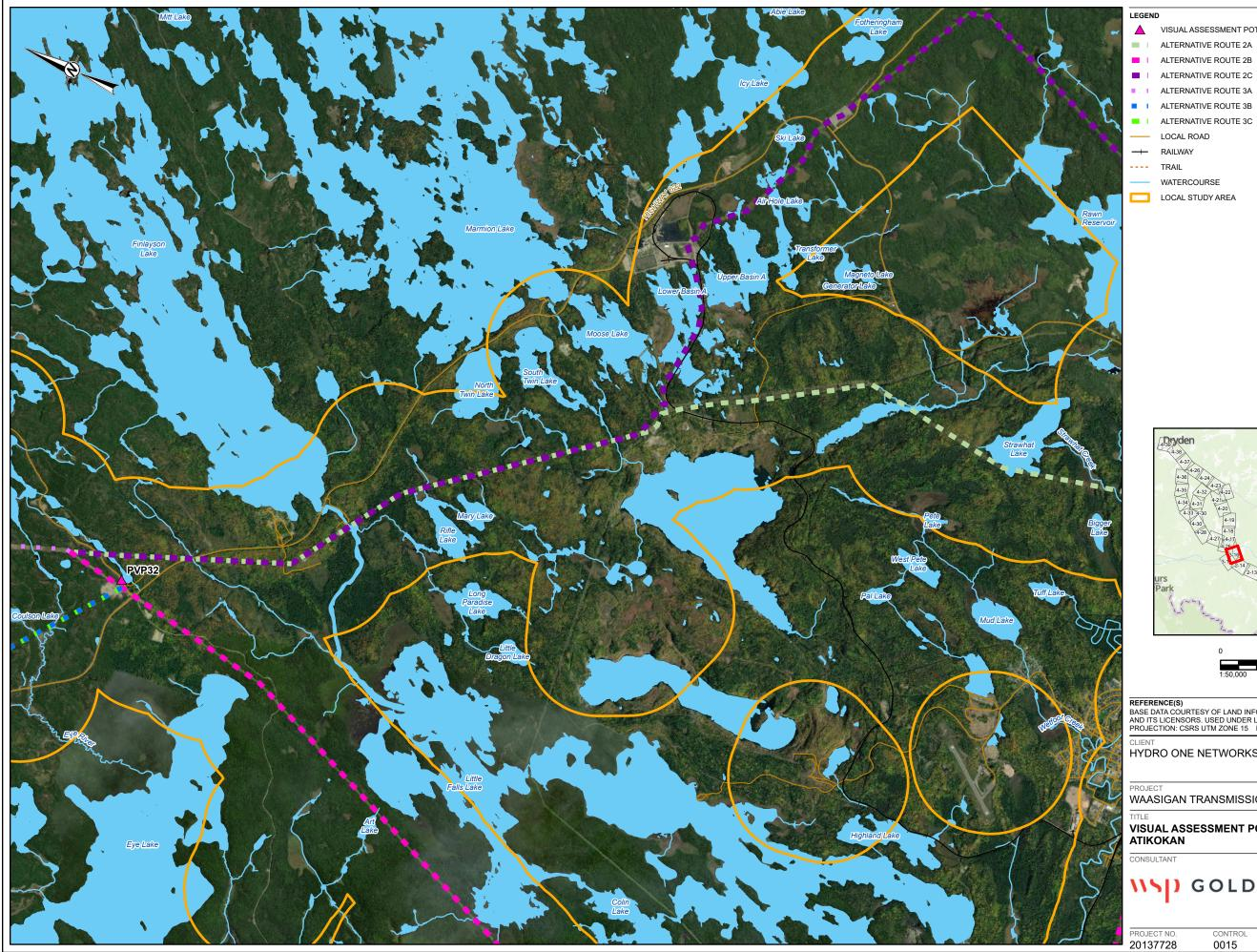
WAASIGAN TRANSMISSION LINE

VISUAL ASSESSMENT POTENTIAL SURVEY LOCATIONS – ATIKOKAN



YYYY-MM-DD 2022-08-30 DESIGNED REVIEWED

APPROVED FIGURE 3-15 CONTROL 0015



VISUAL ASSESSMENT POTENTIAL SURVEY LOCATION

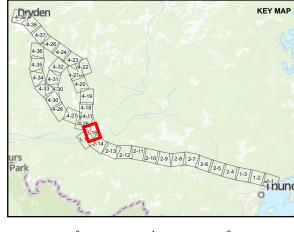
ALTERNATIVE ROUTE 2A

ALTERNATIVE ROUTE 2B

ALTERNATIVE ROUTE 2C

ALTERNATIVE ROUTE 3A

ALTERNATIVE ROUTE 3B



REFERENCE(S)
BASE DATA COURTESY OF LAND INFORMATION ONTAIRO MNRF. IMAGERY COPYRIGHT © ESRI AND ITS LICENSORS. USED UNDER LICENSE, ALL RIGHTS RESERVED.
PROJECTION: CSRS UTM ZONE 15 DATUM: NAD 83

HYDRO ONE NETWORKS INC.

WAASIGAN TRANSMISSION LINE

VISUAL ASSESSMENT POTENTIAL SURVEY LOCATIONS – ATIKOKAN

YYYY-MM-DD 2022-08-30 DESIGNED WSD GOLDER PREPARED REVIEWED APPROVED

DRAFT

FIGURE 3-16 CONTROL 0015