

Appendix B – Notifications, Invitations and Advertisements

This Page Intentionally Left Blank

Hydro One Networks Inc. 483 Bay Street North Tower, 12th Floor Toronto, Ontario, M5G 2P5 www.HydroOne.com

Tel: 416-779-0257

Email: Bruce. Hopper@HydroOne.com



Bruce Hopper

Environmental Planner, Environmental Services

May 28, 2018

Insert Contact Information

RE: Individual Environmental Assessment for the Lake Superior Link Project located between Wawa and Thunder Bay. Ontario.

Dear Insert Name.

Hydro One Networks Inc. (Hydro One) has initiated the Terms of Reference for an Environmental Assessment (EA) under the Ontario *Environmental Assessment Act* for the proposed Lake Superior Link project. The Independent Electricity System Operator's (IESO) Updated Assessment of the Need for the East-West Tie Expansion, 2017 states that a new transmission line "...continues to be the recommended alternative to maintaining a reliable and cost-effective supply of electricity in Northwestern Ontario for the long term." The EA will consider two route alternatives for a new double-circuit 230 kilovolt transmission line between Lakehead Transformer Station (TS) near Thunder Bay and Wawa TS near Wawa.

The attached Notice of Commencement and invitation to Community Information Centres will be published in local newspapers leading up to the June Community Information Centres

If you have further questions, please contact us at <u>Community.Relations@HydroOne.com</u> or 1-877-345-6799. Alternatively, you can contact Bruce Hopper at 416-779-0257 or Bruce.Hopper@HydroOne.com.

Sincerely,

Bruce Hopper

Environmental Planner

Hydro One Networks Inc.

Hydro One Networks Inc. Community Relations 483 Bay Street South Tower, 6th Floor Toronto, Ontario, M5G 2P5 www.HydroOne.com

Tel: 1-877-345-6799

Email: Community.Relations@HydroOne.com



May 28, 2018

Mayor *Insert Name* and Members of Council *Insert Contact Information*

Dear Mayor xxx and Council:

Hydro One Networks Inc. (Hydro One) has initiated the Terms of Reference for an Environmental Assessment (EA) under the Ontario *Environmental Assessment Act* for the proposed Lake Superior Link project. The Independent Electricity System Operator's (IESO) Updated Assessment of the Need for the East-West Tie Expansion, 2017 states that a new transmission line "...continues to be the recommended alternative to maintaining a reliable and cost-effective supply of electricity in Northwestern Ontario for the long term." The EA will consider two route alternatives for a new double-circuit 230 kilovolt transmission line between Lakehead Transformer Station (TS) near Thunder Bay and Wawa TS near Wawa.

The attached Notice of Commencement and invitation to Community Information Centres will be published in local newspapers leading up to the June Community Information Centres. The attached community flyer, which contains similar information, will be delivered to residents and interest groups in your community and along the project route.

We are eager to continue our conversation with local elected officials, and would like to offer you, Council and any interested staff a "preview" in the hour leading up to the public sessions. You are more than welcome to stay for the public session as well. If you would prefer to set up a meeting at a different time, please contact us at your earliest convenience.

If you have further questions, please contact us.

Sincerely,

Steven Mantifel

Manager, Special Projects

Attachments (2)

cc Insert Municipal Staff

Hydro One Networks Inc. Community Relations

483 Bay Street South Tower, 6th Floor Toronto, Ontario, M5G 2P5 www.HydroOne.com Tel: 1-877-345-6799
Email:
Community.Relations@HydroOne.com



May 28, 2018

Insert Address

Dear Insert Name:

Hydro One Networks Inc. (Hydro One) has initiated the Terms of Reference for an Environmental Assessment (EA) under the Ontario Environmental Assessment Act for the proposed Lake Superior Link project. The Independent Electricity System Operator's (IESO) Updated Assessment of the Need for the East-West Tie Expansion, 2017 states that a new transmission line "...continues to be the recommended alternative to maintaining a reliable and cost-effective supply of electricity in Northwestern Ontario for the long term." The EA will consider two route alternatives for a new double-circuit 230 kilovolt transmission line between Lakehead Transformer Station (TS) near Thunder Bay and Wawa TS near Wawa.

As a directly impacted property owner we are providing you with the attached Notice of Commencement and invitation to Community Information Centres. Within the notice you will find a schedule of when a Community Information Centre will be held in a community near you during the week of June 11, 2018. We encourage you to attend.

If you have questions or if you are not able to attend a Community Information Centre and would like to set up a meeting at a different time. Please contact us at Community.Relations@HydroOne.com or 1-877-345-6799.

Sincerely,

Jump Agm

Bruce Hopper

Environmental Planner

Hydro One Networks Inc. Community Relations 483 Bay Street South Tower, 6th Floor Toronto, Ontario, M5G 2P5 www.HydroOne.com

Tel: 1-877-345-6799

Email: Community.Relations@HydroOne.com



May 28, 2018

Update for the Lake Superior Link Project

Via email

Dear Resident:

Hydro One Networks Inc. (Hydro One) has initiated the Terms of Reference for an Environmental Assessment (EA) under the Ontario *Environmental Assessment Act* for the proposed Lake Superior Link project. The Independent Electricity System Operator's (IESO) Updated Assessment of the Need for the East-West Tie Expansion, 2017 states that a new transmission line "...continues to be the recommended alternative to maintaining a reliable and cost-effective supply of electricity in Northwestern Ontario for the long term." The EA will consider two route alternatives for a new double-circuit 230 kilovolt transmission line between Lakehead Transformer Station (TS) near Thunder Bay and Wawa TS near Wawa.

The attached Notice of Commencement and invitation to Community Information Centres will be published in local newspapers leading up to the June Community Information Centres. The attached community flyer, which contains similar information, will be delivered to residents and interest groups in your community and along the project route.

We are eager to continue our conversation with you and hope you are able to attend a meeting in your area.

If you have further questions, please contact us.

Sincerely,

Steven Mantifel

Manager, Special Projects

Attachments (2)



NOTICE OF COMMENCEMENT OF TERMS OF REFERENCE AND INVITATION TO COMMUNITY INFORMATION CENTRE Lake Superior Link Project – Hydro One Networks Inc.

Hydro One Networks Inc. (Hydro One) is initiating an Environmental Assessment (EA) under the Environmental Assessment Act for the proposed Lake Superior Link project. The Independent Electricity System Operator's (IESO) Updated Assessment of the Need for the East-West Tie Expansion, 2017 states that a new transmission line "...continues to be the recommended alternative to maintaining a reliable and cost-effective supply of electricity in Northwestern Ontario for the long term." The EA will consider two route alternatives for a new 400 km, double-circuit 230 kilovolt transmission line between Lakehead Transformer Station (TS) near Thunder Bay and Wawa TS near Wawa, as shown on the map. The reference route generally parallels Hydro One's existing East-West Tie transmission corridor with the exception of a new section of corridor near Dorion and a section that traverses around Pukaskwa National Park.

In March 2018, Hydro One hosted public information drop-ins along the project route to provide initial opportunities for stakeholders to learn more about the Lake Superior Link project, meet the project team and provide feedback. Hydro One is aware of the extensive consultation already completed on the reference route alternative and will make best efforts to streamline consultation and studies whenever possible.

The Planning Process

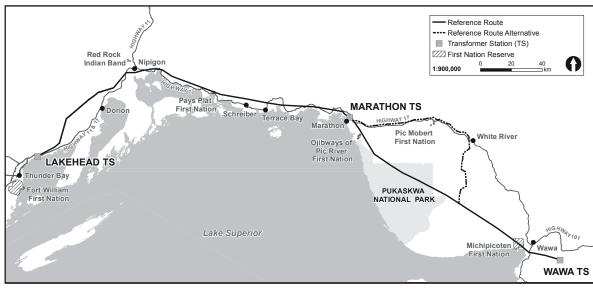
This EA will be carried out in accordance with the requirements of the Ontario Environmental Assessment Act. The first step is the preparation of a Terms of Reference (ToR) which will set out the framework and work plan for addressing Environmental Assessment Act requirements when preparing the EA, including an outline of the studies and consultation activities that will be undertaken. Important elements of this work will be to evaluate the reference route and reference route alternative, assess potential effects and determine measures to reduce or mitigate these effects.

A draft ToR will be made available for review and comment during early summer 2018. Hydro One anticipates that the ToR will be completed mid-summer 2018, at which point it will be submitted to the Minister of the Environment and Climate Change (Minister) for review and decision. If approved by the Minister, the EA will proceed as outlined in the ToR.

Consultation

Indigenous communities, government agencies, municipal officials, members of the public and other interested persons are encouraged to actively participate in the planning process. Consultation and engagement opportunities will be organized throughout the planning process and communicated via community newspaper advertisements, mailings and on the project website. Members of Hydro One's project team are always available to discuss the project with interested parties.

We will be hosting another round of Community Information Centres as outlined below to provide a project update and continue discussions about delivering tangible benefits to communities in the project area.



Please join us:

Monday, June 11, 2018

Thunder Bay 5 p.m. – 7:30 p.m. Valhalla Inn – Viking Room 1 Valhalla Inn Road

Nipigon

5 p.m. – 7:30 p.m. Royal Canadian Legion Branch 32 102 5th Street

Tuesday, June 12, 2018

Red Rock

12 p.m. – 2 p.m. Royal Canadian Legion Branch 226 43 Salls Street

Dorion

5 p.m. – 7:30 p.m. Dorion Community Centre 175 Dorion Loop Road

Terrace Bay

5 p.m. – 7:30 p.m.

Terrace Bay Cultural Centre, 13 Selkirk Avenue

Wednesday, June 13, 2018

Schreiber

5 p.m. – 7:30 p.m. Schreiber Municipal Gym 204 Alberta Street

Marathon

2 p.m. – 7 p.m. Marathon Centre Mall 2 Hemlo Drive

Thursday, June 14, 2018

White River

5 p.m. – 7:30 p.m. White River Community Centre 6 Winnipeg Street

Wawa

5 p.m. – 7:30 p.m. Royal Canadian Legion Branch 429 51 Broadway Avenue

Information gathered at these Community Information Centres will be used both to complete the ToR and to gather information toward completion of the EA.

For further information about this project, please contact:

Bruce Hopper, Environmental Planner Hydro One Networks Inc. T: 1-877-345-6799 / F: 416-345-6984 E: Community.Relations@HydroOne.com Website: www.HydroOne.com/LakeSuperiorLink

All personal information in a submission – such as name, address, telephone number and property location – is collected, maintained, and disclosed by the Ministry of the Environment and Climate Change for the purpose of transparency and consultation. The information is collected under the authority of the Environmental Assessment Act, or is collected and maintained for the purpose of creating a record that is available to the general public, as described in s. 37 of the Freedom of Information and Protection of Privacy Act. Personal information you submit will become part of a public record that is available to the general public unless you request that your personal information remain confidential. For more information, please contact the Ministry of the Environment and Climate Change's Freedom of Information and Privacy Coordinator at 416-327-1434.





AVIS — COMMENCEMENT DU CADRE DE RÉFÉRENCE ET INVITATION À UNE SÉANCE D'INFORMATION PUBLIQUE concernant le Projet du Corridor Lac Supérieur — Hydro One Networks Inc.

Hydro One Networks Inc. (Hydro One) entreprend actuellement, conformément à la Loi sur les évaluations environnementales de l'Ontario, une évaluation environnementale (EE) pour le Projet du Corridor Lac Supérieur. L'étude de la Société indépendante d'exploitation du réseau d'électricité (SIERE) – Updated Assessment of the Need for the East-West Tie Expansion, 2017 – qui évalue la nécessité d'étendre la ligne de connexion Est-Ouest existante, indique qu'une nouvelle ligne de transport « demeure la solution de rechange recommandée pour maintenir dans le long terme un approvisionnement d'électricité fiable et rentable dans le Nord-Ouest de l'Ontario ». L'EE examinera deux itinéraires possibles pour l'implantation d'une nouvelle ligne de transport à deux circuits à 230 kilovolts, qui s'étendrait sur 400 km entre le poste de transformation (PT) de Lakehead, près de Thunder Bay, et le PT de Wawa, près de Wawa (voir la carte). L'itinéraire de référence globalement suit en parallèle le corridor de connexion Est-Ouest existant de Hydro One, sauf qu'un nouveau tronçon de corridor est prévu près de Dorion et qu'une section de l'infrastructure traversant le parc national Pukaskwa serait modifiée. L'autre itinéraire de référence globalement suit en parallèle le corridor de connexion Est-Ouest existant de Hydro One, sauf en ce qui concerne ici aussi un nouveau tronçon de corridor prévu près de Dorion et un autre tronçon qui passera à l'extérieur du parc national Pukaskwa.

En mars 2018, Hydro One a tenu des haltes-information le long de l'itinéraire envisagé pour permettre aux intervenants de mieux se renseigner sur le Projet du Corridor Lac Supérieur, de rencontrer l'équipe responsable et de faire part de leurs commentaires. Hydro One est au courant de la vaste consultation qui a été déjà menée sur l'autre route de référence et fera tout son possible pour simplifier la consultation et les études.

Processus de planification

L'EE est menée conformément aux exigences de la Loi sur les évaluations environnementales (la Loi). La première étape consiste à préparer un cadre de référence qui établit le plan des travaux et études à mener en réponse aux exigences de la Loi; le cadre indique en particulier les études et les activités de consultation aui seront entreprises. Une partie importante des activités consistera à examiner l'itinéraire de référence envisagé et l'autre itinéraire de référence, d'en évaluer les effets potentiels et de déterminer les mesures à prendre pour réduire ou atténuer ces effets.

Une version provisoire du cadre de référence sera mise à la disposition de la collectivité pour examen et commentaires au début de l'été 2018. Hydro One pense que le cadre de référence sera achevé en milieu d'été, après quoi il sera présenté au ministre de l'Environnement et de l'Action en matière de changement climatique (le ministre) pour examen et décision. S'il est approuvé, Hydro Öne entamera l'étude environnementale conformément au cadre de référence.

Consultation

Nous encourageons les parties intéressées, notamment les collectivités autochtones, les organismes gouvernementaux, les dirigeants municipaux et les membres du public à prendre part activement au processus de planification. Des occasions de consultation et de participation seront organisées tout au long du processus de planification; elles seront annoncées dans les journaux locaux, au moyen d'envois postaux et sur le site Web du projet. Les membres de l'équipe Hydro One sont toujours disponibles pour discuter le projet avec les parties.

Nous tiendrons une autre série de séances d'information publique (voir ci-dessous) pour faire le point sur le projet et poursuivre les discussions sur les avantages tangibles que ce projet représente pour les collectivités de la région.

Itinéraire de référence -- Autre itinéraire de référen Poste de transformation (PT) Réserve Première Nation Bande indienne de Red Rock Ninigon PT DE MARATHON Pays Plat Marathor White River Première Nation Pic Mobert PT DE LAKEHEAD PARC NATIONAL PUKASKWA Fort William Lac Supérieur Première Nation PT DE WAWA

Joignez-vous à nous :

Lundi 11 juin 2018

Thunder Bay 17 h - 19 h 30 Valhalla Inn - Salle Viking

1 Valhalla Inn Road Nipigon

17 h - 19 h 30 Légion royale canadienne Filiale 32 - 102, 5° Rue

Mardi 12 juin 2018

Red Rock 12 h - 14 h

Légion royale canadienne, Filiale 226 43, rue Salls

Dorion

17 h - 19 h 30

Centre communautaire, 175 Dorion Loop Road

Terrace Bay 17 h - 19 h 30

Centre culturel, 13, avenue Selkirk

Mercredi 13 juin 2018

Schreiber

17 h - 19 h 30 Gymnase municipal 204, rue Alberta

Marathon

14 h - 17 h

Marathon Centre Mall 2 Hemlo Drive

Jeudi 14 juin 2018

White River

17 h - 19 h 30 Centre communautaire

6, rue Winnipeg

Wawa

17 h - 19 h 30

Légion royale canadienne Filiale 429 - 51, av. Broadway

L'information recueillie aux séances d'information sera utilisée pour la préparation du cadre de référence et de l'évaluation environnementale.

Pour d'autres renseignements sur ce projet, veuillez contacter :

Bruce Hopper, Planificateur environnemental

Hydro One Networks Inc.

Tél.: 1 877 345-6799 / Téléc.: 416 345-6984 Courriel: Community.Relations@HydroOne.com Site Web: www.HydroOne.com/LakeSuperiorLink

Tous les renseignements personnels requis lors de la soumission de commentaires, tels que le nom, l'adresse, le numéro de téléphone et l'adresse de la propriété, sont recueillis, conservés et divulgués par le ministère de l'Environnement et de l'Action en matière de changement climatique (MEACC) à des fins de transparence et de consultation. Ces renseignements sont recueillis en vertu de la Loi sur les évaluations environnementales ou sont recueillis et conservés dans le but de créer un dossier qui sera mis à la disposition du grand public, comme le prévoit l'article 37 de la Loi sur l'accès à l'information et la protection de la vie privée. Les renseignements personnels feront partie d'un dossier public qui sera à la disposition du grand public, sauf si vous demandez qu'ils soient tenus confidentiels. Pour obtenir de plus amples renseignements, veuillez contacter le coordonnateur de l'accès à l'information et de la protection de la vie privée du MEACC au 416 327-1434.





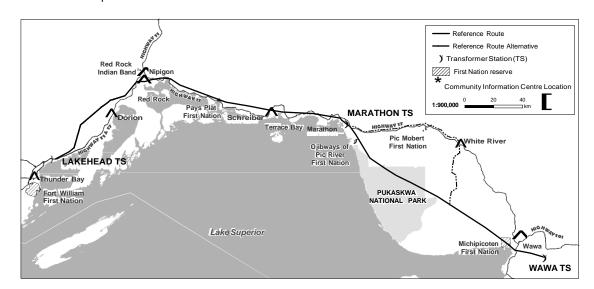


May 30, 2018

DEAR RESIDENT:

Powering northern Ontario is an important part of Hydro One's past and future. Hydro One has a vision for the North, which is why earlier this year we applied to the Ontario Energy Board for approval to construct a new transmission line between our Lakehead Transformer Station (TS) and our Wawa TS, as shown on the map below. Our project, the Lake Superior Link, is the most innovative and cost-effective solution for Ontario electricity customers. Hydro One is committed to delivering safe, reliable and affordable power to homes and businesses in the North.

We have initiated an Environmental Assessment (EA) under the *Environmental Assessment Act* for the proposed project. The EA will consider two route options for a new double-circuit 230 kilovolt transmission line between Lakehead Transformer Station (TS) near Thunder Bay and Wawa TS near Wawa, as shown on the map below. The reference route would primarily be built on or adjacent to Hydro One's existing East-West Tie transmission corridor, with the exception of a new corridor section near Dorion. Through Pukaskwa National Park, the existing line would be upgraded without widening the corridor. As shown below, the reference route alternative follows that same path, with the exception of a variance around Pukaskwa National Park.



WE WANT TO HEAR FROM YOU!

We started conversations with local communities in March during our first round of information drop-ins, and we would like to continue to speak with community members about how our proposed project will deliver tangible benefits. We will be hosting a series of Community Information Centres along the proposed route – please stop by to learn more about the EA process, get a project update, and provide your feedback.

FOR MORE INFORMATION, PLEASE CONTACT US:

Stephanie Hodsoll

Hydro One Community Relations

Tel: 1-877-345-6799

Email: Community.Relations@HydroOne.com www.HydroOne.com/LakeSuperiorLink

PLEASE JOIN US:

MONDAY, JUNE 11, 2018

Thunder Bay

5 P.M. – 7:30 P.M. Valhalla Inn Viking Room 1 Valhalla Inn Road

Nipigon

5 P.M. – 7:30 P.M. Royal Canadian Legion Branch 32 102 5th Street

TUESDAY, JUNE 12, 2018

Red Rock

12 P.M. – 2 P.M. Royal Canadian Legion Branch 226 43 Salls Street

Dorion

5 P.M. — 7:30 P.M. Dorion Community Centre 175 Dorion Loop Road

Terrace Bay

5 P.M. – 7:30 P.M. Terrace Bay Cultural Centre 13 Selkirk Avenue

WEDNESDAY, JUNE 13, 2018

Schreiber

5 P.M. – 7:30 P.M. Schreiber Municipal Gym 204 Alberta Street

Marathon

2 P.M. – 7 P.M. Marathon Centre Mall 2 Hemlo Drive

THURSDAY, JUNE 14, 2018

White River

5 P.M. – 7:30 P.M. White River Community Centre 6 Winnipeg Street

Wawa

5 P.M. – 7:30 P.M. Royal Canadian Legion Branch 429 51 Broadway Avenue

PROJETLAC DU CORRIDOR SUPÉRITUR

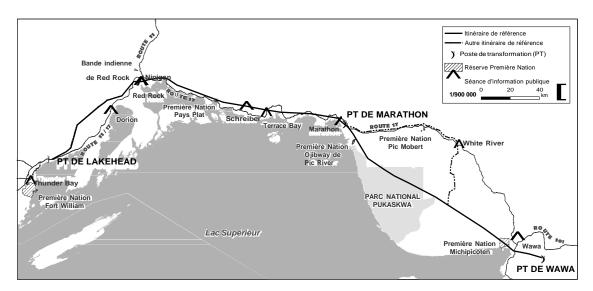


30 Mai 2018

CHÈRE RÉSIDENTE, CHER RÉSIDENT,

Approvisionner le Nord de l'Ontario en électricité est et sera toujours pour Hydro One une part importante de sa mission. Nous avons une vision pour cette région; c'est pourquoi, plus tôt cette année, nous avons demandé à la Commission de l'énergie de l'Ontario l'autorisation de construire une nouvelle ligne de transport entre notre poste de transformation (PT) de Lakehead et celui de Wawa (voir la carte). Notre projet, le Corridor Lac Supérieur, représente la solution la plus novatrice et la plus économique pour les abonnés d'électricité de l'Ontario. Hydro One est là pour assurer un approvisionnement sûr et fiable et de coût abordable aux habitations et aux entreprises du Nord.

Nous avons, conformément à *la Loi sur les évaluations environnementales*, entrepris une évaluation environnementale (EE) pour ce projet. L'EE examinera deux itinéraires possibles pour l'implantation d'une nouvelle ligne de transport à deux circuits à 230 kilovolts entre le PT de Lakehead, près de Thunder Bay, et le PT de Wawa. L'itinéraire de référence suivrait principalement le corridor de connexion Est-Ouest existant de Hydro One ou un tracé adjacent à ce corridor, à l'exception d'un nouveau tronçon qui serait aménagé près de Dorion. Dans le parc national Pukaskwa, la ligne existante serait rénovée sans qu'il y ait élargissement du corridor. L'autre itinéraire de référence suit le même tracé, à l'exception d'un nouveau tronçon de corridor qui contournerait le parc national Pukaskwa.



NOUS SOUHAITONS CONNAÎTRE VOS COMMENTAIRES!

Nous désirons poursuivre la conversation entamée avec vous en mars, lors de notre première série de haltes-information, pour vous parler des avantages concrets que notre projet représente pour vous. Nous tiendrons plusieurs séances d'information publique le long de l'itinéraire proposé pour vous en dire plus sur le processus d'EE, faire le point sur le projet et recueillir vos commentaires.

POUR D'AUTRES RENSEIGNEMENTS, N'HÉSITEZ PAS À NOUS CONTACTER ::

Stephanie Hodsoll

Hydro One Community Relations

Tel: 1-877-345-6799

Email: Community.Relations@HydroOne.com

JOIGNEZ-VOUS À NOUS:

Lundi 11 juin 2018

Thunder Bay

1 Valhalla Inn Road

17 h - 19 h 30 Valhalla Inn - Salle Viking

Nipigon

17 h - 19 h 30 Légion royale canadienne Filiale 32 102, 5 Rue

Mercredi 13 juin 2018

Schreiber

17 h - 19 h 30 Gymnase municipal 204, rue Alberta

Marathon

14 h - 17 h Marathon Centre Mall 2 Hemlo Drive

Mardi 21 juin 2018

Red Rock

12 h – 14 h Légion royale canadienne Filiale 226 43, rue Salls

Dorion

17 h - 19 h 30 Centre communautaire 175 Dorion Loop Road

Terrace Bay

17 h – 19 h 30 Centre culturel 13, avenue Selkirk

Jeudi 14 juin 2018

White River

17 h – 19 h 30 Centre communautaire 6, rue Winnipeg

Wawa

17 h – 19 h 30 Légion royale canadienne Filiale 429 51, avenue Broadway

Hydro One CIC 1 Newspaper Advertisement Schedule

Media & Section	Insertion	
English		
Thunder Bay Source	Thursday, May 31, 2018	
	Thursday, June 7, 2018	
Nipigon Red Rock Gazette	Tuesday, May 29, 2018	
	Tuesday, June 5, 2018	
Terrace Bay Schriber News	Tuesday, May 29, 2018	
	Tuesday, June 5, 2018	
Marathon Mercury	Tuesday, May 29, 2018	
	Tuesday, June 5, 2018	
Wawa Algoma News Review	Wednesday, May 30, 2018	
	Wednesday, June 6, 2018	
Thunder Bay Chronicle	Saturday, June 2, 2018	
	Saturday, June 9, 2018	
mywawa.ca (1 month run of site)	Wednesday, May 30, 2018	
French	1281.9 Wr 92-	
Thunder Bay Source	Thursday, May 31, 2018	
	Thursday, June 7, 2018	
Nipigon Red Rock Gazette	Tuesday, May 29, 2018	
	Tuesday, June 5, 2018	
Terrace Bay Schriber News	Tuesday, May 29, 2018	
	Tuesday, June 5, 2018	
Marathon Mercury	Tuesday, May 29, 2018	
	Tuesday, June 5, 2018	
Wawa Algoma News Review	Wednesday, May 30, 2018	
	Wednesday, June 6, 2018	

Media & Section	Insertion	Size
Thunder Bay Chronicle	Saturday, June 2, 2018	10 col x 157
	Saturday, June 9, 2018	10 col x 157
mywawa.ca (1 month run of site)	Wednesday, May 30, 2018	online (300 px by 80 px)

Nipigon-Red Rock Gazette May 29, 2018



Hospital Auxiliary Donates to Hospital

A couple weeks ago the Hospital Auxiliary donated to the Nipigon District Memorial Hospital. Seen in the photo are: Diane Maurice, Aili Dampier, Dot Allen, Seana Brennen, Carol Fecteau, Brittany Huston, Sharon Price, Jennifer Wiita, Laurie Berube, Katrina Raddassao, Tracy Johnston and Linda Elliott. In front of them are some of the items that went to the Hospital and residents. Lenora Rowsell - Photo

Send us your stories, letters, photos, community or school events, etc...

> You can mail your submissions to: The Nipigon Red Rock Gazette Box 1057, Nipigon ON P0T 2J0

Fax: (807) 887-3720 E-mail: nipigongazette@shaw.ca



NOTICE OF COMMENCEMENT OF TERMS OF REFERENCE AND INVITATION TO COMMUNITY INFORMATION CENTRE Lake Superior Link Project – Hydro One Networks Inc.

Hydro One Networks Inc. (Hydro One) is initiating an Environmental Assessment (EA) under the Environmental Assessment Act for the proposed Lake Superior Link project. The Independent Electricity System Operator's (IESO) Updated Assessment of the Need for the East-West Tie Expansion, 2017 states that a new transmission line "...continues to be the recommended alternative to maintaining a reliable and cost-effective supply of electricity in Northwestern Ontario for the long term." The EA will consider two route alternatives for a new 400 km, double-circuit 230 kilovolt transmission line between Lakehead Transformer Station (TS) near Thunder Bay and Wawa TS near Wawa, as shown on the map. The reference route generally parallels Hydro One's existing East-West Tie transmission corridor with the exception of a new section of corridor near Dorion and a section through Pukaskwa National Park where existing infrastructure would be modified. The reference route alternative generally parallels Hydro One's existing East-West Tie transmission corridor with the exception of a new corridor section near Dorion and a section that traverses around Pukaskwa National Park.

In March 2018, Hydro One hosted public information drop-ins along the project route to provide initial opportunities for stakeholders to learn more about the Lake Superior Link project, meet the project team and provide feedback. Hydro One is aware of the extensive consultation already completed on the reference route alternative and will make best efforts to streamline consultation and studies whenever possible.

The Planning Process

This EA will be carried out in accordance with the requirements of the Ontario Environmental Assessment Act. The first step is the preparation of a Terms of Reference (ToR) which will set out the framework and work plan for addressing Environmental Assessment Act requirements when preparing the EA, including an outline of the studies and consultation activities that will be undertaken. Important elements of this work will be to evaluate the reference route and reference route alternative, assess potential effects and determine measures to reduce or miligate these effects.

Red Rock

LAKEHEAD TS

A draft ToR will be made available for review and comment during early summer 2018. Hydro One anticipates that the ToR will be completed mid-summer 2018, at which point it will be submitted to the Minister of the Environment and Climate Change (Minister) for review and decision. If approved by the Minister, the EA will proceed as outlined in the ToR.

Consultation

Indigenous communities, government agencies, municipal officials, members of the public and other interested persons are encouraged to actively participate in the planning process. Consultation and engagement opportunities will be organized throughout the planning process and communicated via community newspaper advertisements, mailings and on the project website. Members of Hydro One's project team are always available to discuss the project with interested parties.

We will be hosting another round of Community Information Centres as outlined below to provide a project update and continue discussions about delivering tangible benefits to communities in the project area.

Please join us:

Monday, June 11, 2018

Thunder Bay

5 p.m. - 7:30 p.m. Valhalla Inn - Viking Room 1 Valhalla Inn Road

Nipigon

5 p.m. - 7:30 p.m. Royal Canadian Legion Branch 32 102 5th Street

Tuesday, June 12, 2018

Red Rock

12 p.m. - 2 p.m. Royal Canadian Legion Branch 226 43 Salls Street

Dorion

5 p.m. - 7:30 p.m. Dorion Community Centre 175 Dorion Loop Road

Terrace Bay 5 p.m. – 7:30 p.m. Terrace Bay Cultural Centre, 13 Selkirk Avenue

Wednesday, June 13, 2018

Schreiber

5 p.m. - 7:30 p.m. Schreiber Municipal Gym 204 Alberta Street

Marathon

2 p.m. – 7 p.m. Marathon Centre Mall 2 Hemlo Drive

Thursday, June 14, 2018

- Reference Route

---- Reference Route Alt

ZZ First Nation Reserve

Transformer Station (TS)

White River

5 p.m. - 7:30 p.m. White River Community Centre 6 Winnipeg Street

Wawa

MARATHON TS

PUKASKWA

5 p.m. - 7:30 p.m. Royal Canadian Legion Branch 429 51 Broadway Avenue

Information gathered at these Community Information Centres will be used both to complete the ToR and to gather information toward completion of the EA.

For further information about this project, please contact:

Bruce Hopper, Environmental Planner Hydro One Networks Inc. T: 1-877-345-6799 / F: 416-345-6984 E: Community.Relations@HydroOne.com

Website: www.HydroOne.com/LakeSuperiorLink

All personal information in a submission – such as name, address, telephone number and property location – is collected, maintained, and disclosed by the Ministry of the Environment and Climate Change for the purpose of transparency and consultation. The information is collected under the authority of the Environmental Assessment Act, or is collected and maintained for the purpose of creating a record that is available to the general public, as described in s. 37 of the Freedom of Information and Protection of Privacy Act. Personal information you submit will become part of a public record that is available to the general public unless you request that your personal information remain confidential. For more information, please contact the Ministry of the Environment and Climate Change's Freedom of Information and Privacy Coordinator at 416-327-1434.



WAWA TS









MPP Michael Gravelle Visits the area

By Gail Johnson

Michael Gravelle, the MPP for Thunder Bay Superior North, was in our area campaigning on Wednesday, May 23rd. He stopped by the Terrace Bay Post Office and then went on to Superior Senior Centre. This reporter caught him on his way out when he stopped to chat with Daryl Davis and Louise Regis. His next stop was Schreiber..

Daryl Davis and Louise Regis pose with our MPP Michael Gravelle across from the Senior Centre.

Be More Informed About Your Community... Subscribe Today!



NOTICE OF COMMENCEMENT OF TERMS OF REFERENCE AND INVITATION TO COMMUNITY INFORMATION CENTRE Lake Superior Link Project – Hydro One Networks Inc.

Hydro One Networks Inc. (Hydro One) is initiating an Environmental Assessment (EA) under the Environmental Assessment Act for the proposed Lake Superior Link project. The Independent Electricity System Operator's (IESO) Updated Assessment of the Need for the East-West Tie Expansion, 2017 states that a new transmission line "...continues to be the recommended alternative to maintaining a reliable and cost-effective supply of electricity in Northwestern Ontario for the long term." The EA will consider two route alternatives for a new 400 km, double-circuit 230 kilovolt transmission line between Lakehead Transformer Station (TS) near Thunder Bay and Wawa TS near Wawa, as shown on the map. The reference route generally parallels Hydro One's existing East-West Tie transmission corridor with the exception of a new section of corridor near Dorion and a section through Pukaskwa National Park where existing infrastructure would be modified. The reference route alternative generally parallels Hydro One's existing East-West Tie transmission corridor with the exception of a new corridor section near Dorion and a section that traverses around Pukaskwa Ńational Park.

In March 2018, Hydro One hosted public information drop-ins along the project route to provide initial opportunities for stakeholders to learn more about the Lake Superior Link project, meet the project team and provide feedback. Hydro One is aware of the extensive consultation already completed on the reference route alternative and will make best efforts to streamline consultation and studies whenever possible.

The Planning Process

This EA will be carried out in accordance with the requirements of the Ontario Environmental Assessment Act. The first step is the preparation of a Terms of Reference (ToR) which will set out the framework and work plan for addressing Environmental Assessment Act requirements when preparing the EA, including an outline of the studies and consultation activities that will be undertaken. Important elements of this work will be to evaluate the reference route and reference route alternative, assess potential effects and determine measures to reduce or mitigate these effects.

A draft ToR will be made available for review and comment during early summer 2018. Hydro One anticipates that the ToR will be completed mid-summer 2018, at which point it will be submitted to the Minister of the Environment and Climate Change (Minister) for review and decision. If approved by the Minister, the EA will proceed as outlined in the ToR.

Consultation

Indigenous communities, government agencies, municipal officials, members of the public and other interested persons are encouraged to actively participate in the planning process. Consultation and engagement opportunities will be organized throughout the planning process and communicated via community newspaper advertisements, mailings and on the project website. Members of Hydro One's project team are always available to discuss the project with interested parties.

We will be hosting another round of Community Information Centres as outlined below to provide a project update and continue discussions about delivering tangible benefits to communities in the project area.

Reference Route ---- Reference Route Alternative Transformer Station (TS) Red Rock ZZZ First Nation Reserve 0 MARATHON TS Ojibways of Pic River First Nation LAKEHEAD TS Thunder Bay Fort William PUKASKWA NATIONAL PARK Lake Superior Michipicoter First Nation WAWA TS

Please join us:

Monday, June 11, 2018

Thunder Bay 5 p.m. – 7:30 p.m.

Valhalla Inn – Viking Room 1 Valhalla Inn Road

Nipigon

5 p.m. – 7:30 p.m. Royal Canadian Legion Bránch 32 102 5th Street

<u>Tuesday, June 12, 2018</u>

Red Rock

12 p.m. - 2 p.m. Royal Canadian Legion Branch 226 43 Salls Street

Dorion

5 p.m. – 7:30 p.m. Dorion Community Centre 175 Dorion Loop Road

Terrace Bay

5 p.m. – 7:30 p.m.

Terrace Bay Cultural Centre, 13 Selkirk Avenue

Wednesday, June 13, 2018

Schreiber

5 p.m. - 7:30 p.m. Schreiber Municipal Gym 204 Alberta Street Marathon

2 p.m. – 7 p.m. Marathon Centre Mall 2 Hemlo Drive

Thursday, June 14, 2018

White River

5 p.m. – 7:30 p.m. White River Community Centre 6 Winnipeg Street

Wawa

5 p.m. – 7:30 p.m. Royal Canadian Legion Branch 429 51 Broadway Avenue

Information gathered at these Community Information Centres will be used both to complete the ToR and to gather information toward completion of the EA.

For further information about this project, please contact:

Bruce Hopper, Environmental Planner Hydro One Networks Inc. T: 1-877-345-6799 / F: 416-345-6984 E: Community.Relations@HydroOne.com Website: www.HydroOne.com/LakeSuperiorLink

All personal information in a submission – such as name, address, telephone number and property location – is collected, maintained, and disclosed by the Ministry of the Environment and Climate Change for the purpose of transparency and consultation. The information is collected under the authority of the Environmental Assessment Act, or is collected and maintained for the purpose of creating a record that is available to the general public, as described in s. 37 of the Freedom of Information and Protection of Privacy Act. Personal information you submit will become part of a public record that is available to the general public unless you request that your personal information remain confidential. For more information, please contact the Ministry of the Environment and Climate Change's Freedom of Information and Privacy Coordinator at 416-327-1434.





NOTICE OF COMMENCEMENT OF TERMS OF REFERENCE AND INVITATION TO COMMUNITY INFORMATION CENTRE Lake Superior Link Project – Hydro One Networks Inc.

Hydro One Networks Inc. (Hydro One) is initiating an Environmental Assessment (EA) under the Environmental Assessment Act for the proposed Lake Superior Link project. The Independent Electricity System Operator's (IESO) Updated Assessment of the Need for the East-West Tie Expansion, 2017 states that a new transmission line "...continues to be the recommended alternative to maintaining a reliable and cost-effective supply of electricity in Northwestern Ontario for the long term." The EA will consider two route alternatives for a new 400 km, double-circuit 230 kilovolt transmission line between Lakehead Transformer Station (TS) near Thunder Bay and Wawa TS near Wawa, as shown on the map. The reference route generally parallels Hydro One's existing East-West Tie transmission corridor with the exception of a new section of corridor near Dorion and a section that traverses around Pukaskwa National Park.

In March 2018, Hydro One hosted public information drop-ins along the project route to provide initial opportunities for stakeholders to learn more about the Lake Superior Link project, meet the project team and provide feedback. Hydro One is aware of the extensive consultation already completed on the reference route alternative and will make best efforts to streamline consultation and studies whenever possible.

The Planning Process

This EA will be carried out in accordance with the requirements of the Ontario Environmental Assessment Act. The first step is the preparation of a Terms of Reference (ToR) which will set out the framework and work plan for addressing Environmental Assessment Act requirements when preparing the EA, including an outline of the studies and consultation activities that will be undertaken. Important elements of this work will be to evaluate the reference route and reference route alternative, assess potential effects and determine measures to reduce or mitigate these effects.

A draft ToR will be made available for review and comment during early summer 2018. Hydro One anticipates that the ToR will be completed mid-summer 2018, at which point it will be submitted to the Minister of the Environment and Climate Change (Minister) for review and decision. If approved by the Minister, the EA will proceed as outlined in the ToR.

Consultation

Indigenous communities, government agencies, municipal officials, members of the public and other interested persons are encouraged to actively participate in the planning process. Consultation and engagement opportunities will be organized throughout the planning process and communicated via community newspaper advertisements, mailings and on the project website. Members of Hydro One's project team are always available to discuss the project with interested parties.

We will be hosting another round of Community Information Centres as outlined below to provide a project update and continue discussions about delivering tangible benefits to communities in the project area.

Reference Route ---- Reference Route Alternative Transformer Station (TS) Red Rock ZZZ First Nation Reserve A **MARATHON TS** Dorior First Nation Maratho Pic Mobert White Rive LAKEHEAD TS Thunder Bay Fort William PUKASKWA NATIONAL PARK Lake Superior Michipicoten First Natio **WAWA TS**

Please join us:

Monday, June 11, 2018

Thunder Bay

5 p.m. – 7:30 p.m. Valhalla Inn – Viking Room 1 Valhalla Inn Road

Nipigon

5 p.m. – 7:30 p.m. Royal Canadian Legion Branch 32 102 5th Street

Tuesday, June 12, 2018

Red Rock

12 p.m. – 2 p.m. Royal Canadian Legion Branch 226 43 Salls Street

Dorion

5 p.m. – 7:30 p.m. Dorion Community Centre 175 Dorion Loop Road

Terrace Bay

5 p.m. – 7:30 p.m.

Terrace Bay Cultural Centre, 13 Selkirk Avenue

Wednesday, June 13, 2018

Schreiber

5 p.m. – 7:30 p.m. Schreiber Municipal Gym 204 Alberta Street

Marathon

2 p.m. – 7 p.m. Marathon Centre Mall 2 Hemlo Drive

Thursday, June 14, 2018

White River

5 p.m. – 7:30 p.m. White River Community Centre 6 Winnipeg Street

Wawa

5 p.m. – 7:30 p.m. Royal Canadian Legion Branch 429 51 Broadway Avenue

Information gathered at these Community Information Centres will be used both to complete the ToR and to gather information toward completion of the EA.

For further information about this project, please contact:

Bruce Hopper, Environmental Planner Hydro One Networks Inc.

T: 1-877-345-6799 / F: 416-345-6984

E: Community.Relations@HydroOne.com

Website: www.HydroOne.com/LakeSuperiorLink

All personal information in a submission – such as name, address, telephone number and property location – is collected, maintained, and disclosed by the Ministry of the Environment and Climate Change for the purpose of transparency and consultation. The information is collected under the authority of the Environmental Assessment Act, or is collected and maintained for the purpose of creating a record that is available to the general public, as described in s. 37 of the Freedom of Information and Protection of Privacy Act. Personal information you submit will become part of a public record that is available to the general public unless you request that your personal information remain confidential. For more information, please contact the Ministry of the Environment and Climate Change's Freedom of Information and Privacy Coordinator at 416-327-1434.



Pic Mobert Youth have talent weekend

Calling all Pic Mobert and record a RAP song. Silk Invited! Youth and First Nation Youth from the area between grade 7 to age 30!

Facilitated by Ron Kanutski!

Work with one or more of the artists all weekend to try out your talents -Singing, Rap Music, Recording, Guitar, Acting, Film, T-Shirt Art, and Comedy and more!!

Friday, June 1 -Opening Evening 5:30 pm: up for your favourite work- 4:30 - 6:30 pm! Everyone shops, FUN games and

screen your unique T-Shirt. Learn to do comedy. Act on a mini film production. Sing solo or with a group and record. Write your music! Meals included for partici-

Sunday, June 3 - 9 am – 4 pm. Finish your Artistic Productions and get ready for the show. Adults and families invited YOUTH TAL-ENT SHOW - 3 pm- 4 pm.

Supper and Comedy Pizza, meet the artists, sign Show with Ron Kanutski

For more information call Nicole Simpson (Pic Mobert Student Success Coordinator) at 822-1860, or Rosalind Andrews (Health and Social Services Director) at 822-2625.

Youth please REGIS-TER AHEAD so we have enough food and supplies! Call Nicole.







NOTICE OF COMMENCEMENT OF TERMS OF REFERENCE AND INVITATION TO COMMUNITY INFORMATION CENTRE Lake Superior Link Project – Hydro One Networks Inc.

Hydro One Networks Inc. (Hydro One) is initiating an Environmental Assessment (EA) under the Environmental Assessment Act for the proposed Lake Superior Link project. The Independent Electricity System Operator's (IESO) Updated Assessment of the Need for the East-West Tie Expansion, 2017 states that a new transmission line "...continues to be the recommended alternative to maintaining a reliable and cost-effective supply of electricity in Northwestern Ontario for the long term." The EA will consider two route alternatives for a new 400 km, double-circuit 230 kilovolt transmission line between Lakehead Transformer Station (TS) near Thunder Bay and Wawa TS near Wawa, as shown on the map. The reference route generally parallels Hydro One's existing East-West Tie transmission corridor with the exception of a new section of corridor near Dorion and a section through Pukaskwa National Park where existing infrastructure would be modified. The reference route alternative generally parallels Hydro One's existing East-West Tie transmission corridor with the exception of a new corridor section near Dorion and a section that traverses around Pukaskwa National Park.

In March 2018, Hydro One hosted public information drop-ins along the project route to provide initial opportunities for stakeholders to learn more about the Lake Superior Link project, meet the project team and provide feedback. Hydro One is aware of the extensive consultation already completed on the reference route alternative and will make best efforts to streamline consultation and studies whenever possible.

The Planning Process

This EA will be carried out in accordance with the requirements of the Ontario Environmental Assessment Act. The first step is the preparation of a Terms of Reference (ToR) which will set out the framework and work plan for addressing Environmental Assessment Act requirements when preparing the EA, including an outline of the studies and consultation activities that will be undertaken. Important elements of this work will be to evaluate the reference route and reference route alternative, assess potential effects and determine measures to reduce or mitigate these effects.

LAKEHEAD TS

Thunder Bay

Fort William First Nation

A draft ToR will be made available for review and comment during early summer 2018. Hydro One anticipates that the ToR will be completed mid-summer 2018, at which point it will be submitted to the Minister of the Environment and Climate Change (Minister) for review and decision. If approved by the Minister, the EA will proceed as outlined in the ToR.

Consultation

Indigenous communities, government agencies, municipal officials, members of the public and other interested persons are encouraged to actively participate in the planning process. Consultation and engagement opportunities will be organized throughout the planning process and communicated via community newspaper advertisements, mailings and on the project website. Members of Hydro One's project team are always available to discuss the project with interested parties.

We will be hosting another round of Community Information Centres as outlined below to provide a project update and continue discussions about delivering tangible benefits to communities in the project area.

Please join us:

Monday, June 11, 2018

Thunder Bay 5 p.m. – 7:30 p.m. Valhalla Inn – Viking Room

Nipigon 5 p.m. – 7:30 p.m. Royal Canadian Legion

1 Valhalla Inn Road

Branch 32 102 5th Street

<u>Tuesday, June 12, 2018</u>

Red Rock

12 p.m. – 2 p.m. Royal Canadian Legion Branch 226 43 Salls Street

Dorion

5 p.m. – 7:30 p.m. Dorion Community Centre 175 Dorion Loop Road

Terrace Bay

5 p.m. – 7:30 p.m.

Terrace Bay Cultural Centre, 13 Selkirk Avenue

Wednesday, June 13, 2018

Lake Superior

Schreiber

5 p.m. – 7:30 p.m. Schreiber Municipal Gym 204 Alberta Street

Marathon

2 p.m. – 7 p.m. Marathon Centre Mall 2 Hemlo Drive

Thursday, June 14, 2018

White River

MARATHON TS

Pic Mobert

PUKASKWA NATIONAL PARK

5 p.m. – 7:30 p.m. White River Community Centre 6 Winnipeg Street

Reference Route

-- Reference Route Alternative

White River

Michipicote

WAWA TS

■ Transformer Station (TS)

Wawa

5 p.m. – 7:30 p.m. Royal Canadian Legion Branch 429 51 Broadway Avenue

Information gathered at these Community Information Centres will be used both to complete the ToR and to gather information toward completion of the EA.

For further information about this project, please contact:

Bruce Hopper, Environmental Planner Hydro One Networks Inc. T: 1-877-345-6799 / F: 416-345-6984 E: Community.Relations@HydroOne.com Website: www.HydroOne.com/LakeSuperiorLink

All personal information in a submission – such as name, address, telephone number and property location – is collected, maintained, and disclosed by the Ministry of the Environment and Climate Change for the purpose of transparency and consultation. The information is collected under the authority of the Environmental Assessment Act, or is collected and maintained for the purpose of creating a record that is available to the general public, as described in s. 37 of the Freedom of Information and Protection of Privacy Act. Personal information you submit will become part of a public record that is available to the general public unless you request that your personal information remain confidential. For more information, please contact the Ministry of the Environment and Climate Change's Freedom of Information and Privacy Coordinator at 416-327-1434.





THE ASSOCIATED PRESS

Alex Bowman (88) drives past a spinout by Jimmie Johnson (48) during a NASCAR race in Charlotte, N.C. last week. The 25-year-old Bowman is 0-for-94 in his NASCAR career so far.

Young stars can't break through

BY DAN GELSTON

THE ASSOCIATED PRESS

LONG POND, Pa. — Kyle Busch tossed his son into the air at Texas. Clint Bowyer waited for his toddler to run toward him with open arms at Martinsville. Kevin Harvick rested his hands on his son's shoulders as they gazed at a trophy in Atlanta.

Hey, who says the young kids in NASCAR can't celebrate in victory lane?

OK, in the sagging sport's version of that story, it's the ballyhooed youth movement that would have paid dividends with checkered flags and publicity bursts as NASCAR nears the halfway point.

But NASCAR is still very much a veteran driver's game.

Ryan Blaney and Chase Elliott each won qualifying races in Speedweeks for the Daytona 500, seemingly setting the stage for the new generation to take the reins in 2018. And who won the pole for Daytona? Yup, 25-year-old Alex Bowman in his de-

but race for Hendrick Motorsports. The sizzling starts haven't carried over as the season nears the midway point. Elliott, winless in 90 career starts, has three top-five finishes this season.

Bowman, 0 for 94, has just one top five in 2018.

"I haven't had one (car) feel like what I want so far this year because we haven't won yet," Bowman said. "I don't think I'm going to have one that I like until we win, but we are getting closer."

Bowman finished a solid ninth last week at the Coca-Cola 600 in his best career finish on an intermediate track. Bowman said he hasn't felt stress from replacing the retired Dale Earnhardt Jr. in the No. 88 Chevrolet. But rather, the burden comes from failing to bring home trophies for one of the most storied organizations in NASCAR history.

"Hendrick Motorsports is known for winning races and winning championships and that is what I'm expected to do," Bowman said. "I think most of my pressure comes from myself and the fact that I just want to win races and prove that I can do it."

As the series shifts to Pocono Raceway, Blaney's win for the Wood Brothers last June marked the last time a driver won his first career Cup race. Sure, there have been close calls and blown leads and bad

Darrell Wallace Jr., Erik Jones, William Byron, the list goes on of 20something drivers stuck with the 0 in the win column.

It's rare at Pocono for a driver to break through for his first career

Jeremy Mayfield (June 1998), Denny Hamlin (June 2006), Chris Buescher (August 2016) and Blaney all scored their first wins on the trioval track nestled in the mountains.

Blaney's win ended a five-race stretch last season that included first-time winners Ricky Stenhouse Jr. and Austin Dillon. Stenhouse and Dillon, the 2018 Daytona 500 champion, each won again.

The rest of the list reads like much like it has for most of the last five years; Harvick and Busch, Martin Truex Jr., Brad Keselowski and Denny Hamlin headline the drivers with multiple victories since last

The 42-year-old Harvick and 33year-old Busch, each former series champions, have nine of the 13 wins in Cup this season.

The veterans aren't ready to pass

The so-called young guns are still shooting blanks.



LOCALLY OWNED * LOCALLY PRODUCED











Head Office: Thunder Bay 807-346-4445 Kelly Mallon Rob Mallon Mike Forester Ron Zweep Gary Littlefield Joe McEachern

> **Dryden Office** 807-220-4213 Gini Nickersen



NOTICE OF COMMENCEMENT OF TERMS OF REFERENCE AND INVITATION TO COMMUNITY INFORMATION CENTRE Lake Superior Link Project – Hydro One Networks Inc.

Hydro One Networks Inc. (Hydro One) is initiating an Environmental Assessment (EA) under the Environmental Assessment Act for the proposed Lake Superior Link project. The Independent Electricity System Operator's (IESO) Updated Assessment of the Need for the East-West Tie Expansion, 2017 states that a new transmission line "...continues to be the recommended alternative to maintaining a reliable and cost-effective supply of electricity in Northwestern Ontario for the long term." The EA will consider two route alternatives for a new 400 km, double-circuit 230 kilovolt transmission line between Lakehead Transformer Station (TS) near Thunder Bay and Wawa TS near Wawa, as shown on the map. The reference route generally parallels Hydro One's existing East-West Tie transmission corridor with the exception of a new section of corridor near Dorion and a section through Pukaskwa National Park where existing infrastructure would be modified. The reference route alternative generally parallels Hydro One's existing East-West Tie transmission corridor with the exception of a new corridor section near Dorion and a section that traverses around Pukaskwa National Park.

In March 2018, Hydro One hosted public information drop-ins along the project route to provide initial opportunities for stakeholders to learn more about the Lake Superior Link project, meet the project team and provide feedback. Hydro One is aware of the extensive consultation already completed on the reference route alternative and will make best efforts to streamline consultation and studies whenever possible.

The Planning Process

This EA will be carried out in accordance with the requirements of the Ontario Environmental Assessment Act. The first step is the preparation of a Terms of Reference (ToR) which will set out the framework and work plan for addressing Environmental Assessment Act requirements when preparing the EA, including an outline of the studies and consultation activities that will be undertaken. Important elements of this work will be to evaluate the reference route and reference route alternative, assess potential effects and determine measures to reduce or mitigate these effects.

A draft ToR will be made available for review and comment during early summer 2018. Hydro One anticipates that the ToR will be completed mid-summer 2018, at which point it will be submitted to the Minister of the Environment and Climate Change (Minister) for review and decision. If approved by the Minister, the EA will proceed as outlined in the ToR.

Consultation

Indigenous communities, government agencies, municipal officials, members of the public and other interested persons are encouraged to actively participate in the planning process. Consultation and engagement opportunities will be organized throughout the planning process and communicated via community newspaper advertisements, mailings and on the project website. Members of Hydro One's project team are always available to discuss the project with interested parties.

We will be hosting another round of Community Information Centres as outlined below to provide a project update and continue discussions about delivering tangible benefits to communities in the project area.

Please join us:

Monday, June 11, 2018 Thunder Bay

5 p.m. – 7:30 p.m. Valhalla Inn – Viking Room 1 Valhalla Inn Road

Nipigon

5 p.m. – 7:30 p.m. Royal Canadian Legion Branch 32 102 5th Street

Tuesday, June 12, 2018

Red Rock

12 p.m. - 2 p.m. Royal Canadian Legion Branch 226 43 Salls Street

Dorion

5 p.m. – 7:30 p.m. Dorion Community Centre 175 Dorion Loop Road

Terrace Bay

5 p.m. – 7:30 p.m. Terrace Bay Cultural Centre, 13 Selkirk Avenue

Red Rock First Nation Reserve **MARATHON TS** Pic Mobert Ojibways of Pic River First Nation First Nation LAKEHEAD TS Thunder Bay Fort William PUKASKWA NATIONAL PARK **First Nation** Lake Superior Michipicoten

Wednesday, June 13, 2018 Schreiber

5 p.m. – 7:30 p.m. Schreiber Municipal Gym

204 Alberta Street

Marathon 2 p.m. – 7 p.m.

Marathon Centre Mall 2 Hemlo Drive

Thursday, June 14, 2018

White River

5 p.m. – 7:30 p.m. White River Community Centre 6 Winnipeg Street

- Reference Route

--- Reference Route Alternative

■ Transformer Station (TS)

Wawa

5 p.m. – 7:30 p.m. Royal Canadian Legion Branch 429 51 Broadway Avenue

Information gathered at these Community Information Centres will be used both to complete the ToR and to gather information toward completion of the EA.

For further information about this project, please contact:

Bruce Hopper, Environmental Planner Hydro One Networks Inc. T: 1-877-345-6799 / F: 416-345-6984

E: Community.Relations@HydroOne.com Website: www.HydroOne.com/LakeSuperiorLink

All personal information in a submission – such as name, address, telephone number and property location – is collected, maintained, and disclosed by the Ministry of the Environment and Climate Change for the purpose of transparency and consultation. The information is collected under the authority of the Environmental Assessment Act, or is collected and maintained for the purpose of creating a record that is available to the general public, as described in s. 37 of the Freedom of Information and Protection of Privacy Act. Personal information you submit will become part of a public record that is available to the general public unless you request that your personal information remain confidential. For more information, please contact the Ministry of the Environment and Climate Change's Freedom of Information and Privacy Coordinator at 416-327-1434.



WAWA TS



NOTICE OF COMMENCEMENT OF TERMS OF REFERENCE AND INVITATION TO COMMUNITY INFORMATION CENTRE Lake Superior Link Project – Hydro One Networks Inc.

Hydro One Networks Inc. (Hydro One) is initiating an Environmental Assessment (EA) under the Environmental Assessment Act for the proposed Lake Superior Link project. The Independent Electricity System Operator's (IESO) Updated Assessment of the Need for the East-West Tie Expansion, 2017 states that a new transmission line "...continues to be the recommended alternative to maintaining a reliable and cost-effective supply of electricity in Northwestern Ontario for the long term." The EA will consider two route alternatives for a new 400 km, double-circuit 230 kilovolt transmission line between Lakehead Transformer Station (TS) near Thunder Bay and Wawa TS near Wawa, as shown on the map. The reference route generally parallels Hydro One's existing East-West Tie transmission corridor with the exception of a new section of corridor near Dorion and a section through Pukaskwa National Park where existing infrastructure would be modified. The reference route alternative generally parallels Hydro One's existing East-West Tie transmission corridor with the exception of a new corridor section near Dorion and a section that traverses around Pukaskwa National Park.

In March 2018, Hydro One hosted public information drop-ins along the project route to provide initial opportunities for stakeholders to learn more about the Lake Superior Link project, meet the project team and provide feedback. Hydro One is aware of the extensive consultation already completed on the reference route alternative and will make best efforts to streamline consultation and studies whenever possible.

The Planning Process

This EA will be carried out in accordance with the requirements of the Ontario Environmental Assessment Act. The first step is the preparation of a Terms of Reference (ToR) which will set out the framework and work plan for addressing Environmental Assessment Act requirements when preparing the EA, including an outline of the studies and consultation activities that will be undertaken. Important elements of this work will be to evaluate the reference route and reference route alternative, assess potential effects and determine measures to reduce or

A draft ToR will be made available for review and comment during early summer 2018. Hydro One anticipates that the ToR will be completed mid-summer 2018, at which point it will be submitted to the Minister of the Environment and Climate Change (Minister) for review and decision. If approved by the Minister, the EA will proceed as outlined in the ToR.

Consultation

Indigenous communities, government agencies, municipal officials, members of the public and other interested persons are encouraged to actively participate in the planning process. Consultation and engagement opportunities will be organized throughout the planning process and communicated via community newspaper advertisements, mailings and on the project website. Members of Hydro One's project team are always available to discuss the project with interested parties.

We will be hosting another round of Community Information Centres as outlined below to provide a project update and continue discussions about delivering tangible benefits to communities in the project area.

Reference Route --- Reference Route Alternative Transformer Station (TS) ZZZ First Nation Reserve **MARATHON TS** White Rive Ojibways of Pic River LAKEHEAD TS First Nation Thunder Bay Fort William PUKASKWA NATIONAL PARK Lake Superior **WAWA TS**

Please join us:

Monday, June 11, 2018

Thunder Bay

5 p.m. – 7:30 p.m. Valhalla Inn – Viking Room 1 Valhalla Inn Road

Nipigon

5 p.m. – 7:30 p.m. Royal Canadian Legion Branch 32 102 5th Street

<u>Tuesday, June 12, 2018</u>

Red Rock

12 p.m. – 2 p.m. Royal Canadian Legion Branch 226 43 Salls Street

5 p.m. – 7:30 p.m. Dorion Community Centre 175 Dorion Loop Road

Terrace Bay 5 p.m. – 7:30 p.m.

Terrace Bay Cultural Centre, 13 Selkirk Avenue

Wednesday, June 13, 2018

Schreiber

5 p.m. – 7:30 p.m. Schreiber Municipal Gym 204 Alberta Street

Marathon

2 p.m. – 7 p.m. Marathon Centre Mall 2 Hemlo Drive

Thursday, June 14, 2018

White River

5 p.m. – 7:30 p.m. White River Community Centre 6 Winnipeg Street

5 p.m. – 7:30 p.m. Royal Canadian Legion Branch 429 51 Broadway Avenue

Information gathered at these Community Information Centres will be used both to complete the ToR and to gather information toward completion of the EA.

For further information about this project, please contact:

Bruce Hopper, Environmental Planner Hydro One Networks Inc. T: 1-877-345-6799 / F: 416-345-6984

E: Community.Relations@HydroOne.com Website: www.HydroOne.com/LakeSuperiorLink

All personal information in a submission – such as name, address, telephone number and property location – is collected, maintained, and disclosed by the Ministry of the Environment and Climate Change for the purpose of transparency and consultation. The information is collected under the authority of the Environmental Assessment Act, or is collected and maintained for the purpose of creating a record that is available to the general public, as described in s. 37 of the Freedom of Information and Protection of Privacy Act. Personal information you submit will become part of a public record that is available to the general public unless you request that your personal information remain confidential. For more information, please contact the Ministry of the Environment and Climate Change's Freedom of Information and Privacy Coordinator at 416-327-1434.





Wawa Goose **Seniors Club News: Goose Droppings**

"Victoria Day", May 24Th Weekend, the opening of pickerel season Here comes summer!!

We did have a meeting of the general membership of the Wawa Goose Seniors' Club on May 9th. We thank Michael Allemano for the knowledge and written materials he brought to us on the topic on incorporation, a very good beginning for considerations to be undertaken before too long. Decision time will probably come with a new executive to be sworn in at the September meeting.

In the meantime we have hamburger meat pie orders to fill. Help to peel and brown and measure, stir and cool both crusts and fillings on Monday, May 28th.

Then we need the big crew of holy rollers, fillers, crimpers, baggers, taggers and stashers to get the actual pies into the freezer on Tuesday, May 29th. If you can help out we would begin at 9:00 a.m. and love to see you at the Drop In. We usually get things done early afternoon. And if you have not yet ordered we will take your order but cannot guarantee to get late orders filled.

We also have a Nomination Committee getting a fix on possible candidates for the four positions open on the executive. If they have overlooked you for some reason unknown, feel free to call Kathy Culhane or Ray Parise at (705) 856-7394. And don't forget to come to the June Meeting on Wednesday, June 13th. Voting is good, too.

The Lounge is available to seniors or other community members at the rate of \$10.00 per hour or \$25.00 for

a half day. Renting the entire noisy bridge players had great Drop In would cost \$75.00. Members are entitled to a 25% discount. Call (705) 856-7394 for more information or booking.

We also promised Silvanna Dereski at the Family Health Team that we would man the water station at Wawa Lake the morning of Saturday, June 16th during the Black Fly Run. If you can pour water into glasses, hand out the glass to someone flying by, and pick up the empty, we really would like four nice persons to volunteer. Last year it wasn't half bad, even in the rain.

Mah jongg had four people out to learn on Wednesday at one; bridge learners can have some fun and learn a lot on Tuesday at one; and on Thursday Mary Anne Mitrikas had a twenty four hand in cribbage. And the 16 fun on Monday.

And please remember to circle June 24th, Sunday, for our business year end Pot Luck Dinner. Come on out for great food and fun!



6/11/2018

BREAKING NEWS Men's Night Golf – June 7 Search...



HOME

LOCAL NEWS

OTHER NEWS

ALERTS/CLOSURES

BUSINESS CARDS & PUBLIC NOTICES

CONTACT US









LOCAL NEWS

Men's Night Golf – June 7th

① June 11, 2018

1st FLIGHT: Jesse Dechamplain, Francis Dechamplain-5 under par 31 2nd FLIGHT: ...

Read More »

Monday Morning News – June 11

O June 11, 2018



OPP investigate collision between OPP cruiser and civilian motor vehicle

① June 9, 2018



GoFundMe Launched for Dusan Kusic & Family

① June 9, 2018



NDP's Michael Mantha wins third consecutive term as MPP for Algoma-Manitoulin

① June 7, 2018

Ladies Golf Night – June 6

① June 7, 2018



Thank you from the Kusic Family

U June 6, 2018

Significant Milestone in Development of Borden Gold, Canada's First All-Electric Underground Mine

① June 6, 2018

Happenings at Wawa First United − June 6 ³ June 6, 2018

THE GAME: Exposing the underbelly in the world of commercial sexual exploitation

Council Mosting Tox

Council Meeting Tonight – June 5

① June 5, 2018

① June 6, 2018



Today is Wawa Household Recycle Day! Share your Photo! (4:06 UPDATE)

① June 9, 2018



Highway 17 CLOSED (Hwy17/519 Jct to White River) due to Collision (UPDATED 3:36)

① June 9, 2018



Cementation Announces
Partnership Agreement with
Missanabie Cree First Nation

① June 8, 2018



LDHC Foundation Summer Wine Tasting Event to feature two Northern Ontario craft beers

① June 7, 2018



Thursday Morning News – June

① June 7, 2018



MacDonald Mines & Northern Sun Mining Corp. Developing Production Strategy for the Oxide Sands

① June 6, 2018



Beautiful Baskets

© June 6, 2018



Wednesday Morning News – June 6

① June 6, 2018



MELCHIORRE, Vincenzo 'Vince'

© June 5, 2018

uesday Morning News — June 5

Tuesday Morning News – June 5

U June 5, 2018



BUSINESS CARDS





GENERAL ADVERTISING



https://wawa-news.com/

Hydro One Networks Inc. Community Relations 483 Bay Street North Towe , 12th Floor Toronto, Ontario, M5G 2P5 www.HydroOne.com

Tel: 416-779-0257

Email: Bruce.Hopper@HydroOne.com



June 11, 2018

Insert Contact Information

Dear Insert Name:

Hydro One Networks Inc. (Hydro One) recently sent you a Notice of Commencement of the Terms of Reference (ToR) for our Lake Superior Link transmission line Environmental Assessment (EA). The project is for a new transmission line between our Lakehead Transformer Station (TS) and Wawa TS. The draft ToR document is open for review and public comment from June 11, 2018 to July 10, 2018.

The ToR sets out the framework and work plan for addressing Environmental Assessment Act requirements when preparing the EA, including an outline of the studies and consultation activities that will be undertaken. Important elements of this work will be to evaluate the reference route and reference route alternative, assess potential effects and determine measures to reduce or mitigate these effects.

Indigenous communities, government agencies, municipal officials, members of the public and other interested persons are encouraged to actively participate in the planning process. The draft ToR document can be reviewed on Hydro One's Lake Superior Link Project page www.HydroOne.com/LakeSuperiorLink.

Upon completion of the ToR, the document will be submitted to the Minister of the Environment and Climate Change (Minister) for review and decision. If approved by the Minister, the EA will proceed as outlined in the ToR

If you have comments or would like to discuss please feel free to reach out to me at 1-416-779-0257 or email Bruce.Hopper@HydroOne.com or 1-416-345-6596 or email Adam.Haulena@HydroOne.com.

Sincerely,

Bruce Hopper

Environmental Planner,

BuuHopm

Environmental Services

Hydro One Networks Inc. Community Relations 483 Bay Street South Tower, 6th Floor Toronto, Ontario, M5G 2P5 www.HydroOne.com

Tel: 1-877-345-6799

Email: Community.Relations@HydroOne.com



June 11, 2018

Insert Contact Information

Dear Reeve/Mayor xxx and Council:

Hydro One Networks Inc. (Hydro One) recently sent you a Notice of Commencement of the Terms of Reference (ToR) for our Lake Superior Link transmission line Environmental Assessment (EA). The project is for a new transmission line between our Lakehead Transformer Station (TS) and Wawa TS. The draft ToR document is open for review and public comment from June 11, 2018 to July 10, 2018.

The ToR sets out the framework and work plan for addressing Environmental Assessment Act requirements when preparing the EA, including an outline of the studies and consultation activities that will be undertaken. Important elements of this work will be to evaluate the reference route and reference route alternative, assess potential effects and determine measures to reduce or mitigate these effects.

Indigenous communities, government agencies, municipal officials, members of the public and other interested persons are encouraged to actively participate in the planning process. The draft ToR document can be reviewed on Hydro One's Lake Superior Link Project page www.HydroOne.com/LakeSuperiorLink. A hard copy of the document will be delivered to your office the week of June 11, 2018 for review as well.

Upon completion of the ToR, the document will be submitted to the Minister of the Environment and Climate Change (Minister) for review and decision. If approved by the Minister, the EA will proceed as outlined in the ToR.

If you have comments, inquiries or requests for additional information please feel free to reach out to me at 1-877-345-6799 or email Community.Relations@HydroOne.com

Sincerely,

Steven Mantifel

Manager, Special Projects

cc Insert Municipal Staff

Hydro One Networks Inc.
Community Relations
483 Bay Street
South Tower, 6th Floor
Toronto, Ontario, M5G 2P5

Tel: 1-877-345-6799
Email:
Community.Relations@HydroOne.com



June 11, 2018

www.HydroOne.com

Insert

Dear:

Hydro One Networks Inc. (Hydro One) recently sent you a Notice of Commencement of the Terms of Reference (ToR) for our Lake Superior Link transmission line Environmental Assessment (EA). The project is for a new transmission line between our Lakehead Transformer Station (TS) and Wawa TS. The draft ToR document is open for review and public comment from June 11, 2018 to July 10, 2018.

The ToR sets out the framework and work plan for addressing Environmental Assessment Act requirements when preparing the EA, including an outline of the studies and consultation activities that will be undertaken. Important elements of this work will be to evaluate the reference route and reference route alternative, assess potential effects and determine measures to reduce or mitigate these effects.

Indigenous communities, government agencies, municipal officials, members of the public, potentially affected landowners and other interested persons are encouraged to actively participate in the planning process. The draft ToR document can be reviewed on Hydro One's Lake Superior Link Project page www.HydroOne.com/LakeSuperiorLink. The ToR will also be made available for public viewing at the following local municipal/township Clerk's office of Wawa, Thunder Bay, Marathon, Dorion, Nipigon, Red Rock, Schreiber, Shuniah, Terrace Bay, and White River.

Upon completion of the ToR, the document will be submitted to the Minister of the Environment and Climate Change (Minister) for review and decision. If approved by the Minister, the EA will proceed as outlined in the ToR

If you have comments, inquiries or requests for additional information please feel free to reach out to me at 1-877-345-6799 or email Community.Relations@HydroOne.com

Sincerely,

Steven Mantifel

Manager, Special Projects

Community Relations

From: community.relations@HydroOne.com
Subject: Update on Hydro One"s Lake Superior Link

Date: June 12, 2018 9:01:59 AM

Dear Resident:

Hydro One recently sent you a Notice of Commencement of the Terms of Reference (ToR) for our Lake Superior Link transmission line Environmental Assessment (EA). The project is for a new transmission line between our Lakehead Transformer Station (TS) and Wawa TS. The draft ToR document is open for review and public comment from June 11, 2018 to July 10, 2018. The document can be viewed at www.HydroOne.com/LakeSuperiorLink.

Thank you!

Yours truly,



Manager, Special Projects Corporate Affairs

This email and any attached files are privileged and may contain confidential information intended only for the person or persons named above. Any other distribution, reproduction, copying, disclosure, or other dissemination is strictly prohibited. If you have received this email in error, please notify the sender immediately by reply email and delete the transmission received by you. This statement applies to the initial email as well as any and all copies (replies and/or forwards) of the initial email.

Hydro One Networks Inc. Community Relations 483 Bay Street South Tower, 6th Floor Toronto, Ontario, M5G 2P5 www.HydroOne.com

Tel: 1-877-345-6799

Email: Community.Relations@HydroOne.com



June 22, 2018

Insert Contact Information

Dear Chief Insert Name:

Hydro One Networks Inc. (Hydro One) has initiated the Terms of Reference (ToR) for an Environmental Assessment (EA) under the Ontario *Environmental Assessment Act* for the proposed Lake Superior Link project. The Independent Electricity System Operator's (IESO) Updated Assessment of the Need for the East-West Tie Expansion, 2017 states that a new transmission line "...continues to be the recommended alternative to maintaining a reliable and cost-effective supply of electricity in Northwestern Ontario for the long term."

Hydro One has developed a draft ToR which is currently available online for review and open for public comment from June 11 to July 10 and can be found at www.HydroOne.com/LakeSuperiorLink.

Your organization has been identified as an emergency and medical services stakeholder in the project area. We wanted to take this opportunity to notify you of the project and provide you with our contact information should you have any additional questions.

As we continue with the Environmental Assessment development work we will provide updates via project notifications to Indigenous communities, government agencies, municipal officials, members of the public and other interested stakeholders.

Please feel free to contact us if you would like more information.

Sincerely,

Steven Mantifel

Manager, Special Projects