

Clarington TS: Construction Water Handling Activities

Paul Dalmazzi Environmental Planner, Hydro One Networks

My Role at Hydro One



- Environmental Assessments
- Permits & approvals
 - PTTW, SAR (Butternut), etc.
- Coordination of environmental consultants
- Planning of mitigation measures
 - Access restrictions, erosion/sediment controls, etc.
- Communication with construction crews
- Periodic monitoring at the site

Agenda Topics



- Background
- PTTW requirements
- Water handling at the Clarington TS site
 - How is water collected?
 - How is it stored?
 - Where does it go?
- Next Steps

Background



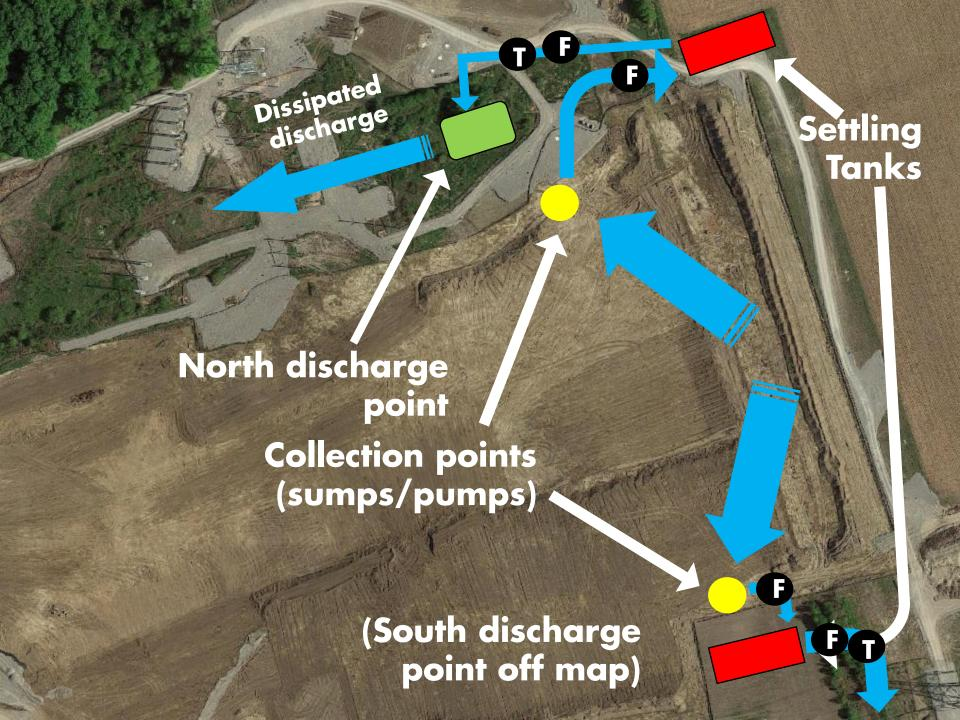
- During the Class EA, Hydro One committed to undertaking a groundwater monitoring program
 - Engaged Stantec, who proposed the Groundwater and Surface Water Monitoring Program ("the Monitoring Program")
- Using data collected from the first year of monitoring, initial calculations showed that construction dewatering could meet 50,000 L/day
- PTTW application submitted in November 2014, and the permit was received on May 26, 2015

PTTW Requirements



- Max. water taking: 800,000 L/day (1,400 L/min)
 - To date, max. of $\sim 102,000$ L/day; average of $\sim 4,800$ L/day
- Must record daily volumes and submit annual report
- Ensure that discharge meets turbidity requirements
- Continue to implement the Monitoring Program
- Agreement with MOECC Central Region to monitor drawdown at on-site wells adjacent to cut slope
 - Compare observed drawdown to predicted





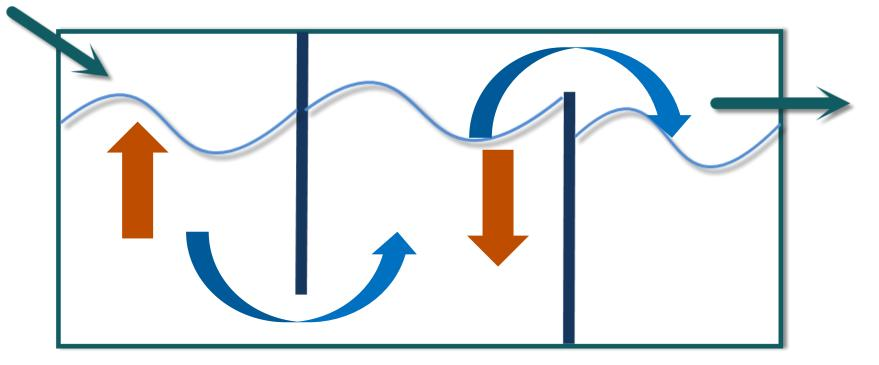






Settling Tank Diagram

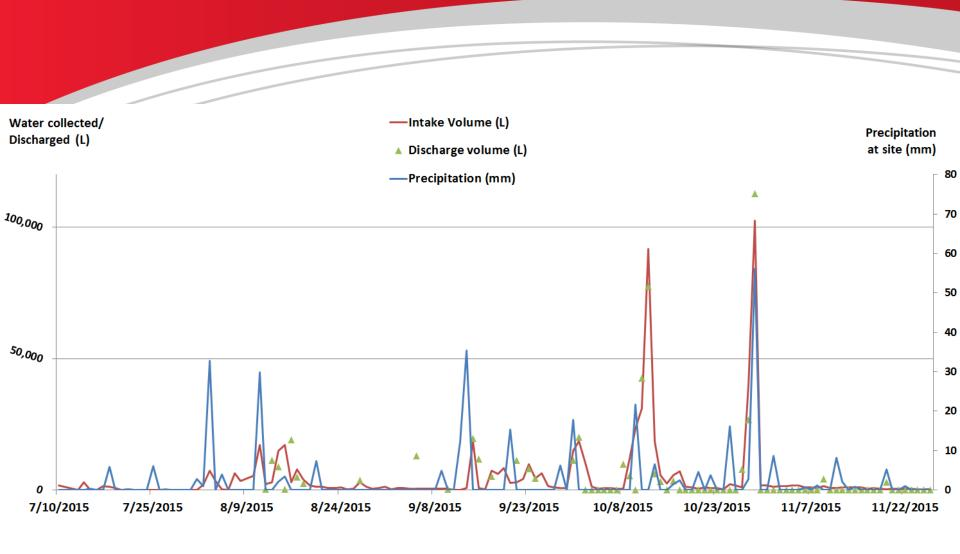






Water Collected and Precipitation Observed at the Clarington TS site





Next Steps



- Decommission the system for winter (next 1-2 weeks)
 - Will be ready to re-mobilize in spring, if required
- Submit 2015 daily data to MOECC Water Taking Reporting System (by March 31st, 2016)
- Submit Annual Report on water taking activities to MOECC (by March 31st, 2016)
- Permit officially expires April 30, 2016



Questions?