APPENDIX B:

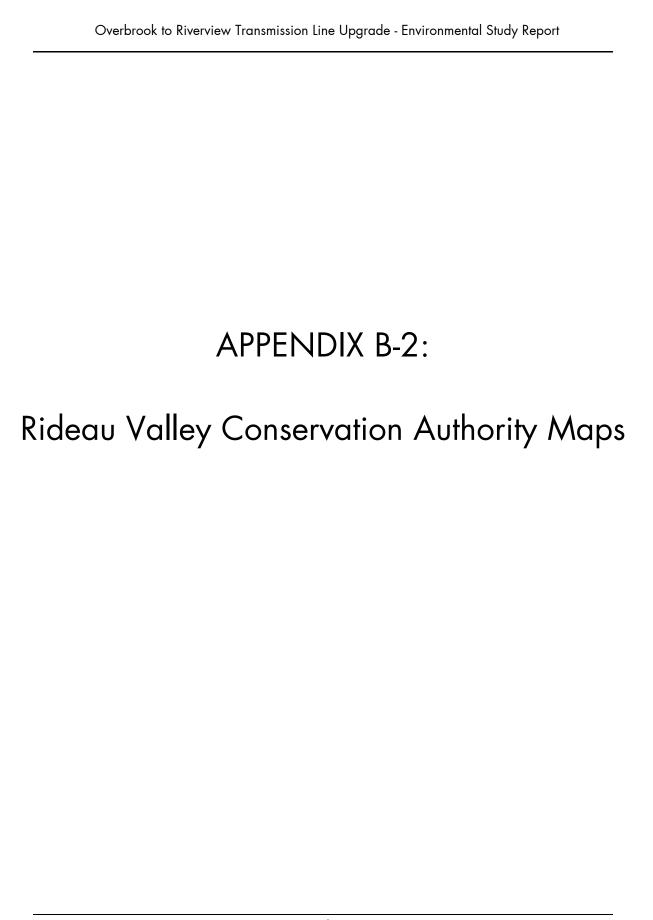
Project Maps

APPENDIX B-1:

Land Use Maps







RIDEAU VALLEY CONSERVATION AUTHORITY

RVCA MAP for HYDRO ONE Overbrook TS to railroad



Legend

Ottawa Parcels

Significant Groundwater Rechar

Highly Vulnerable Aquifers

ANSI

Waterbody

1: 6,383.68

Map Projection: WGS_1984_Web_Mercator_ Auxiliary_Sphere

Notes

Parcel data is owned by Teranet Enterprises Inc and its suppliers. All rights reserved. May not be reproduced without permission.

324.3 0 162.15 324.3

Meters

© Rideau Valley Conservation Authority Map created: 6/30/2016

Map produced by RVCA, under License with the Ontario Ministry of Natural Resources © Queen's Printer for Ontario, 2016. This map is the property of the RVCA, and the RVCA holds a copyright on them. These maps may be copied or reproduced, provided that the RVCA is properly acknowledged as the original source of the information and provided that no fee is charged (other than to cover handling charges). The RVCA cannot guarantee the accuracy of the mapping for all possible uses. End-users of the information contained herein must therefore determine if the information is of suitable accuracy for their purposes

RVCA MAP for HYDRO ONE railroad to Riverview RIDEAU VALLEY CONSERVATION AUTHORITY Map produced by RVCA, under License with the Ontario Ministry of Natural Resources © Queen's Printer for Ontario, 2016. This map is the property of the RVCA, and the RVCA holds a copyright on them. These maps may be copied or reproduced, provided that the RVCA is properly acknowledged as the original source of the

324.3

162.15

Map created: 6/30/2016

324.3

© Rideau Valley Conservation Authority

Legend

Ottawa Parcels

Significant Groundwater Rechar

Highly Vulnerable Aquifers

ANSI

Waterbody

1: 6,383.68

Map Projection: WGS_1984_Web_Mercator_ Auxiliary_Sphere

Notes

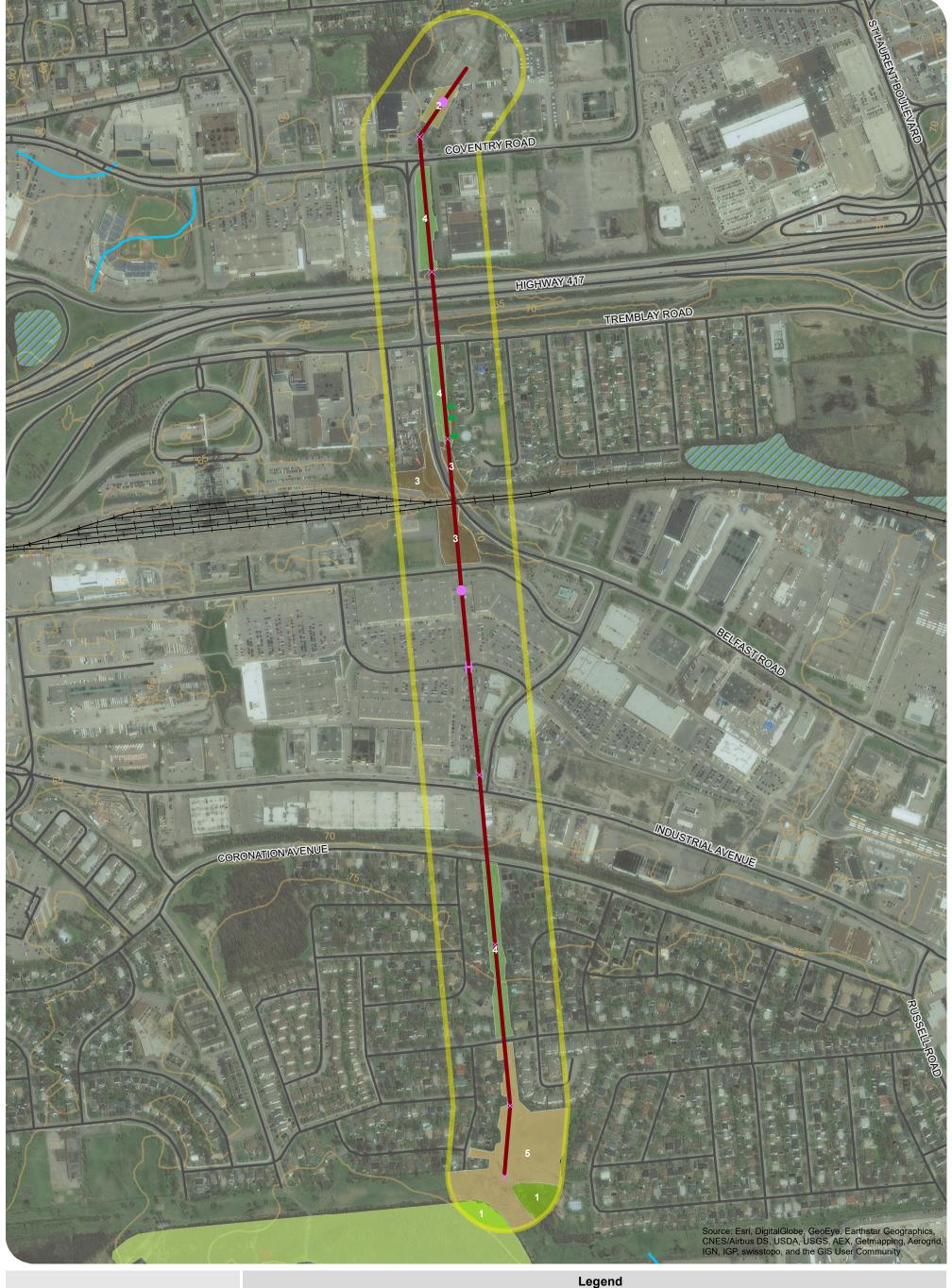
information and provided that no fee is charged (other than to cover handling charges). The RVCA cannot guarantee the accuracy of the mapping for all possible uses. End-users of the information contained herein must

therefore determine if the information is of suitable accuracy for their purposes

Parcel data is owned by Teranet Enterprises Inc and its suppliers. All rights reserved. May not be reproduced without permission.

APPENDIX B-3:

Natural Heritage Features Map



HYDRO ONE Overbrook to Riverview Transmission Line Upgrade

FIGURE NATURAL HERITAGE FEATURES



Watercourse

Circuit A5RK

CONSULTING

Ecological Land Classification

Tree Fresh-Moist Green Ash - Hardwood Lowland Deciduous Forest (FODM7-2) **Existing Structure** 2 Pole

2. Dry-Fresh Forb Meadow (MEFM1)

3. Buckthorn Deciduous Shrub Thicket (THDM2-6)

4. Graminoid Meadow (MEG) 5. Parkland (CGL_2)



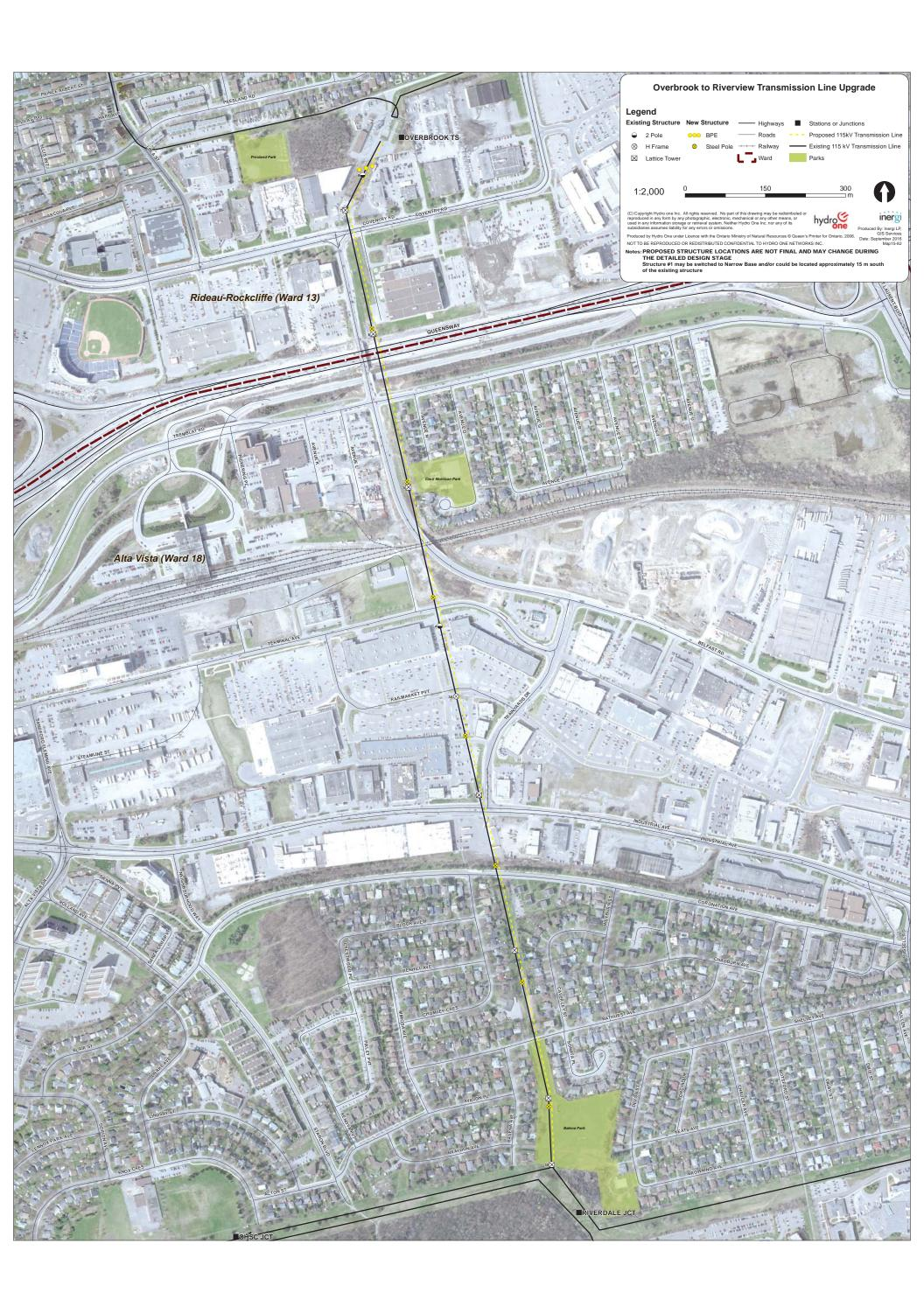
H Frame


Lattice Tower

MAP CREATED BY: LK MAP CHECKED BY: AZ MAP PROJECTION: NAD 1983 UTM Zone 18N

APPENDIX B-4:

Proposed Transmission Structures Location Map





APPENDIX B-5:

Proposed Construction Work Area Maps



