APPENDIX A-5:

Public Information Centre

PIC #1b

Documents

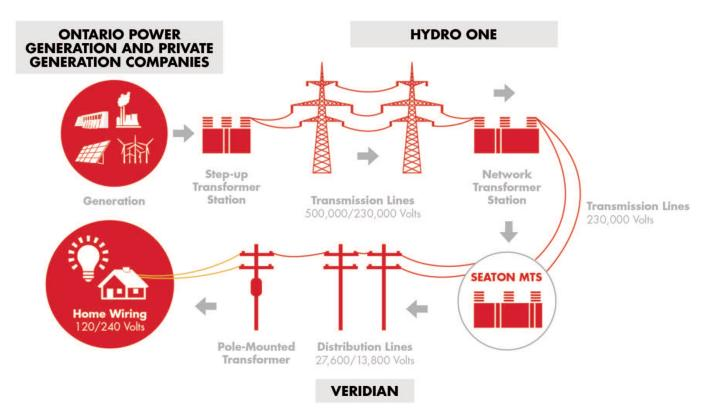


Welcome to our Public Information Centre





Delivering Power to Your Community



Hydro One Networks Inc.'s (Hydro One) transmission system carries high-voltage electricity across the province to local distribution companies, like Veridian Connections (Veridian), to be safely delivered to homes and businesses in the area.





Project Description

In order to ensure a safe and reliable supply of electricity to North Pickering, Veridian and Hydro One are proposing to:

- Construct a new municipal transformer station (Seaton MTS), to be owned and operated by Veridian
- Connect Seaton MTS to Hydro One's existing high-voltage transmission system





Project Need

- Existing and planned development in North Pickering is expected to contribute to an increase in electricity demand over the next 10 to 12 years
- A forecasted 180 MW* of additional power will be required for the Seaton Development Area
- The Central Pickering Development Plan which establishes land use, transportation, and design policies for Central Pickering considers a population of up to 70,000 people and 35,000 jobs in Seaton
- The need for a new transformer station in the area has also been confirmed in the Master Environmental Servicing Plan (MESP)
- Through an assessment of existing electrical capacity, Veridian identified that a new transformer station would best serve this anticipated growth in demand
- * 1 MW is the equivalent of approximately 250 average residential users





Purpose of the PIC

Meet Hydro One and Veridian's project team and learn more about:

- The proposed project in your community
- How the scope of the project has been revised
- Review the three alternate transformer station sites and the associated transmission line connection identified for each
- The study area for the project
- The planning and approvals process
- Next steps and opportunities for your participation

We're here to listen to your comments or concerns, obtain your feedback and answer your questions.





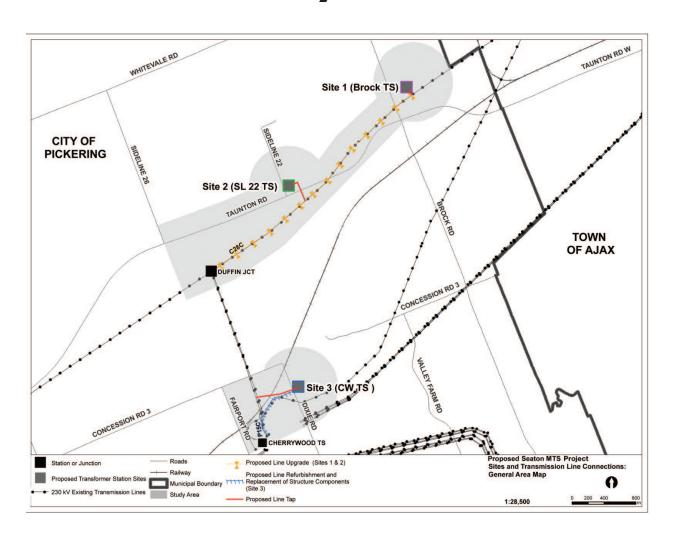
Project Background

- In June 2015 Veridian initiated a Class Environmental Assessment (EA) to evaluate three alternative transformer station sites
- To ensure Veridian's new facility has an adequate supply of power, it must be connected to Hydro One's transmission grid
- Together as co-proponents, Hydro One and Veridian are updating the Class EA Study to include the construction of the new station and its connection to Hydro One's system
- The revised study will evaluate and determine a preferred location for the proposed transformer station and the associated transmission connection





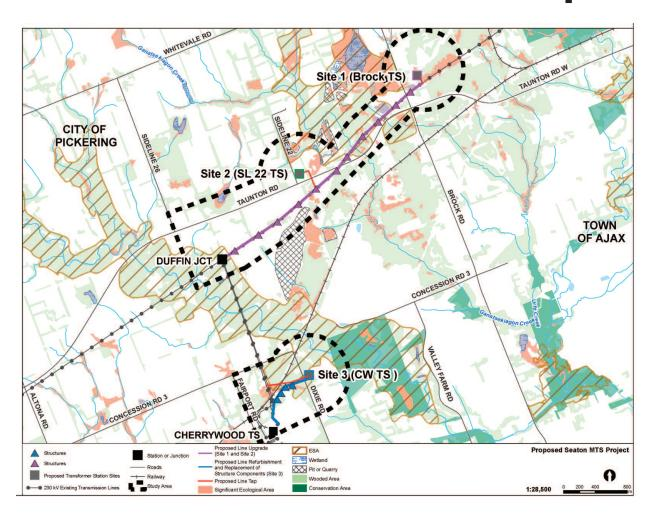
Study Area







Environmental Features Map







Features of Seaton MTS

- The proposed Seaton MTS will be a 230 kV/28 kV transformer station, transforming electricity from a 230 kV voltage to a 28 kV voltage which can safely be delivered to homes and businesses.
- The size of this station type is approximately 200m x 200m

Seaton MTS will consist of equipment including:

- Two 230 kV/28 kV transformers
- Access roads
- Appropriate fencing
- One enclosed building to house protection and control equipment enabling communication between surrounding infrastructure
- Switchyard to carry electricity throughout station





Municipal Transformer Station Examples













Connection to Hydro One's System

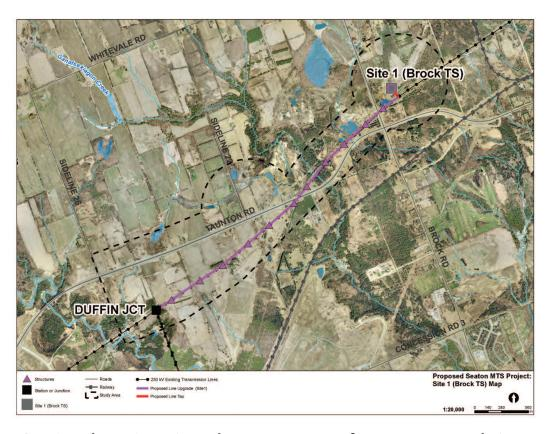
The proposed Seaton MTS will be connected to Hydro One's existing 230 kV line in the area

- Depending on the station site selected, the connection will involve either:
- Replacing a section of Hydro One's existing single circuit (3 wires) 230 kV line with a double circuit (6 wires) 230 kV line
 - This would involve the installation of taller tower structures
- 2. Upgrading components such as the insulators and conductor (wire) on a section of Hydro One's existing 230 kV transmission line
- 3. A connection point (tap line) consisting of wood pole or steel structures will also be constructed to connect Seaton MTS to the 230 kV line





Proposed Site 1 & Associated Connection

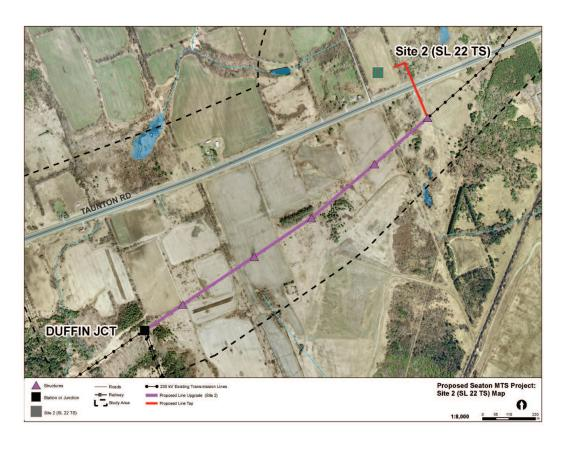


- Station location: Northeast corner of Taunton Road West and Brock Road
- Hydro One's connection to this site will involve replacing more than 2 km of existing 230 kV transmission line
- Approval from the Ontario Energy Board under Section 92, would be required





Proposed Site 2 & Associated Connection

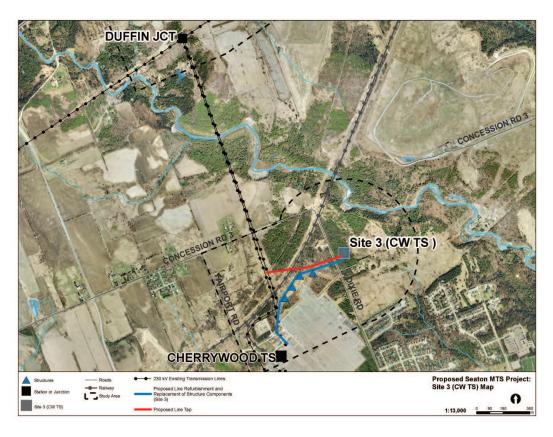


- Station Location: Northeast corner of Taunton Road (Concession 4 and Sideline 22)
- Hydro One's connection to this site will involve replacing less than 2 km of existing 230 kV line





Proposed Site 3 & Associated Connection



- Station Location: Southeast corner of Concession 6 and Dixie Road
- Hydro One's connection to this site would involve upgrading various electrical components on the existing 230 kV line





Typical Construction Activities

Seaton MTS:

- Installation of access road to facilitate construction vehicle use
- Site area grading
- Installation of transformers and associated equipment
- Selective removal of vegetation for access roads, work area and site development
- Installation of necessary site drainage
- Connection of Seaton MTS to Veridian's local distribution system





Typical Construction Activities

Connection to Hydro One's system:

- Construction of a temporary bypass line to allow electricity flow while structures are replaced
- Selective removal of vegetation or constraints from ROW that could impede construction



- Removal of old conductor (wire) between tower structures and tower structures
- Erection of new towers and stringing of conductor
- Construction of tap line to connect Seaton MTS to the transmission system





Project Approvals

- This project is subject to the provincial Environmental Assessment Act, and is being planned in accordance with the process outlined in the Class Environmental Assessment (Class EA) for Minor Transmission Facilities (1992)
- The Class EA process is an effective way of ensuring that minor transmission projects that have a predictable range of effects are planned and carried out in a environmentally acceptable manner
- The EA process provides First Nations and Métis communities, public and stakeholder consultation opportunities
- Upon completion of the Class EA, an Environmental Study Report (ESR) will be available for a public review and comment period





Class Environmental Assessment

- If no concerns are expressed during the public review and comment period, a final ESR will be filed with the Ontario Ministry of the Environment and Climate Change (MOECC)
- If concerns are expressed during the review and comment period, Hydro One will attempt to provide resolution to complete the Class EA process
- If Hydro One cannot satisfy all of the concerns raised during the review period, a written request (Part II Order) asking for a higher level of assessment (Individual Environmental Assessment) can be submitted to the MOECC
- •The proposed station sites and associated line taps in the study area are located on the Ministry of Infrastructure (MOI) owned lands. The MOI land holdings that may be impacted by this undertaking will be also evaluated through the Class EA process to satisfy the requirements of the MOI Class EA for Public Works





Additional Approvals

 Depending on the station site selected, approval from the Ontario Energy Board under Section 92 of the Ontario Energy Board Act, 1998 may also be required.





PUBLIC AND STAKEHOLDER CONSULTATION

Next Steps

TIMELINE

Briefing for Municipal and Regional officials

Fall 2016

Revised Class Environmental Assessment initiated Fall 2016

Public Information Centre #1
Introduction to updated project

Fall 2016

Public Information Centre #2
Selection of preferred station location and associated transmission line connection

Winter 2017

Draft Environmental Study Report available for a 30-day review period

Spring 2017

Final Environmental Study Report filed with the Ministry of the Environment and Climate Change

Spring 2017

Anticipated start of Construction (Contingent on the outcome of the Class EA process)

Fall 2017







Your input is important to us!

Thank you for joining us at this Public Information Centre.

Please join our project mailing list and complete a comment form before you go.

To share concerns or request information call or email us at:

Andrew Roberts

WSP Canada Inc., Project Consultant Telephone: 1-905-882-4111 ext. 6152 Email: Andrew.Roberts@wspgroup.com

www.HydroOne.com/Projects/SeatonTS/ Pages/Default.aspx

www.Veridian.On.ca/ea-Study-Seaton/







MEMO

TO: PROJECT FILE

FROM: ANDREW ROBERTS

SUBJECT: SEATON MTS CLASS EA PIC SUMMARY

DATE: NOVEMBER 2, 2016

Sign-Ins & Attendance The sign in sheet lists six (6) names that attended the PIC. A total of seven (7) people attended the PIC: One attendee represented one of the residential developers working in the area One attendee was from the City of Pickering. The remaining 5 attendees had received mail-outs and/or saw the Notice of PIC in the local newspaper.

Comment Sheets

One (1) comment sheet was received by the Project Team at the PIC.

Comment Summary

- Developer
 - o Expressed concerns over Site #2 including views and the timing of construction.
- Other Comments
 - The station should be located closest to where the expected electrical load will develop;
 - o The station should be located where there are not any existing homes;
 - The community around the existing Hydro One Cherrywood TS should not be burdened with an additional station (i.e. Site #3);
 - Concerns were expressed with the closed landfill and associated leachate in the area with respect to Site #3;
 - Suggestions were heard that the PIC should be moved to a location further south within the Study Area and not at the Veridian office.
 - Questions were asked about noise and noise studies as part of the EA. The Project Team informed the commenter that a noise study was part of the EA
 - Questions were asked about the notification of First Nations who may have an interest in the project.
 - Concerns expressed about the potential impacts to wells associated with the construction and operation of the Project.
 - Attendee noted that there is a significant landform (gorge) between Site #1 and #2.



Example of PIC Comment Form



COMMENT FORM

Thank you for attending Hydro One and Veridian's Public Information Centre. Please take a moment to provide us with your questions and comments regarding any of the material presented today or in regards to any other issues that you feel are relevant to this project. Your input is important to us and will be considered as part of the Class Environmental Assessment process.

OMMENTS:
Please provide your contact information so that we can follow-up with you on your comments or questions, and add you to our project contact list for future communications. Name:
Mailing Address & Postal Code:
Tel: Email:
Please leave your comment form in the comment box at this meeting or

Please leave your comment form in the comment box at this meeting or send it to:

Andrew Roberts, WSP Canada Inc.

Project Consultant

Tel: (905) 475-8727 ext. 18617

Fax: (905) 475-5994

Email: Andrew.Roberts@wspgroup.com

Thank you for your participation!

Note: Comments and information regarding this project are being collected in accordance with the *Municipal Freedom* of *Information & Protection of Privacy Act* for the purpose of meeting environmental assessment /. With the exception of personal information, all comments will become a part of the public record.

March 2, 2017 Page 2 of 2